## Govt. of Jammu & Kashmir Planning & Development Department

# BLOCK STATISTICAL HANDBOOK

2012-13

Issued By:-Pistrict Statistics & Evaluation Office Doda.

### **FOREWORD**

Reliable and accurate data is essential for proper planning, implementation, monitoring and evaluation of developmental programmes and socio-economic policies. The **District Statistics and Evaluation Office**is entrusted with the responsibility of collection, compilation, analysis and dissemination of data on diverse facets of the economy at the district level.

. The "Block Statistical Handbook" is an annual publication of the District Statistical Agency for addressing the data requirements for vast spectrum of users and bringing about transparency and accountability in the functioning of the government. I hope the information contained in the publication will enhance the knowledge of users in ascertaining the present socio economic scenario of the various blocks of the district.

I place on record my appreciation for the sincere efforts put in by the **Deputy Director**, **Evaluation and Statistics** and the team of officials associated in bringing out this publication.

Suggestions for improvement of future issues of this publication are most welcome.

Sd/-Mubarak Singh (KAS) District Development Commissioner, Doda.

### **PREFACE**

As a nodal agency at District level for collection, compilation, analysis and dissemination of official statistics, the **District Statistics and Evaluation office Doda** (**J & K**) endeavours to publish credible and timely data to facilitate planning for sustainable and equitable development of the District in general and blocks in particular.

The publication "<u>Block Statistical Handbook"</u> for the year 2012-13 is an annual publication of the office of District Statistical and Evaluation Officer. The issue has been prepared with a view to provide important indicators/data to the users about the various blocks of the district.

The District Statistical & Evaluation Office, Doda is grateful to the various central and state departments/Agencies/corporations for making data available for this publication. I also trust that they will continue their support in future and provide data on all newly emerging issues.

I place on record my deep appreciation of all the **officials and staff of District Statistics and Evaluation Office Doda** who have put in sustained efforts in completing this publication.

Suggestions for improvement will be most welcome.

Sd/(Dr. Yasir L. A. Balwan)
District Statistical & Evaluation Officer
Doda

CONTENT	<u>S</u>		
Table No.	Description of Table	Period covered	Page No.
I) POPULATION	ON		
1.1	Total Population of District	2011	2
1.2	Blockwise population	2011	3
1.3		2011	4
II) AGRICULT	TURE		
2.1	Total area sown under different crops by blocks & tehsils	2012-13	6
2.2	Area not available for Cultivation (Block & Tehsil)	2012-13	6
2.3	Fertlizer off-take	2012-13	7

2.4	Area under food crops	2012-13	8
2.5	Production of food grain	2012-13	8
III) Rajiv Gan	dhi Grameen Vidyutikaran yojana.		
3.1	Progress of Village & habitation under RGGVY	2012-13	12
3.2	Progress of HT/LT & DTS under RGGVY		13
III) FISHERIE	S The state of the		
4.1	Licence holders & Quantity of fish caught in Doda District	2012-13	15
iv) HORTICU	LTURE		
5.1	Area under major horticulture crops	2012-13	17
5.2	Production of food crops (MT)	2012-13	18
5.3	Kindwise grafting Report of Departmental nurseries	2012-13	19

5.4	Kindwise Production/distribution statement of Fruits plants.	2012-13	19
5.5	Information regarding departmental nurseries.	2012-13	20
v) SERICULT	URE		
6.1	Plantation & number of crops	2012-13	22
6.2	Production distribution & sale of cocoons	2012-13	22
vi) IRRIGATIO	DN .		
7.1	Cropped area irrigated in Doda District	2012-13	24
vii) PUBLIC F	IEALTH ENGENEERING		
8.1	Water tank installation by purpose in Doda District	2012-13	26
8.2	Number of drinking water schemes in Doda District	2012-13	26
8.3	Village covered Under portable water supply	2012-13	26
viii) LIVESTO	CK & VETERINARY		

9.1	Number of veterinary personals	2012-13	28
	(sheep husbandary)		
9.2	Breeding programe/Artificial insemination (sheep husbandary)	2012-13	28
9.3	Sheep farm/center with sheep/goat population	2012-13	29
9.4	Preventive measures taken, patients treated and animals dosed/vaccinated.(sheep husbandary)	2012-13	29
9.5	Animals slaughtered.(sheep husbandary)	2012-13	30
9.6	Number of veterinary personals.	2012-13	30
	(animal husbandary)		
9.7	Breeding programe/Artificial insemination (animal husbandary)	2012-13	31
9.8	Live Stoke	2012-13	31
9.9	Preventive measures taken, (animal husbandary)	2012-13	32

lx) FOREST			
10.1	Block wise forest area.	2012-13	34
10.2	Species-wise forest area by composition.	2012-13	34
10.3	Out turn of forest products	2012-13	35
10.4	Are exploited out turn and value of timber.	2012-13	35
10.5	Revenue realized from forests.	2012-13	36
10.6	Export of timber.	2012-13	36
10.7	Out turn of important minor forest produce.	2012-13	37
X) TOURISM			
11.1	Huts,PG houses, tourist bunglows etc.	2012-13	39
11.2	Hotels & rest house.	2012-13	39
11.3	General/pilgrim tourists.	2012-13	40
XI) Rural Dev	elopment Schemes		

12.1	Villages and their Panchayats.	2012-13	43
12.2	Halqa- wise number of work under MGNREGA unified.	2012-13	44
12.3	Number of houses constructed under IAY/RHS/Panchayat halqa.	2012-13	44
12.4	Total sanitation campaign.	2012-13	45
12.5	Employment Generated under NREGA MPR	2012-13	46-47
12.6	Financial performance.	2012-13	48-49
XII)CONSUM	ER PUBLIC DISTRIBUTION SYSTEM		
13.1	Ration card holder under APL, BPL& AAY.	2012-13	52
XIII)HANDLO	OM		
14.1	Number of handloom crop societies.	2012-13	54
14.2	Trainees & centers.	2012-13	54
14.3	Block wise number of units & employment.	2012-13	55
XIV) CO-OPE	RATIVE		

15.1	Co-operative society.	2012-13	57
XV) ELECTRI	CITY		
16.1	Year wise/ category wise number of electric installed.	2012-13	59
XVI) ROAD &	BUILDING		
17.1	Rates of building material in jammu division(public sector)	2012-13	62
17.2	Wage Rate of public sector building construction workers in doda district.	2012-13	62
17.3	Category wiser road length by R&B department excluding national highways in district doda.	2012-13	63
17.4	Villages' connected / unconnected through roads.	2012-13	63
17.5	Road length maintained by district PWD (excluding national highway)	2012-13	64

XVII)BANKIN	G INSURANCE & SAVING		
18.1	Number of bank branches, deposits & advances.	2012-13	67
18.2	Bankwise position of implementation of Govt. sponsored schemes	2012-13	68
XVIII)INDUST	RIES & LOBOURS		
19.1	Statement showing number of SSI units registered with DIC Doda.	2012-13	71
19.2	PMEGP cases sponsored, sanctioned and disbursement.	2012-13	71
19.3	Bank-Wise cases sponsored, sanctioned, amount of margin money sanctioned and employment generated.	2012-13	72
19.4	Registered khadi and village units(under PMEGP)(services & textiles)	2012-13	73
19.5	Registered khadi and village units(under PMEGP)(Agro-based & REBT industries)	2012-13	74
19.6	Registered khadi and village units(under PMEGP)	2012-13	75

19.7	Block wise training centers & trainees trained.	2012-13	76
19.8	Craft wise consumption of raw – material in handicrafts traning centers.	2012-13	76
XIX) EMPLOY	MENT & COUNCILLING CENTER		
20.1	Registrations and pacements made by the employment exchange.	2012-13	79
20.2	Qualification-wise number of persons on live register as on last day of the year.	2012-13	79
20.3	Employment in state government offices in the district.	2012-13	80
XX) TRADE&	COMMERCE		
21.1	Number of shops and commercial establishments and employment.	2012-13	82

21.2	Ownership of shops and employment therein Doda District.	2012-13	83
21.3	Ward wise population.	2012-13	84
21.4	Activity wise revenue generated.	2012-13	85-87
21.5	Activity wise expenditure.	2012-13	88-90
XXI) EDUCAT	TION		
22.1	Institutions, teachers & students in primary schools.	2012-13	92
22.2	Institutions, teachers & students in middle schools.	2012-13	93
22.3	Institutions, teachers & students in high schools.	2012-13	94
22.4	Institutions, teachers & students in high secondary schools.	2012-13	95

22.5	Stage wise enrollment in general up to higher secondary level.	2012-13	96
22.6	Examination result.(8 <sup>th</sup> class)	2012-13	97
22.7	Examination result.(10 <sup>th</sup> class)	2012-13	98
22.8	Examination result.(12 <sup>th</sup> class)	2012-13	99
22.9	Qualification wise number of teachers in all schools	2012-13	100
22.10.	Qualification wise number of RET's in all schools.	2012-13	101
22.11	Teachers & students on roll in Bhaderwah campus jammu university.	2012-13	102
22.12	Teachers & students on roll in colleges.	2012-13	103
22.13	Students on roll in colleges according to faculities.	2012-13	104
22.14	Literacy rate by sex and area	2012-13	105
XXII) INDUST	RIAL TRANING INSTITUDE		

23.1	Training institude and trainees trained.	2012-13	107	
XXIII) HEALT	H & FAMILY WELFARE			
24.1	Medical institutions in District Doda.	2012-13	109	
24.2	Clinics, Hospitals etc.	2012-13	109	
24.3	Sectioned strength of medical personnel.(1)	2012-13	110	
24.4	Sectioned strength of medical personnel.(2)	2012-13	110	
24.5	Premises existed.	2012-13	111	
24.6	License issued/suspended.	2012-13	111	
24.7	Prosecution launched & cases decided by court.	2012-13	111	
24.8	Inspection conducted.	2012-13	111	
24.9	Sample/lifted tested.	2012-13	111	
XXIV) SOCIAL WELFARE				
25.1	Social welfare centers and trainees trained.	2012-13	113	

25.2	Prematric scholarship to the departments.	2012-13	113
25.3	Post-matric statement to the students.	2012-13	114
25.4	Statement showing number of ICDS projects/ anganwari centers/ nutrition issued to number of children.	2012-13	114
25.5	Statement showing the project wise details of beneficiary of district Doda.	2012-13	115
XXV) JUDICIA	AL STATISTICS		
26.1	Road accidents & persons killed/ injured in District Doda.	2012-13	118
26.2	Cognizable crime cases reported in District Doda.	2012-13	118
26.3	Number of police stations and police posts.	2012-13	119
26.4	Different courts.	2012-13	119
26.5	Fires attendance and property damaged/ salvaged.	2012-13	120

XXVI) MOTOI	R VEHICLE DEPARTMENT		
27.1	Vehicles registered.	2012-13	122
XXVIII) PLAN	NING		
28.1	Sector-wise expenditure under District plan.	2012-13	124-126
28.2	Export of different types of Fruits & Vegetables from Societies in District Doda	2012-13	127
XXIX) CLIMA	TE		
29.1	Monthly rainfall.	2012-13	129
29.2	Mean max. and mean min. temperature (degree Celsius).	2012-13	130
XXX) SCIENC	E & TECHNOLOGY		
30.1	Different schemes.	2012-13	132

Table 1.	State Forest Coorporation	2012-13	133
Table 2.1	Youth & Service	2012-13	135-136

### **POPULATION**



Doda district is the 13<sup>th</sup> largest district by population of the state of Jammu & Kashmir. After trifurcation of erstwhile District Doda, the District comprises of 402 revenue villages. As per census 2011, Doda has population of 409,936 of which male and female are 213,641 and 196,295 respectively. The population is mostly rural and only 7.97% of it resides in the towns. The population of Doda District constituted 3.27 % of total population of J&K state. Working force accounts for 37.06% of population. The main occupations of the working force are cultivators, agricultural labourers, livestock rearing, building construction, trade and commerce.

This chapter contains set of 4 tables presenting population statistics of the District Doda.

### **POPULATION**

### **TABLE NO: 1.1a**

### **TOTAL POPULATION OF THE DISTRICT**

GN	Census	Tot	al popula	tion	No	o. of litera	tes	Literacy	Sex	No. of
S.No.	RURAL/ Urban	Male			•	Ratio	Households			
1	Rural	195430	181817	377247	123819	70731	194550	62.7	930	72917
2	Urban	18211	14478	32689	14801	9732	24533	85.6	795	6719
	Total	213641	196295	409936	138620	80463	219083	64.7	919	79636

Source: - Census 2011.

### **TABLE NO: 1.1b**

### **SC/ST POPULATION OF THE DISTRICT**

	Census	SC	<b>populati</b>	on	ST population			
S.No.	RURAL/ Urban	Male	Female	Total	Male	Female	Total	
1	Rural	26659	25680	52339	20016	18585	38601	
2	Urban	550	519	1069	361	254	615	
	Total	27209	26199	53408	20377	18839	39216	

Source: - Census 2011.

### **POPULATION**

### **TABLE NO: 1.2**

### **BLOCK WISE POPULATION**

S.No.	Name of the	No. of		Total pop	ulation	No. Of		No. of lite	rates	Sex
	Block	Villages	Male	Female	Total	Household	Male	Female	Total	Ratio
1	ASSAR	20	16048	15011	31059	6479	9443	5192	14635	935
2	MARMAT	18	14632	13869	28501	6316	9095	5427	14522	948
3	BHAGWAH	11	23212	21832	45044	8459	13673	7344	21017	941
4	DODA	59	25272	22868	48140	9442	16217	9399	25616	905
5	GUNDNA	19	15247	14523	29770	6296	8987	4991	13978	953
6	BHADERWAH	118	33346	30946	64292	11872	24432	15833	40265	928
7	THATHRI	91	30919	27633	58552	10837	20270	11053	31323	894
8	GANDOH	66	36754	35135	71889	13216	21702	11492	33194	956
	Total Rural	402	195430	181817	377247	72917	123819	70731	194550	930
1	MC Doda	13	12506	9099	21605	4597	10154	5912	16066	728
2	MC Bhaderwah	13	5705	5379	11084	2122	4647	3820	8467	943
	Total Urban	26	18211	14478	32689	6719	14801	9732	24533	795
	G. Total		213641	196295	409936	79636	138620	80463	219083	919

Source: - Census 2011

TABLE NO: 1.3
BlockwiseScheduled Caste/Tribe population

Name of	No. of		Rural SC			Rural ST	
village	villages/ wards	Male	Female	Total	Male	Female	Total
Assar	20	3248	3133	6381	1935	1900	3835
Bhagwah	11	1117	1102	2219	1344	1173	2517
Ghat /Doda	59	2831	2676	5507	613	517	1130
Bhaderwah	118	7204	6982	14186	2239	2175	4414
Thathri	91	4731	4481	9212	3387	3208	6595
Gandoh	66	3673	3536	7209	9104	8334	17438
Gundana	19	759	813	1572	1141	1027	2168
Marmat	18	3096	2957	6053	253	251	504
Total Rural	402	26659	25680	52339	20016	18585	38601
			Urban SC			Urban ST	
		Male	Female	Total	Male	Female	Total
MC Doda	13	370	331	701	234	127	361
MCBhaderwah	13	180	188	368	127	127	254
Total Urban	26	550	519	1069	361	254	615
G.Total		27209	26199	53408	20377	18839	39216

Source: - Census 2011

### **AGRICULTURE**



Agriculture is the main source of livelihood in this District as in the rest of the state. Due to variation in climate there is variation in crop production too. The places with temperate climate (Bhaderwah and Gandoh) is characterized by relatively mild but dry summer with little monsoon and fairly cold-wet winter due to the "Western Disturbances". It is mostly a monocropped zone with low production & productivity. However, other agriculture enterprises like apiculture & animal/sheep husbandry are very common and rather supplement the modest agriculture income obtained through arable farming. The area is also suitable for seed production of temperate vegetable crops. This area is also well known for Rice production. The places with Subtropical climate (Doda and Thathri), which are drought prone, having mild summer, fair monsoon during summer and relatively wet winter. Soil is spodosolic, undulating and prone to erosion. Due to fair degree of monsoon and relatively wet & cool winter this area has a fairly good level of productivity of Maize and Vegetable crop.

This chapter consists of tables containing data on area sown under different crops, area under food crops, area not available for cultivation, Number of area and holding, off take of fertilizer, pesticides and other inputs etc. Detailed information appears in the tables that follow.

### **AGRICULTURE TABLE NO: 2.1**

### Total Area Sown under different crops by Blocks (in Ha) for the Year 2012-13

S.No.	Name of the Block			Non f	ood crops	3		
		Dyes and Tanning materials	Drugs narcotics & plantation crops	Fodder crops	Other non- food crops	Total Non- food crops	Total area sown more than once	Net area sown
1	Assar	0	0	102	0	102	51.00	153
2	Marmat	0	0	413	0	413	206.50	619.50
3	Ghat	0	0	440	0	440	220.00	660
4	Bhagwah	0	0	407	0	407	203.50	610.5
5	Gundna	0	0	300	0	300	150.00	450
6	Bhaderwah	0	0	868	0	868	434.00	1302
7	Gandoh	0	0	201	0	201	100.50	301.50
8	Thathri	0	0	343	0	343	171.50	514.5
	Total	0	0	3074	0	3074	1537.00	4611

Source: - Chief Agriculture Officer Doda.

TABLE NO: 2.2

Area Not Available For Cultivation in Hectares for the Year 2012-13

S.No.	1	2	3	4	5	6	7	8	
Name of the Block	Assar	Marmat	Ghat	Bhagwah	Gundna	Bhaderwah	Gandoh	Thathri	Total
Net Area Sown in Kharif season	2081	3052	3746	3330	2498	5828	7215	4203	32053

Source: - Chief Agriculture Officer Doda.

Table No: 2.3
Fertilizer off- take (Qtls.) for Year 2012-13

S.No.	Name of	Urea	DAP	MOP	NPK
	Block				
1	Assar	1097	162	15	0
	/Marmat				
2	Bhagwah	1608	237	23	0
3	Bhaderwah	1975	291	28	0
4	Ghat/Gundna	1756	258	24	0
5	Gundna	3072	452	43	0
6	Gandoh	1317	194	20	0
7	Marmat	3804	560	54	0
8	Thathri	2268	334	32	0
	Total	16897	2488	239	0

**Source: - Chief Agriculture Officer Doda** 

Table No: 2.4

Total area sown under different crops

AREA UNDER FOOD CROPS (in hectares) for the Year 2012-13

S.No.	Name of				Kharif 2	2012						Rabi 201	2-13			Total area
	the Block	Rice	Maize	Pulses	Oil seeds	Vegetable	Fodder	Total	Wheat	Barley	Pulses	Oil seeds	Vegetable	Fodder	Total	covered during kharif 2012 & Rabi 2012- 13
1	Assar	30	3370	110	5	700	80	4295	450	150	110	340	800	234	2084	6379
2	Bhagwah	100	3600	160	20	50	120	4050	550	3000	160	323	100	300	4433	8483
3	Bhaderwah	171	3900	116	20	100	150	4457	789	900	130	400	250	350	2819	7276
4	Ghat	250	3500	150	15	50	80	4045	680	750	150	350	50	230	2210	6255
5	Gundna	50	3300	100	10	100	100	3660	650	300	108	400	280	250	1988	5648
6	Gandoh	400	3700	150	25	100	120	4495	350	600	150	400	250	340	2090	6585
7	Marmat	80	2891	200	20	100	100	3391	660 🙏	808	200	292	91	300	2351	5742
8	Thathri	30	3400	100	14	35	80	3659	684	300	110	400	20	240	1754	5413
	Total	1111	27661	1086	129	1235	830	32052	4813	6808	1118	2905	1841	2244	19729	51781

Source: - Chief Agriculture Officer Doda

Table No: 2.5
Production of Food- Grains, Quantity produced (Qtls) for the Year 2012-13

S.No.	Name of Block	Rice	maize	Wheat	Other cereals& millets	Pulses	Total Food grains
1	Assar	540	59000	7900	0	700	68140
2	Bhagwah	1800	63500	9600	0	1410	76310
3	Bhaderwah	7200	64700	6100	0	2200	80200
4	Ghat	3078	66500	13800	0	2730	86108
5	Gundna	4500	61700	11900	0	1020	79120
6	Gandoh	540	61500	11900	0	1090	75030
7	Marmat	900	57700	11300	0	2020	71920
8	Thathri	1440	49400	11500	0	1220	63560
	Total	19998	484000	84000	0	12390	600388

**Source: - Chief Agriculture Officer Doda** 

### RAJIV GANDHI GRAMEEN VIDYUTIKARAN YOJANA



Ministry of Power launched Rajiv Gandhi Grameen Vidyutikaran Yojana (RGGVY) as one of its flagship programme in March 2005 with the objective of electrifying over one lakh un-electrified villages and to provide free electricity connections to 2.34 Crore rural BPL households. This programme has been brought under the ambit of Bharat Nirman. Under RGGVY, electricity distribution infrastructure is envisaged to establish Rural Electricity Distribution Backbone (REDB) with at least one 33/11KV sub-station in a block, Village Electrification Infrastructure (VEI) with at least a Distribution Transformer in a village or hamlet, and standalone grids with generation where grid supply is not feasible.

#### Infrastructure under RGGVY:

- Rural Electricity Distribution Backbone (REDB) with 33/11 KV (or 66/11 KV) sub-station of adequate capacity in blocks where these do not exist.
- Village Electrification Infrastructure (VEI) with provision of distribution transformer of appropriate capacity in villages/habitations.

 Decentralized Distributed Generation (DDG) Systems based on conventional & non conventional energy sources where grid supply is not feasible or cost-effective.

### Implementation Methodology and conditions under RGGVY:

- Preparation of District based detailed project reports for execution on turnkey basis.
- Involvement of central public sector undertakings of power ministry in implementation of some projects.
- Certification of electrified village by the concerned Gram Panchayat.
- Deployment of franchisee for the management of rural distribution for better consumer service and reduction in losses.
- Undertaking by States for supply of electricity with minimum daily supply of 6-8 hours of electricity in the RGGVY network.
- Making provision of requisite revenue subsidy by the state.
- Determination of Bulk Supply Tariff (BST) for franchisee in a manner that ensures commercial viability.
- Three tier quality monitoring Mechanism for XI Plan Schemes made mandatory.
- · Web based monitoring of progress.
- Release of funds linked to achievement of pre-determined milestones.
- Electronic transfer of funds right up to the contractor level.
- Notification of Rural Electrification Plans by the state governments.

### **Financial Progress of Doda District:-**

Under RGGVY, total amount sanctioned for District Doda is 3107.53 lacs. Out of which amount released for Doda district is 2769.683 lacs. Total expenditure of District Doda is 2091.062 lacs (75%).

This chapter consists of two tables providing information about progress of villages, habitations, HT/LT line and DTS under RGGVY in District Doda.

### RAJIV GANDHI GRAMEEN VIDYUTIKARAN YOJANA TABLE NO: 3.1

#### PROGRESS OF VILLAGES AND HABITATIONS UNDER RGGVY IN DODA DISTRICT

		<u>i ko</u>	CIVEOU	OI VILL	TOLO AND HAL		NDER RGGVT IN	DODA DIOTRIOT					
S.No.	Name of		Target										
	the Block	Village to be Electrified			Habitation of L	JE & EV village	es to be electrified	BPL service connection proposed	New S/Stns 3.15 MVA				
		UE	EV	Total	Habs. Of UE	Habs of EV	Total	connection proposed	3. 13 WVA				
1	Assar	1	4	5	1	5	6	200					
2	Marmat	3	6	9	4	12	16	481	1				
3	Bhaderwah	0	15	15	0	16	16	445					
4	Doda	0	9	9	0	12	12	574					
5	Bhagwah	1	7	8	8	15	23	621	1				
6	Gundna	0	8	8	0	18	18	549					
7	Thathri	1	22	23	1	27	28	775					
8	Gandoh	1	26	27	2	50	52	1469					
Total		7	97	104	16	155	171	5114	2				

S.No	Name of the				Acl	nievement						
	Block	Village Completed				f UE & EV villa	ages	BPL	New		Habitation	Habitation
					CO	Ompleted		service	S/Stns		offered to PDD	taking over
		UE	EV	Total	Habs. Of UE	Habs of EV	Total	connection	3.15	Habitation	for Safrty INsp./	And charged
								reliesed	MVA	U/P	taking over	by PDD
1	Assar	1	4	5	1	5	6	91		0	2	1
2	Marmat	3	6	9	4	12	16	376	U/P	0	13	10
3	Bhaderwah	0	14	14	0	15	15	185		1	10	10
4	Doda	0	9	9	0	12	12	184		0	9	7
5	Bhagwah	0	7	7	4	14	18	276		3	9	8
6	Gundna	0	7	7	0	17	17	309	U/P	1	8	6
7	Thathri	0	20	20	0	25	25	330		3	14	8
8	Gandoh/Bhelassa	1	24	25	2	47	49	726		3	27	9
	Total	5	91	96	11	147	158	2477	0	11	92	59

Source: - Executive Engineer, EPD, RGGVY, PDC, Doda

**TABLE NO: 3.2** PROGRESS OF HT/LT AND DTS UNDER RGGVY IN DODA DISTRICT

S.No	Name of the Block		Target									
		Total poles to be Erctd.	HT line (in Kms)	DT 25 KVA	LT (in line	e Km)	BPL service connection Proposed	33kv line (in Km)				
				10070	3- Ph	1- Ph	Поросси					
1	Assar	343	5.100	6	0.675	10.200	200	0				
2	Marmat	913	13.760	16	1.485	28.700	481	24.00				
3	Bhaderwah	711	10.500	16	2.025	20.100	445	0				
4	Doda	707	9.490	12	1.305	21.900	574	0				
5	Bhagwah	1789	41.300	23	2.025	48.100	621	0				
6	Gundna	965	16.900	18	2.520	26.900	549	14.00				
7	Thathri	1222	24.435	28	2.880	32.090	775	0				
8	Gandoh	2875	45.500	52	6.030	82.600	1469	0				
	Total	9525	166.985	171	18.945	270.59	5114	38				

S.No	Name of Blocks		Achievement										
		HT		DT 3- P Erctd.	3- PI	n LT	1-Ph LT		Total poles	BPL Service	33 kv Line		U/P
		Poles Erctd.	Line (km)	_, 514.	Poles Erctd.	Line (km)	Poles Erctd.	Line (km)	Erctd.	Connec. released	Poles Erctd.	Line (km)	
1	Assar	107	5.312	6	8	0.174	250	14.528	365				0
2	Marmat	233	10.817	16	37	0.575	734	40.385	1004		220	0.00	0
3	Bhaderwah	203	8.609	15	17	0.673	487	20.571	707				1
4	Doda	110	3.606	12	15	0.415	466	18.713	591				0
5	Bhagwah	387	11.700	18	32	0.946	910	33.554	1329				3
6	Gundna	271	12.099	17	24	0.696	722	29.709	1017		123	4.00	1
7	Thathri	306	13.198	25	67	1.577	679	27.972	1052				3
8	Gandoh/Bhelassa	601	24.608	49	89	2.508	1801	84.363	2491				3
	Total	2218	89.949	158	289	7.564	6049	269.795	8556	2477	343	4	11

New 33 KV sub stations at: -

New 33 KV Lines:-

1. Goha in Marmat Block.

- 2. Dhara in Gundana Block.
- Khellani to Goha in Marmat Block.
   Premnagar to Dhara in Gundana Block.

Source: - Executive Engineer, EPD, RGGVY, PDC, Doda

### **FISHERIES**



District Doda has rich number of water resources which are boon for the development of Fisheries sector in the region. Due to its diverse agro climatic features and abundance of streams, Lakes and hilly torrents, it is blessed with tremendous potential for the development of fisheries. The "**Trout**" of river Chenab and Neeru is famous all over the state. Block wise data on fish caught, year wise number of license holders, seed stocks, number of fish farms and number of ponds constructed are contained in this chapter.

**FISHERIES** 

TABLE NO: 4.1

### **License Holders & Quantity of Fish Caught in Doda District for the year (2012-13)**

S.No.	Name of Block	Constructions of ponds	Seed stocks	Low cost houses	Fish Caught (Qtls.)	License Holders (Nos.)	No. of Fish farm
1	Assar	-	-	02	80	14	-
2	Marmat	-	•	01	80	14	-
3	Bhagwah	01	3000	02	168	28	-
4	Doda	01	3000+16000	08	510	86	-
5	Gundna	-	•	01	102	17	-
6	Bhaderwah	02	6000+14000	09	1070	179	02
7	Gandoh	01	3000	01	264	44	-
8	Thathri	-	•	01	207.5	35	-
	Total	05	45000	25	2481.5	417	02

**Source: - Assistant Director Fisheries Doda** 

### **HORTICULTURE**



Horticulture has assumed importance in the District and makes a handsome contribution to the District domestic product. The fovourable agro climatic conditions, fertile soil, sub tropical climate are ideally suited forcultivation of fruit and vegetables in the district and offer immense scope for development of horticulture. In view of the potential available, fruit growing has become a majore industry and contributes largely to the export trade of the state. Looking to the importance of horticulture crops, considerable emphasis are placed on the development of horticulture crops i.e, fruit, vegetables, floriculture etc.

The major fresh fruit grown in the district are apple, apricot, peach, plum, cherry, olive, kiwi, citrus etc. Various dry fruits like walnut, peanut, almonds are also grown.

This chapter consists of five tables providing the block/ tehsil wise information about area under Major Horticulture crops, Production of fruit crops, Kind wise Production/Distribution Statement of Fruits Plants, Kind wise Grafting Report of Departmental Nurseries and information regarding Departmental Nurseries.

HORTICULTURE Table No: 5.1

### Area under Major Horticulture crops for the Year 2012-13(Ha)

S.No.	Kind of fruit					Name of Bl		2012 10(114	,	
	Fresh fruit	Marmat	Assar	Ghat	Gundana	Bhagwah	Thathri	Bhaderwah	Gandoh	Total
1	Apple	756.80	431.00	640.00	469.00	560.00	718.00	917.00	816.00	5307.80
2	Apple HD	1.35	0.50	0.75	0.40	0.50	0.50	1.50	0.70	6.20
3	Pear	205.00	155.00	145.60	99.60	150.00	217.90	226.90	199.10	1399.10
4	Apricot	53.85	31.65	61.00	41.90	35.80	41.00	32.20	34.25	331.65
5	Peach	18.00	22.28	13.00	11.00	20.00	19.00	20.00	26.00	149.28
6	Cherry	1.00	1.50	2.15	0.45	1.30	0.60	1.00	1.00	9.00
7	Plum	7.25	18.00	12.00	13.95	13.00	20.00	16.25	9.00	109.45
8	Citrus	7.00	15.46	5.00	5.00	7.00	5.00	2.30	3.00	49.76
9	Olive	35.00	70.00	70.00	7.00	16.00	42.50	1.00	0.50	242.00
10	Kiwi	0.05	0.10	0.05	0.04	0.03	0.05	0.22	0.06	0.60
11	Others	44.00	35.65	43.00	47.00	48.00	54.00	40.00	35.00	346.65
	Total-1	1129.30	781.14	992.55	695.34	851.63	1118.55	1258.37	1124.61	7591.49
					Dr	y Fruits				
1	Walnut	820.00	525.00	795.00	630.20	819.00	729.00	908.00	1029.00	6255.20
2	Peanuts	3.60	5.70	4.60	3.70	7.85	5.00	2.40	2.00	34.85
3	Almond	28.00	30.50	26.00	25.00	26.20	26.00	27.00	26.30	215.00
	Total-2	851.6	561.2	825.60	658.9	853.05	760.00	937.40	1057.30	6505.05
G.	Total	1980.9	1342.34	1818.15	1354.24	1704.68	1878.55	2195.77	2181.91	14456.54

Source: - Chief Horticulture Officer Doda.

**HORTICULTURE** 

Table No: 5.2
Production of fruit crops (MT.) for the Year 2012-13.

S.No.	Kind of fruit				N	ame of the I	Block			
	Fresh fruit	Marmat	Assar	Ghat	Gundana	Bhagwah	Thathri	Bhaderwah	Gandoh	Total
1	Apple	750.00	757.00	830.00	556.00	800.00	900.00	950.00	640.00	6183
2	AppleHD	01.00	0.00	0.00	0.00	0.00	0.00	0.00	0.00	1
3	Pear	360.00	390.00	225.00	120.00	290.00	450.00	775.00	210.00	2820
4	Apricot	35.00	38.00	35.00	28.00	32.00	31.80	38.00	34.00	271.8
5	Peach	21.00	26.00	25.50	17.00	16.40	15.00	24.00	22.00	166.9
6	Cherry	1.00	26.00	0.41	0.34	0.25	1.00	0.70	0.55	30.25
7	Plum	9.50	10.00	16.00	11.40	8.30	15.25	14.50	6.80	91.75
8	Citrus	10.30	15.50	10.70	10.20	8.30	10.50	2.30	1.65	69.45
9	Olive	2.65	0.85	4.80	1.10	0.90	2.70	0.00	0.00	13
10	Kiwi	0.01	0.01	0.01	0.00	0.00	0.01	0.02	0.00	0.06
11	Others	60.40	49.30	66.00	64.40	64.30	66.00	61.70	62.20	494.3
	Total	1250.86	1312.66	1213.42	808.44	1220.45	1492.26	1866.22	977.2	10141.51
					Dr	y Fruits				
1	Walnut	1190.00	840.00	900.00	1000.00	1040.00	896.00	985.00	1330.00	8181
2	Peanuts	0.05	0.07	0.08	0.05	0.05	0.05	0.03	0.02	0.4
3	Almond	1.10	1.05	1.00	1.05	1.05	1.10	1.08	1.10	8.48
	Total	1191.15	841.12	901.08	1001.05	1041.1	897.15	986.11	1331.12	8189.88
	G.Total	2442.01	2153.78	2114.5	1809.49	2261.55	2389.41	2852.33	2308.32	18331.39

Source: - Chief Horticulture Officer Doda.

Table No: 5.3

<u>Kind wise Grafting Report of Departmental Nurseries in respect of Doda district 2012-13</u>

S.No	Kind of fruit plants	Nos. available	Fit for grafting	Nos. attempted	Success	Percentage
1	Apple	86734	23207	23007	11532	50%
2	Apricot	10330	1846	1846	932	50%
3	Plum	335	335	335	165	49%
4	Walnut	5036	800	327	21	6%
Total		102435	26188	25515	12650	-

Source: - Chief Horticulture Officer Doda.

Table No: 5.4

<u>Kind wise Production/Distribution Statement of Fruits Plants in respect of Doda district 2012-13</u>

S.No	Kind of fruit plants	Opening balance as on 01-04-2012	Production during the year 2012-13	Total	Distribution during the Year	Revenue earned
1	Apple	7168	5823	12991	3296	0.989
2	Apricot	2183	1990	4173	1805	0.542
3	Plum	849	455	1304	542	0.163
4	Walnut U/B	17261	2290	19551	5549	0.832
5	Walnut B/G	39	73	112	100	0.05
6	pecannut	1514	00	1514	746	0.112
7	Pear	30	02	32	14	0.004
	Total	29044	10633	39677	12052	2.692

Source: - Chief Horticulture Officer Doda.

Table No: 5.5
<a href="mailto:15.5">Information regarding Departmental Nurseries2012-13</a>

S. No	Name of Nry.	Total area(in Ha.)	Area under orchid	Area under Nry.	Area under Path & Building etc.
1	FPH Khellani	2.25	1.70	0.45	0.10
2	MOCN Kund	0.97	-	0.90	0.06
3	MOCN Bhagwah	2.02	0.98	0.82	0.22
4	MOCH Bhella	2.00	0.75	1.00	0.25
5	MOCN Bhaderwah	1.90	0.40	1.20	0.30
6	MOCN Jakyas	1.50	0.92	0.53	0.05
7	MOCN Udyanpur	1.62	1.9	55	0.07

**Source: - Chief Horticulture Officer Doda** 

#### **SERICULTURE**



Sericulture is the cultivation of silk through rearing of silkworm. It is an agro-based industry. It involves the raising of food plants for silkworm, rearing of silkworm for production of cocoons, reeling and spinning of cocoon for production of yarn etc. for value added benefits such as processing and weaving.

Sericulture also includes the practical aspects such as increasing productivity of land as well as labour, stabilization of cocoon production, Improvement of silkyarn, fabric and generating profitable income for rural poor, SC, ST and OBC people. Silk is an animal protein fibre secreted (produced) by the silkworm larva for spinning of the cocoon. This cocoon provides a protective shell (shelter) for the soft and delicate caterpillar to pass the pupal stage inside it and metamorphose into animago (moth). Silkyarn is obtained from the silk cocoons. It also has gained a great importance in the District. Every year a large scale of cocoons are produced and sold.

This chapter gives the Block wise information about the plantation and number of trees for sericulture and production distribution and sales of cocoons in the district.

#### **SERICULTURE**

#### Table No. 6.1

#### **Plantation & Number of Trees for 2012-13**

S.No	Name of the Block	No. of nurseries	Area of nurseries Kanal- marla	No. of Plants raised in lakhs	Seedling / roots in lakhs	Plants received from one circle to another	Plants received from out agency	No of plants issued for plantation	No. of trees existing at the end of the year in circle
1	Assar	NA	NA	NA	NA	NA	NA	0	NA
2	Marmat	01	18.15	0.012	0.10	0	0	0.012	
3	Ghat	01	46.14	0.04	0.24	0	0.07	0.11	0.53
4	Bhagwah	00	00	0	0	0	0	0	
5	Gundna	03	67.04	0.094	0.40	0	0.042	0.136	0.56
6	Thathri	00	00	0	0	0	0	0	0
7	Bhaderwah	02	35.14	0.035	0.22	0	0.095	0.13	0.48
8	Gandoh	01	29.12	0.028	0.40	0	0.082	0.11	0.43
	Total	08	198.00	0.209	1.36	0	0.289	0.498	2.00

Table No. 6.2
PRODUCTION DISTRIBUTION & SALE OF CACOONS FOR THE YEAR 2012-13

S.No.	Name of the Block	Seed Distribution in Ozs	Cocoons production in (Kg)	Cocoon sold Rupees in Lakhs	Number of Rearing Families
1	Assar	NA	NA NA	NA	NA
2	Marmat	04	88	0.05	08
3	Bhagwah	20	440	0.30	22
4	Ghat/Doda	26	614	0.40	36
5	Bhaderwah	40	1110	0.90	60
6	Gandoh	73	2448	1.90	100
7	Thathri	0	0	0	0
8	Gundana	50	1300	0.65	52
	Total	213	6000	4.20	278

**Source: - Deputy Director Sericulture Doda.** 

#### <u>IRRIGATION</u>



District Doda is blessed with rivers like Chenab and Neeru. Irrigation is a crucial input for the development of agriculture in the district and the importance of irrigation statistics in the modernization and revolutionisation of agriculture cannot be under estimated.

Our District doesnot receive rain throughout the year and sometimes it is quite insufficient and it is neither uniform nor certain. This problem had since been solved by irrigation. In the district, 3792 hectares area under crop was irrigated during 2012-13. The bulk of irrigation is provided by canals and other sources also irrigate small areas.

This chapter provides information about blockwise cropped area irrigated respectively in the District.

Table No: - 7.1
Cropped Area (in Hect.)Irrigated in District Doda (2012-13)

S.No	Name of the Block	Rice/ paddy	Maize	Wheat	Barley	Other Cereals, Pulses & Millets	Sugar Cane/ oilseeds	Other food crops	Other non- food Crops	Total cropped area irrigated
1	Assar	0	25	7	0	0	0	77	4	113
2	Marmat	6	22	2	0	0	1	4	0	35
3	Bhagwah	3	216	127	0	31	7	0	0	384
4	Doda	4	88	70	0	0	0	4	5	214
5	Bhaderwah	340	166	24	0	20	0	0	0	550
6	Thathri	44	55	36	0	8	0	0	0	143
7	Gandoh	0	0	0	0	0	0	0	0	0
8	Gundna	21	157	117	0	0	5	0	2	302
Total		461	729	383	0	59	13	85	11	1741

Source: - S.E. Hydraulic Doda.

## PUBLIC HEALTH ENGINEERING



Water is the basic need of every one. Water is made available to all individual both throught Public stand post as well as Private pipe connections. Supply of portable drinking water is one of the basic programmes of our developmental plans. Achievements of the Public Hea Department indicate almost cent percent coverage of inhabited villages as per 2011 census. However, some villages/habitations once covered become problematic areas due to qualitative deficiencies. Less service level, source depletion, outlived design period of water supply schemes and extention of newly developed areas are also experienced in some cases and efforts are underway to cover all the habitations.

This chapter contains village and population benefited, Public stand post as well as Private pipe connections available, and number of schemes covered in District Doda.

#### **PUBLIC HEALTH ENGINEERING**

**Table No: - 8.1** 

#### Water Tap Installations by Purpose in District Doda up to year 2012-13

S.No Name of the District	PPC	PSP	Total
Doda	685	953	1638

**PPC: Private pipe Connection** 

**PSP: Public Stand Posts** 

Table No: - 8.2

Number of Drinking Water Schemes in District Doda during the year 2012-13

S.No	Name of the District	No of Schemes completed	Capacity (MGD)	Population covered (in Lacs)
	Doda	9	2.55	0.308

Table No. 8.3
Village covered under Portable water supply/population benefited for 2012-13

S.No	Name of the Block	Villages Covered	Population benefited (souls)
Total		122	0.713

Source: - PHE Dept. Jammu.

#### LIVESTOCK AND VETERINARY





The rearing of livestock is a very critical and core activity in the economic profile of the district. Although it is adopted as a subsidiary occupation by majority of the rural population, yet it constitutes a vital activity from the stand point of the economic welfare of the farmers. Moreover, the nomadic, gujjar and bakerwal population depends exclusively on sheep rearing for its livelihood. Most of the livestock population, particularly sheep have been transformed into high quality by using latest insemination techniques. Still a good portion of livestock is local and of inferior quality which needs improvement in both quality and quantity. Various steps are being taken to improve the quality and quantity of livestock.

Information on livestock population, health and breeding Programmed/artificial insemination, breeding institutions/preventive measure taken are contained in this chapter.

Table No. 9.1

Number of veterinary personnel for the year 2012-13

Name of the block	Veterinary Assistant Surgeon	Flock Supervisor	Vet. Asstt.	Live stock Assistants	Stock Assistants	Assistant Stockmen	Others	Total
Assar	01	01	00	00	05	11	02	20
Marmat	00	01	00	00	03	06	00	10
Ghat	02	02	00	00	05	14	02	25
Bhagwah	01	02	00	00	04	12	00	19
Gundna	00	00	00	00	01	01	00	02
Bhaderwah	01	01	00	00	03	07	01	13
Gandoh	01	03	00	00	02	09	00	15
Thathri	01	00	00	00	02	07	01	12
Total	07	10	00	00	25	67	06	116

# Table No: 9.2 Breeding programme/Artificial insemination For the year 2012-13

S.No.	Name of the block	Number of births recorded	Number of Animals castrated
1	Assar	17825	3012
2	Marmat	18104	2040
3	Bhagwah	18268	3710
4	Ghat	20110	4052
5	Gundana	11816	1520
6	Thathri	13332	1727
7	Gandoh	24315	4526
8	Bhaderwah	21740	3542
	Total	145510	24129

**Source: - District Sheep Husbandry Officer Doda.** 

Table No: 9.3
Sheep Farms/centers with Sheep/ Goat Population For the year 2012-13

S.No.	Name of the Block	Farms	Sheep Centers	Local	X bred	Total
1	Assar	-	05	20913	23685	44598
2	Marmat	-	04	20956	23738	44694
3	Bhagwah	-	06	18389	20843	39232
4	Ghat	-	07	35200	15735	50935
5	Gundana	-	02	12568	11583	24151
6	Thathri	01	02	11482	14250	25732
7	Gandoh	-	05	28012	57323	85335
8	Bhaderwah	-	04	24460	27800	52260
	Total	01	35	171980	194957	366937

Table No.9.4

Preventive measures taken, Patients treated and animals dosed/vaccinated(Units No.)For the year 2012-13

S.No.	Name of the Block	A	nimals Treated Dosed &	& Vaccinated	
		Vaccinated	Dosed	Dipped	Total
1	Assar	24480	103940	775778	204198
2	Marmat	18780	8941	45475	73197
3	Bhagwah	15280	83985	59235	158500
4	Ghat	14356	128801	40400	183557
5	Gundana	9001	96880	18556	124437
6	Thathri	20381	90225	32942	143548
7	Gandoh	36530	121553	74062	232145
8	Bhaderwah	16850	69776	28231	114857
	Total	155658	704101	374679	1234438

**Source: - District Sheep Husbandry Officer Doda.** 

Table No: 9.5
Animals slaughtered (Units: Nos.)(2012-13)

S.No.	Name of the Block	Sheep	Goat	Total
1	Assar	15280	3768	19048
2	Marmat	16725	2082	18807
3	Bhagwah	12270	4400	16670
4	Ghat	13955	614	14569
5	Gundana	8025	1749	9774
6	Thathri	12450	6546	80996
7	Gandoh	23955	10792	34747
8	Bhaderwah	15455	3470	18925
	Total	118115	33421	151536

**Source: - District Sheep Husbandry Officer Doda.** 

Table No. 9.6

Number of Veterinary Personals 2012-13

	_						113 2012		ı	ı	
S.No.	Name of	Distt.	BVO	VAS	AVO	LSS	Sr.VP	VP	Attendant	Others	Total
	the block	Officers									
1	Assar	00	00	00	01	00	02	01	05	00	09
2	Marmat	00	00	02	01	00	07	11	20	01	42
3	Bhagwah	00	00	02	00	01	02	05	09	00	19
4	Doda	03	00	05	00	01	10	07	24	17	67
5	Gundana	00	00	03	00	02	00	06	08	00	19
6	Bhadarwah	00	01	10	01	02	17	08	38	02	79
7	Bhallessa	00	01	06	01	02	05	12	25	01	53
8	Thathri	00	00	03	00	01	04	03	08	00	19
	Total	03	02	31	04	09	47	53	137	21	307

**Source: - Chief Animal Husbandry Officer Doda.** 

Table No. 9.7
Breeding Programme / Artificial Insemination for 2012-13

S.No.	Name of the block	No. of artificial Insemination done	No. of births recorded	No. of animals Castrated
1	Assar	353	118	228
2	Marmat	2133	747	376
3	Bhagwah	912	313	310
4	Doda	2020	715	352
5	Gundana	0	0	250
6	Bhadarwah	5111	1738	450
7	Bhallessa	1856	749	443
8	Thathri	930	322	210
	Total :	13315	4702	2619

Table No. 9.8

Breeding Programme / Artificial Insemination for 2012-13

S.No	Name of the block	Unit/Sub units	Livestock Dev. centres	Mobile Dispensaries	Vety. Dispensaries	Ist. Aid Centres	Artificial Breeding Stations	Frozen semen centres	Others Lab/PDC/PEC/ LN2 Plant/Hatchery	Total
1	Assar	00	02	00	00	01	00	01	00	04
2	Marmat	00	01	00	01	07	00	00	02	11
3	Bhagwah	01	02	00	01	04	00	00	00	08
4	Doda	01	05	01	01	01	00	00	06	15
5	Gundana	00	00	00	04	02	00	00	00	06
6	Bhaderwah	01	03	00	04	03	01	01	09	23
7	Bhallessa	01	04	01	07	07	00	00	01	21
8	Thathri	00	03	00	02	02	00	00	01	08
	Total :	04	20	02	20	27	01	02	19	96

**Source: - Chief Animal Husbandry Officer Doda** 

#### **ANIMAL HUSBANDRY**

Table No. 9.9

#### **Preventive measures taken2012-13**

S.No.	Name of Block	Species			
		Cattle	Vaccinated	Dosed	Dipped
1	Assar	-do-	7370	11620	-
2	Marmat	-do-	20440	32338	-
3	Bhagwah	-do-	12728	13220	-
4	Doda	-do-	16757	42731	-
5	Gundana	-do-	12388	14238	-
6	Bhadarwah	-do-	40349	61384	-
7	Bhallessa	-do-	22730	65623	-
8	Thathri	-do-	13630	23130	-
	Total		146392	264284	-

**Source: - Chief Animal Husbandry Officer Doda.** 

#### **FOREST**



Forests are one of the most important components of the terrestrial environmental system and a complete resource base. They form an ecological system consisting of tree dominated vegetative cover. Forests have multi- dimensional role to play. They provide not only timber, fuel wood, Pulpwood, fodder and fiber grass and non-wood forest produce and support industrial and commercial activities but also maintain the ecological balance and life support systems essential for food production, health and all round development of mankind. As per the National Forest Policy 1988 one- third of total geographical area (20 percent for plains and 66 percent for hilly areas) should be under tree cover.

Doda District is a hilly area encircled by dense forests. The District is endowed with vast wealth of natural beauty and is extensively rich in forests.

This chapter contains tables on area under forest by Blocks and by category viz, coniferous, non-coniferous, un-commercial reserves. Data are also given on major and minor forest produce, out turn of timber, revenue realized from forest and export & value of timber.

FOREST
Table No. 10.1
BLOCK WISE FOREST AREA (in square km) (2012-13)

S.No.	Name of the Block	Forest Area	Wild Life Area
1	Assar	47.59	0
2	Bhagwah	30391.82	0
3	Gundna	7109.15	0
4	Ghat	3266.95	0
5	Marmat	109.66	0
6	Bhaderwah	136287	0
7	Gandoh	NA	NA
8	Thathri	NA	NA
	Total	177212.17	0

Table No: 10.2
SPECIES-WISE FOREST AREA BY COMPOSITION (in sq km) (2012-13)

S.No.	Classification				Name	of the Block	·		
	Specie wise	Assar	Ghat	Bhagwah	Marmat	Gundna	Bhaderwah	Gandoh	Thathri
1	Coniferous (Soft Woo	od)							
	a) Deodar	24.13	512	3683.05	-	885.05	19367	-	-
	b) Chir	1.13	5	-	-	-	16314	-	-
	c) Kail	32.12	1578.05	5995.87	-	2538.45	13393	-	-
	d) Fir	50.33	406.90	9596.75	-	1143.40	16968	-	-
	e) Others	0	-	9633.97	-	-	0	-	-
	Total Coniferous Softwood	107.71	2501.95	28909.64	-	4566.90	66042	-	-
2	Non-Coniferous (Soft & Hard Wood)	19.55	-	-	-	-	0	-	-
3	a) Uncommercial Reserves	0	764.63	1541.25	-	2483.55	0	-	-
4	Non-wooden Area	29.99	-	-	-	-	0	-	-
	G.Total	157.25	3266.58	30450.89	-	7050.45	66042	-	-

Source: - Chief Conservator of Forests Doda.

Table No: 10.3
OUT TURN OF FOREST PRODUCTS (2012-13)

S.No.	Out turn of Forest				N	Name Of Block			
	Products (000 Cubic Meter)	Assar	Ghat	Bhagwah	Marmat	Gundna	Bhaderwah	Gandoh	Thathri
1	Timber	2683cft or 75.98 M3	838.56	-	43389 cft or 1228.80 M3	4900.11	982524 Cft (SFC) Deptt. Extraction=46390	-	-
2	Firewood(Qtls)	-	-	80	100 Qtls	-	99 Qtis	-	-
3	Total Major Products (Guchchies)	-	-	7	-	-		-	-
4	Minor Forest Products ( Qtls)	•	-	-	16.10 Qtls	-	5327 kgs	-	-

Table No: 10.4
Area Exploited, out-turn and value of timber(Area in sq.km/Quantity in cubic feet)(2012-13)

	Area Exploited, out-turn and value of timber(Area												
S.No.	Name of		Deodar			Chir/Fir			Kail			Tota	l
	the Block												
		Area	Quantity	Value	Area	Quantity	Value	Area	Quantity	Value	Area	Quantity	Value
		exploited	extracted	(Rs. in	exploited	extracted		exploited	extracted		exploited	extracted	(lac Rs.)
		·	cft.	lacs)		CFT.			cft.			cft.	, ,
1	Assar	3.55 sq.	1693	9.193	0	0	0	0	990	3.861	3.55 sq.	2683	13.054
		km									km		
2	Marmat	1.99 sq.	17897	97.18	0	1967	4.622	0	23525	91.747	1.99 sq.	43389	193.549
		km									km		
3	Bhagwah		-	-		-	-	-	-	-	-	-	-
4	Doda(Ghat	-	428.86	2.328	-	6.00	0.02	-	403.70	1.574	-	838.56	3.922
	)												
5	Gundana	-	4198.53	22.78	-	-	-	-	701.58	2.736	-	4900.11	25.534
6	Bhaderwah	2420 Ha	346681	-	-	364042	-	-	237140	-	-	947863	1289090379.37
7	Gandoh	NA	NA	NA	NA	NA	NA	NA	NA	NA	NA	NA	NA
8	Thathri	NA	NA	NA	NA	NA	NA	NA	NA	NA	NA	NA	NA
	Total	2425.54	351308.3	25.108	0	364042	0.02	0	238245.28	4.31	5.54	953601.6	1289090408.826
			9									7	

Source: - Chief Conservator of Forests Doda

FOREST Table no: 10.5

#### **REVENUE REALISED FROM FORESTS) (2012-13)**

S.No.	Name of the Block	Revenue Realized (Rs. in lacs)
1	Assar	180747/-
2	Bhagwah	3109371/-
3	Bhaderwah	7409136/-
4	Gandoh	NA
5	Ghat	1355492/-
6	Gundna	NA
7	Thathri	NA
8	Marmat	542203/-

Table No: 10.6 EXPORT OF TIMBER) (2012-13)

S.No	Name of the Block	Total Quantity Exported ( cubic Feet)
1	Assar	Nil
2	Bhagwah	NA
3	Bhaderwah	154625 Scants= 442567 Cft
4	Gandoh	NA
5	Ghat	NA
6	Gundna	NA
7	Thathri	NA
8	Marmat	Nil

**Source: - Chief Conservator of Forests Doda** 

Table No: 10.7
OUT TURN OF IMPORTANT MINOR FOREST PRODUCE (2012-13)

Produce				Name O	f the Block			
	Assar	Bhaderwah	Bhagwah	Gandoh	Gundna	Ghat	Marmat	Thathri
Anardana	-	-	0	NA	NA	NA	-	NA
Resin	-	-	0	NA	NA	NA	-	NA
Antemesia	-	-	0	NA	NA	NA	-	NA
Bunafsha	-	-	0	NA	NA	NA	-	NA
Guchies(Qtls)	-	53.27kg	7	NA	NA	NA	-	NA
Dhoop	-	-	0	NA	NA	NA	-	NA
Discorea	nil	-	0	NA	NA	NA	16.10 qtls	NA
Rasount	-	-	0	NA	NA	NA	-	NA
Bala Doona	-	-	0	NA	NA	NA	-	NA
roots								
Kour	-	-	0	NA	NA	NA	-	NA
Kikarsighi	-	-	0	NA	NA	NA	-	NA
Murhkbala	-	-	0	NA	NA	NA	-	NA
Brahmbooti	-	-	0	NA	NA	NA	-	NA
Kath	-	-	0	NA	NA	NA	-	NA
Valerina roots	-	-	0	NA	NA	NA	-	NA
Hariculan	-	-	0	NA	NA	NA	-	NA
Surangjan	-	-	0	NA	NA	NA	-	NA
Basian	-	-	0	NA	NA	NA	-	NA
Aftinoon	-	-	0	NA	NA	NA	-	NA
Revand	-	-	0	NA	NA	NA	-	NA
Buch	-	-	0	NA	NA	NA	-	NA
Althine	-	-	0	NA	NA	NA	-	NA
Others	-	-	0	NA	NA	NA	-	NA
Total	-	53.27kg	7				16.10 qtls	

**Source: - Chief Conservator of Forests Doda.** 

#### **TOURISM**



We all are familiar with this saying "ATITHI DEVO BHAWA". Tourists are our "Atithi" i.e., guests. They add to the funds of Government, so they are our "Dev". Doda district is famous for its scenic beauty. There are lots of scenic/picnic spots which attract huge number of tourists every year from different parts of the country and abroad. The places like Jai valley, Chinta valley, Bhal Padri, Khanitop, Guldanda, Nalthi, Khellani Top,Lake View Resort Gatha, Seoz meadow, Lal Dhraman, Dal Dhraman, Dedni, 36 Dhars(meadows) of Dessa area, Dehra Top, Chanderani, Margan Top, Pul Doda- Ramban Water body (22 Km), etc. attract thousands of tourists every year. The district has vast potential of pilgrimage tourism being a place of annual yatras like Kailash Kund Yatra, Roushera Mata yatra, Nagni Mata yatra, Subar Naag Yatraetc. Pilgrims also visit Chandi mata temple, Gupat Ganga Temple and Vasuki Naag ji temple in Bhaderwah every year.

Tourism has a multiplier effect on income, employment generation and gives tremendous fillip to the economy. Looking towards the importance of tourism the Govt. is bringing tourism on rails by making all the tourists resorts more attractive to the tourists.

The tables in this chapter present the data on the number of both domestic and foreign tourists visiting various tourists' resorts and number of tourists Bungalows, guest house, and paying guest present in the District Doda.

TOURISM Table No. 11.1(2012-13)

S.No.	Name of the Block	Tourists/Adventure Huts	Tourist Bungalows/Rest House/Youth Hostel	Paying Guest Houses	Total
1	Assar	-	-	-	-
2	Marmat	-	-	-	-
3	Gundna	-	-	-	-
4	Bhagwah	-	-	-	-
5	Bhaderwah	11	03	61	75
6	Ghat/Doda	3	1	-	4
7	Thathri	-	-	-	-
8	Gandoh	-	-	-	
	Total	14	04	61	79

TABLE NO. 11.2
Hotels & Restaurants for Tourists (Registered)

S.No.	Name Of the	Hotels	s(No.s)	Restaurants(Nos)	Total	
	Block	Private	Govt.			
1	Assar	-	-	-	-	
2	Marmat	-	-	-	-	
3	Gundna	-	-	-	-	
4	Bhagwah	-	-	-	-	
5	Bhaderwah	39	0	41	80	
6	Ghat/Doda	1	-	6	7	
7	Thathri	-	-	-	-	
8	Gandoh	-	-	-	-	
	Total	40	0	47	87	

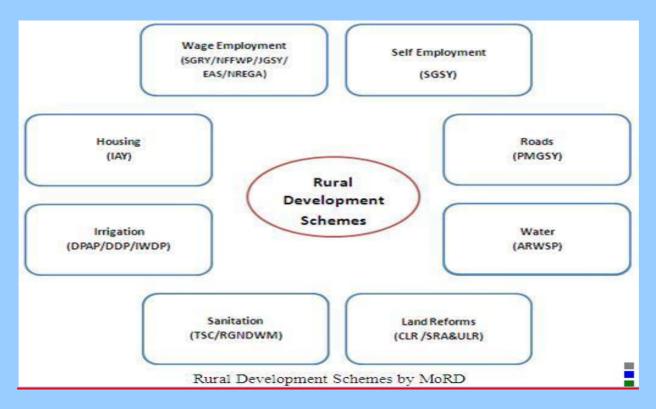
Source: - Chief Executive Officer BDA Bhaderwah, Dy. Director (P&S) Directorate of Tourism, Jammu.

## TOURISM TABLE NO.11.3

	GENERAL TOURISTS										
Picnic & Sight Seeing	Domestic	Outside state	Foreigner	Total							
	30000	6000	100	36100							
		DII ODIM TOUDICTO									
		PILGRIM TOURISTS									
Kailash Yatra	30000	5000	100	35100							
Machail Yatra	31000	7000	75	38075							
Mani Mahesh Yatra	10000	3000	50	13050							
Roushera Mata Yatra	8000	0	25	8025							

**Source: - Chief Executive Officer BDA Bhaderwah.** 

#### **Rural Development Schemes**



Rural development in general is used to denote the actions and initiatives taken to improve the standard of living of the people who live in villages. The government takes the required initiatives to improve this by various employment programs, by providing schools and colleges, by the development of infrastructure, health centres and other schemes exclusively for rural India. The Rural Development and Pancchayati Raj in Doda District thus in the present context emerges to be the sole movement destined to change the face of the rural society. Rural Development Department in Doda District infact has come of age through the Panchayati Raj route and has, for last more than two decades, been involved in the implementation of the various Centrally sponsored schemes and the schemes having been carved out by the State government for upliftment of the rural society.

In Doda District, Mahatma Gandhi National Rural Employment Guarantee Act (MGNREGA), Indira Awas Yojna (IAY), etc. are presently being looked after through Rural Development Department by which rural infrastructure has been greatly strengthened and wage employment to poor and down-trodden strata of the society afforded at their doorstep. Efforts on sustained basis have been made to eradicate poverty from rural life and provide means of livelihood to the rural poor

Total Sanitation Campaign has also been launched by Rural Development Department in the pursuit to bring about a real revolution in village life providing unpolluted living environment. Provision of individual household latrines, community latrines, institutional latrines, women complexes and Rural Sanitation Marts are being attempted through this programme, which is being implemented in a mission mode manner and aims at to lift the society to the new heights of the glory.

### **Rural Development Schemes**

### Table No. 12.1

#### For the year 2012-13.

S.No.	Name of the Block	Panchayats(No.)	Villages(No.)	No.of BPL families
1	Assar	15	19	3012
2	Marmat	22	18	2831
3	Bhagwah	24	11	4340
4	Doda(Ghat)	27	59	3470 as per 2002 census
5	Gundna	18	19	2358
6	Bhadarwah	42	119(1 un-inhabited)	2534(as per BPL census 2002-2007)
7	Gandoh	52	66	6806
8	Thathri	31	91	NA

**Source: - Assistant Commissioner Dev. Doda.** 

Table No. 12.2
Halqa-Wise Number of work under MGNREGA Unified during 2012-13 of different Blocks.(Unit Nos.)

S.No.	Name of the Block	Link road/ P/ Path-C/ Path	Lane/ Drains	X-ing / culverts	Health/ Sanitation	Minor irrigation	Afforestation	Others	Total	Man days generated
1	Assar	89	235	-	-	21	nil	405	705	368685
2	Marmat	38	220	0	263	14	0	468	965	179129
3	Bhagwah	-	364	-	428	19	-	560	1371	440344
4	Doda(Ghat)	461	259	10	-	22	-	1120	1872	440458
5	Gundna	122	370	-	200	18	-	689	1399	386862
6	Bhadarwah	617	240	0	0	20	0	432	1309	458499
7	Gandoh	282	200	-	-	43	-	2935	3460	8.28 lacs
8	Thathri	0	720	0	56	110	0	1033	1919	632060
	G. Total	160	590	0	463	32	0	1157	2364	565991

**Table No. 12.3**Number of houses constructed under IAY/RHS/ Panchayat Halqa- wise 2012-13

S.No.	Name of the Block	Construction	Upgradation
1	Assar	22	0
2	Marmat	14	0
3	Bhagwah	18	0
4	Doda(Ghat)	25	0
5	Gundna	NA	NA
6	Bhadarwah	39	0
7	Gandoh	27	0
8	Thathri	31	1

**Source: - Assistant Commissioner Dev. Doda** 

#### **TOTAL SANITATION CAMPAIGN**

#### **Table No. 12.4**

#### PROGRESS REPORT FOR THE YEAR 2012-13 (PHYSICAL) IN RESPECT OF DISTRICT DODA

S.No.	Name of					Household	d Latrines				
	Block	Project	objective	Comm. Ach	nievement		201		Achievement ending		
				ending	3/2012	Target		Achievemen	t	03/2013	
		APL	BPL	APL	BPL	APL	BPL	APL	BPL	APL	BPL
1	Assar		3367	325	1161	263	1050	121	276	446	1437
2	Marmat		2937	400	1295	229	920	125	263	525	1558
3	Bhagwah		4549	621	2723	355	1420	150	410	771	3133
4	Doda		4274	581	2965	334	1330	206	1260	787	4225
5	Bhaderwah		4846	800	3218	378	1500	212	585	1012	3803
6	Thathri		5200	792	1862	405	1620	85	260	877	2122
7	Gundana		2511	401	1045	196	800	85	260	486	1305
8	Bhallessa		4346	970	3561	340 1360 212 890			970	4451	
	Total		32030	4890	17830	2500	10000	1196	4204	5874	22034

S.No.	Name of					School La	atrines				
	the Block	Project of	objective	Comm. Ach			201	2-13			ment ending
				ending 3/2012		Target	Target Achievement			03/2013	
		No. of schools	No. of units	No. of schools	No. of units	No. of schools	No. of units	No. of schools	No. of units	No. of schools	No. of units
1	Assar	100	200	61	125	39	75	5	10	66	135
2	Marmat	107	214	59	151	48	63	8	15	67	166
3	Bhagwah	153	306	105	236	48	67	10	20	115	256
4	Doda	187	374	113	213	70	154	14	28	127	241
5	Bhaderwah	94	188	67	156	27	32	8	12	75	168
6	Thathri	93	195	93	195	9	13	9	13	102	208
7	Gundana	74	150	64	135	10	15	10	1515	7474	150150
8	Bhallessa	251	538	198	448	44	77	11	21	209	469
	Total	1059	2165	760	1659	295	496	75	134	835	1793

**Source: - District Panchayat Officer, Doda** 

Table 12.5
Employment generated under NREGA MPR part-I during 2012-13

S. No.	Name of the Block	Cumulative No. of HH issued Job card (till the reporting Month)			Cumulative No. of HH demanded employment (till the	Cumulative Labour Budget estimation of	Cumulative No. of HH Provided employment (till the	No.of HH Working under NREGA during the	Cumulative Labour Budget estimation of persondays (till the		
		SC	ST	Others	Total	reporting	employment	reporting	reporting	reporting	
		a b		b c		month)	provided (till the reporting month)	month)	month	month)	
1	2			3		4	5	6	7	8	
1	Assar	1233	763	3879	5875	4863	804.948	4863	4863	482.976	
2	Bhagwah	432	524	8506	9462	6870	961.403	6870	5648	576.851	
3	Doda	1106	135	8277	9518	9074	1586.977	9074	6574	952.201	
4	Bhaderwah	1129	809	6451	8389	7045	1001.041	7045	6024	600.634	
5	Thathri	1258	1743	6680	9681	7400	1379.977	7400	1800	827.999	
6	Bhallesa	2032	3940	8874	14846	10254	1807.109	10254	9352	1084.282	
7	Marmat	760	180	3459	4399	3991	727.779	3991	3560	436.674	
8	Gundna	297	415	5926	6638	6239	1093.942	6239	5531	356.376	
	Total	8247	8509	52052	68808	55736	9363.170	55736	43352	5617.991	

S. No.	Block		tive No. o g Month)	f HH issue	d Job card	Cumulative No. of HH completed 100 days (till the reporting month)	No. of HH which are beneficiary pf land reform/IAY	No.of disabled beneficiary individuals	
		SC	ST	Others	Total	women			
		а	b	С	d	Е	10		
1	2			9		10	11	12	
1	Assar	47929	33182	287574	368684	27171	698	0	4
2	Bhagwah	57245	39631	343468	440344	131600	611	2	7
3	Doda	94493	65418	566959	726871	181718	1271	15	25
4	Bhaderwah	59605	41265	357629	458499	114625	1697	78	8
5	Thathri	82168	56885	493007	632060	31603	1400	40	15
6	Bhallesa	107600	74493	645603	827696	206924	3560	35	70
7	Marmat	43334	30001	260004	333339	83335	560	20	8
8	Gundna	65137	45095	390819	501050	125263	1198	30	15
	Total	557511	385969	3345064	4288543	902238	10995	220	152

Source: - Assistant Commissioner Dev., Doda.

<u>Table 12.6</u>
<u>Financial Performance during 2012-13 (Rs in lacs.)</u>

S. No.	Block	OB as on 1 <sup>st</sup>	Release o	_	Funds withdrawn	Misc	Funds tra	nsferred 1	o Blocks	Total availability
		april of the year	Central share	State share	from PO"s		Central share	State share	Total	including of OB
		3	5	6		7	8	9	10	11
1	Assar	0.0			0.00	4.896	407.970	42.09	450.064	454.960
2	Bhagwah	24.490			0.00	0.00	539.580	67.821	607.401	631.891
3	Doda	105.953			0.00	2.55	797.070	68.20	865.266	973.769
4	Bhaderwah	173.00			100.00	1.278	515.700	73.03	588.732	663.010
5	Thathri	38.250			0.00	0.00	857.420	64.61	922.032	960.282
6	Bhallesa	65.407			0.00	2.360	867.640	103.00	970.637	1038.404
7	Marmat	101.594			50.00	2.250	269.330	43.975	313.305	367.149
8	Gundna	59.084			0.00	3.790	559.690	43.27	602.962	665.836
9	District level	237.559			0.00	46.284	0.00	0.00	0.00	25.733
	Total	805.337	4406.290	506.00	150.00	63.408	4814.400	506.00	5320.399	5781.034

S.	Block	Cumulative				Cumulative	Expenditure	<u> </u>		
No		Labour Budget	Un- skilled	On semi	On material	Administra Expenses		Total	Central share	State share
		estimation Total Expenditure (till the reporting month)	wages	skilled & skilled wages		Recurring	Non- Recurring			
1	Assar	454.960	274.960	79.00	79.00	12.00	10.00	454.960	412.866	42.094
2	Bhagwah	631.111	410.167	44.353	155.091	15.50	6.00	631.111	563.290	67.821
3	Doda	973.769	577.00	161.250	187.215	19.80	28.504	973.769	905.573	68.196
4	Bhaderwah	662.970	420.633	85.647	119.102	26.90	10.688	662.970	589.938	73.032
5	Thathri	960.270	550.700	172.500	194.630	28.00	14.440	960.270	895.658	64.612
6	Bhallesa	1038.404	623.400	176.395	191.379	36.72	10.510	1038.404	935.407	102.997
7	Marmat	367.149	226.675	40.129	65.345	16.00	19.00	367.149	323.174	43.975
8	Gundna	665.836	416.376	73.160	155.780	17.22	3.30	665.836	622.564	43.272
9	District level	20.032	0.00	0.00	0.00	13.922	6.110	20.032	20.032	0.00
	Total	5774.501	3499.911	832.434	1147.542	186.062	108.552	5774.501	5268.502	506.00

Source: - Assistant Commissioner Dev., Doda.

#### **CONSUMER PUBLIC DISTRIBUTION SYSTEM**



The Consumer Affairs and Public Distribution Department previously known as Food and Civil Supplies Department is one of the oldest Department in the State entrusted with the responsibility of implementing one of the prime social sector programme of providing "Food Security" to one and all in general and to the vulnerable sections of the Society in particular by way of providing foodgrains like rice, wheat, and Atta and other essential commodities like Sugar, K.oil and Petroleum Products besides, protecting the consumer rights.

The Department of Consumer Affairs and Public Distribution has been performing the following prime functions:

- Public Distribution System
- Regulation of Supplies, LPG and other Petroleum Projects etc.

- Price/Market Control
- Redressal of Consumer Grievances and Protection of Consumer Rights
- Consumer Awareness Programme

The public Distribution System envisages the system of management of food economy and distribution of foodgrains at affordable prices. It includes Raion card holder under different caregories i.e APL, BPL and AAY.

#### **BELOW POVERTY LINE (BPL)**

While identifying the BPL families the thrust is to include the really poor and vulnerable sections of the society such as landless agriculture labours, marginal farmers, rural artisans/craftsman such as porters, tappers, weavers, blacksmiths, carpenters etc. in the rural arrears and slum dwellers and persons earning their livelihood on daily basis in the informal sector like potters, rickshaw-pullers, cart-pullers, fruit and flower sellers on the pavement etc in urban areas. The Gram -Panchayats and Gram -Sabah's are also involved in the identification of eligible families.

#### **ANTYODAYA ANNA YOJNA (AAY)**

Like other parts of the State, Department of Consumer Affairs and Public Distribution in District Doda is implementing AAY Scheme with effect from April, 2001 in order to ameliorate the plight of the poor/weaker sections of this State.

#### **ANNAPURNA SCHEME**

Further, the CAPD Department is also implementing Annapurna Scheme in the District with effect from 1.4.2001 to give coverage to such senior citizens, who are destitute having no source of income, above the age of 65 years and not covered under National Old Age Pension Scheme. Under the Scheme 10 Kgs of foodgrains per head per month is provided to 10220 Souls free of cost.

#### **CONSUMERPUBLICDISTRIBUTIONSYSTEM**

Table No: 13.1 (2012-13)

S. No.	Name of the block		Ration c	ard holders ur	nder
		APL	BPL	AAY	Total
1	Assar	NA	NA	NA	NA
2	Ghat	12625	5709	2313	20647
3	Gandoh	3999	3956	1698	9653
4	Gundna	2907	1748	748	5403
5	Marmat	1584	1666	725	3975
6	Bhagwah	2309	1294	588	4191
7	Bhaderwah	9760	3894	1330	14984
8	Thathri	9892	6582	3256	19730
	Total	43076	24849	10658	78583

Source: - Assistant Director Food & Supplies, Doda

#### **HANDLOOM**



In the Doda District, Handloom holds enormous potential to create self employment opportunities and bring distinctive improvement in the quality of life. The unique selling point of the Handloom sector is that it is highly labour intensive industry with low capital investment. It is also a low energy sector with no adverse impact on the environment as weaving is a totally pollution free activity. The department of Handlooms is implementing various developmental schemes in the district. Many centrally sponsored schemes are also being implemented with the objective of bringing more and more people in this fold. Besides providing these weavers a platform for marketing their products, the events like Expos and fairs are also aimed at popularizing Handlooms as one of the best choices for profession or enterprise. Various woollen items like export tweed, blazers, blankets, shawls, dhussas and kani shawls are also produced. To create awareness among the weavers and cooperative handloom societies in District Doda, many awareness programmes are also organized by the Director Handlooms Department J and K Government.

This chapter includes information about number of Handloom Coop Societies, blockwise number of units & employment, production of handloom goods and their sale.

Table No. 14.1

Number of Handloom Coop Societies (2012-13)

S.No.	Name of the Block	No. & Societies	Membership	Production	Sale
1	Assar	-	-	-	-
2	Marmat	01	150	-	-
3	Ghat	05	258	17.50	17.50
4	Gundna	01	100	-	-
5	Bhagwah	05	108	16.00	16.00
6	Bhaderwah	02	52	2.10	2.10
7	Gandoh	02	50	-	-
8	Thathri	05	172	18.40	18.00
	Total	21	890	54.00	54.60

Table No. 14.2(2012-13)

S.No	Name of The Block	Handloom Weaving		Readymade Garments		Calico Printing		Other than Handloom Weaving		Total	
		С	TT	С	TT	С	TT	С	TT	С	TT
1	Assar	-	-	-	-	-	-	-	-	-	-
2	Marmat	-	-	-	-	-	-	-	-	-	-
3	Ghat	02	20	01	15	-	-	-	-	03	35
4	Gundna	-	-	-	-	-	-	-	-	-	-
5	Bhagwah	01	10	-	-	-	-	-	-	01	10
6	Bhaderwah	01	10	-	-	-	-	-	-	01	10
7	Gandoh	-	-	-	-	-	-	-	-	-	-
8	Thathri	01	10	-	-	-	-	-	-	01	10
Total		05	50	01	15	-	-	-	-	06	65

**TT- Trainees Trained** 

**C-Centers** 

**Source: - Assistant Director Handloom** 

## HANDLOOM UNITS BY ACTIVITIES Table No. 14.3

Blockwise number of units & employment 2012-13

S.No.	Name of the	Type of Activity		Number	Employment	
	Block	Weaving	C&T			
1	Assar	-	•	-	-	
2	Marmat	-	-	-	-	
3	Ghat	01	02	03	06	
4	Gundna	-	-	-	-	
5	Bhagwah	-	02	02	04	
6	Bhaderwah	02	02	04	80	
7	Gandoh	-	-	-	-	
8	Thathri	01	02	03	06	
	G.Total		08	12	24	

**Source: - Assistant Director Handloom** 

# **CO-OPERATIVE**



Development is essentially a process of change from autonomous status to organized optional change. The people trapped in illiteracy, poverty and suffering from extremes of material and social deprivation tend to loose impulses of awareness and motivation and this deprivation makes them weak, isolated, vulnerable and powerless. The co-operative play an important role in influencing the people towards social and economic changes and offer unlimited possibility of participation in economic insurgence.

Co-operative is an old movement in the state. The Programme has made good progress in the District as in the state and has brought within it many old activities like agriculture credit, sale service, marketing transport, handicrafts units etc. The number of various types of societies, membership therein capital structure of the societies etc are given in this chapter.

# **CO-OPERATIVES**

Table 15.1 Year 2012-13

S.No.	Name of the Block	Total No. of coop. societies registered (CS Act1989)	Membership	Share Capital	Working Capital	Business conducted by functional coop. societies	Loan Advanced	Loan Outstanding	Loan Overdue
1	Assar	02	357	2.46	4.96	21.098	0.00	98016	98016
2	Marmat	05	933	2.81	3.52	9.651	0.00	0	0
3	Ghat	12	3077	17.65	31.72	59.620	0.00	394542	394542
4	Gundna	02	547	2.76	5.25	19.118	0.00	282471	200
5	Bhagwah	05	619	4.53	8.22	30.756	0.00	383322	383322
6	Bhaderwah	23	3736	11.44	19.13	69.093	223000	526705	191612
7	Gandoh	04	5188	8.23	10.35	28.337	0.00	465200	465200
8	Thathri	08	3029	11.88	22.48	42.005	0.00	1857695	334000
	Total	61	17486	61.76	105.63	279.678	223000	4007951	1866892

Source: Deputy Registrar, Co-operative Societies, Agri. Doda.

# ELECTRICITY



Power holds a key to any developmental effort. It is an essential component for sustained economic growth and commensurate growth in power supply is required to ensure that economy keeps growing at 8-9 percent. The gradual increase in the demand of power means the economy is growing and is leading to modernization, industrialization and improvement in basic amenities culminating into quality of life.

Considerable progress has been made in development of power resources in the state. Most of the villages have been electrified and provided power for several purposes in addition to domestic use. Data on category wise number of electric installations, villages /hamlets electrified etc. in the district are given in this chapter.

# **ELECTRICITY**

# **Table No.16.1**

# Year wise/Category wise number of electric installation (2012-13)

S.No.	Name of The Block	Commercial connection	Lighting	Power connection / State & central connection	Total
1	Assar	7	899	3	909
2	Marmat	166	2570	11	2747
3	Doda	1369	7550	58	8977
4	Bhagwah	52	2784	15	2851
5	Gundna	7	2510	13	2530
6	Bhaderwah	1510	11422	104	13036
7	Gandoh	0	0	0	0
8	Thathri	197	2705	39	2941
'	Total	3308	30440	243	33991

Source: - Executive Engineer, Elect. Maintt. & RE Division, Doda.

# **ROADS AND BUILDINGS**



Public Works Department (Roads and Buildings) is a premier agency of the District for construction, up gradation and maintenance of roads, buildings and bridges in the District. The department also acts as the technical advisor in all aspects of construction

Public Works Department (Roads and Buildings) has been endeavoring to provide technical lead to other departments of the District by introducing latest construction techniques and materials, so as to achieve higher standards. Public Works department has been maintaining material database and has standardized the Specifications, Common Schedule of Rates, Confidential analysis etc. for adoption by all other departments and Corporations of the District. The PWD (R&B) has been entrusted to undertake primarily the following tasks:

Construction & Maintenance of New Roads & Bridges;

- Design, Construction & Maintenance of Govt. buildings;
- Undertaking Deposit Contribution works relating to different Departments of Govt. of Punjab as well as of other Local Bodies;
- Fixation of rent of Private premises requisitioned for housing Govt. offices;
- Designs, construction, maintenance and repairs of runway relating to the Aviation Department;
- Development of Parks and Gardens in the vicinity of important Public Buildings and landscaping of grounds;
- Reservation of Govt. Rest Houses and Circuit Houses;
- To permit construction of approaches on both sides of roads to private individuals, institutions, factories, petrol pumps etc;
- To evacuate the encroachments coming along the road sides; and
- All aspects of tendering process right from the pre-qualification stage to the opening of bids and its evaluation.

Wage Rate of Public Sector Building Construction Workers, Rates of Building materials, Category wise road length maintained by the public works department is given in this chapter.

# ROADS AND BUILDINGS TABLE NO. 17.1

# RATES OF BUILDING MATERIAL IN JAMMU DIVISION (Public Sector) for the year 2012-13

TATES OF BOILDING MATERIAL IN GAMMIS DIVISION (1 ubits Section) for the year 2012-15													
S.No	Name of the Block	Bricks	(Nos.) P/1000	Nos.	9	Sand (cmt)	Timbe	Cement (mt)					
	the Block	Class-i	Class-ii	Class-iii	Coarse	Medium	Fine	Deodar	Kail	(1114)			
1	Assar	10000	8000		7100.00		7000	Pertains	to Forest	9200.00			
2	Marmat	11000	9000		7200.00		7000	Divi	sion.				
3	Gundna	11000	9000		7200.00		7100						
4	Ghat	10000	8000		6100.00		5500						
5	Bhagwah	11000	9000		7200.00		7000						
6	Bhaderwah	9000	8500		1500.00		1700	38000	28000	9200			
7	Thathri				-								
8	Gandoh		10500		1500.00	1150.00	1000	55000	30000	9000			

# TABLE NO: 17.2

# Wage Rate of Public Sector Building Construction Workers in Doda District (Rs. per Day)

S.No.	Name of the			Item (Rs. Per	day)	
	Block	Mason Class-i	• • • • • • • • • • • • • • • • • • •		Carpenter Class-ii	Un-Skilled worker
1	Assar	450.00	400	500	400	250
2	Marmat	450.00	400	500	400	250
3	Gundna	450.00	400	500	400	250
4	Ghat	450.00	400	500	400	250
5	Bhagwah	450.00	400	500	400	250
6	Bhaderwah	550	400	550	400	250
7	Thathri		-			
8	Gandoh	550	450	550	450	250

Source: - S.E. PWD (R&B) Doda.

TABLE No: 17.3

Category wiser Road Length by R&B Department excluding National Highways in District Doda (in Km)

S.No.	Name of the Block	Black topped	Metalled	Shingled	Fair-Weather	Jeepable	Total
1	Assar						
2	Marmat	18.00	11.50	7.10	1.65		38.25
3	Gundna	0.50	0.23	3.77	6.50		11.00
4	Ghat	62.30	13.22	4.90	6.03		86.45
5	Bhagwah	39.245	3.65	5.28	4.72		52.895
6	Bhaderwah	18.21	18.10	39.85	20.62		96.78
7	Thathri				0.50		0.50
8	Gandoh	23.85	1	30.15	17.20	1	357.075
	Total	162.105	46.70	91.05	57.22		357.075

TABLE No: 17.4

Road length Maintained by District PWD for 2012-13 (excluding national highways)

S.No.	Name of the Block	No. of villages connected through roads	Number of villages unconnected through roads		
1	Assar	3	20		
2	Marmat	12	51		
3	Gundna	9	19		
4	Ghat	39	21		
5	Bhagwah	13	69		
6	Bhaderwah	40	61		
7	Thathri	-			
8	Gandoh	56	35		
	Total	212	276		

Source: - S.E. PWD (R&B) Doda.

TABLE No: 17.5

Road length Maintained by District PWD for 2012-13 (excluding national highways)

S.No.	Name of the Block		Road length in Kilom	eters
		Surfaced	Un-Surfaced	Total
1	Assar			
2	Marmat	34.65	5.50	40.15
3	Gundna	4.50	6.50	11.00
4	Ghat	83.05	8.28	91.33
5	Bhagwah	45.20	6.70	51.90
6	Bhaderwah	76.16	20.62	96.78
7	Thathri		0.50	0.50
8	Gandoh	54.00	17.20	71.20
	Total	297.56	65.30	362.86

Source: - S.E. PWD (R&B) Doda.

# **BANKING**



Banks are just one part of the world of financial institutions, standing alongside investment banks, insurance companies, finance companies, investment managers and other companies that profit from the creation and flow of money. As financial intermediaries, banks stand between depositors who supply capital and borrowers who demand capital. Given how much commerce and individual wealth rests on healthy banks, banks are also among the most heavily regulated businesses in the world.

# Banks perform following functions:-

### **Accept Deposits / Make Loans**

At the most basic level, what banks do is fairly simple. Banks accept deposits from customers, raise capital from investors or lenders, and then use that money to make loans, buy securities and provide other financial services to customers. These loans

-65-|BSH 2012-13

are then used by people and businesses to buy goods or expand business operations, which in turn leads to more deposited funds that make their way to banks.

#### **Provide Safety**

Banks also provide security and convenience to their customers. With banks, consumers no longer need to keep large amounts of currency on hand; transactions can be handled with checks, debit cards or credit cards, instead.

While banks do not keep gold or silver bullion as currency on hand anymore, many, if not most, banks still maintain vaults and will rent out space to customers, in the form of safe deposit boxes. This allows customers to keep precious or irreplaceable items in a secure setting and gives the bank an opportunity to earn a little extra money, without risk to its capital.

#### **Act as Payment Agents**

Banks also serve often under-appreciated roles as payment agents within a country and between nations. Not only does banks issue debit cards that allow account holders to pay for goods with the swipe of a card, they can also arrange wire transfers with other institutions. Banks essentially underwrite financial transactions by lending their reputation and credibility to the transaction; a check is basically just a promissory note between two people, but without a bank's name and information on that note, no merchant would accept it. As payment agents, banks make commercial transactions much more convenient; it is not necessary to carry around large amounts of physical currency when merchants will accept the checks, debit cards or credit cards that banks provide.

The number of banking institutions has multiplied very fast during the past decades. The financial institutions have been playing great role in mopping up savings and advancing loans for development. The role of banks has become more important as a result of their association with the SGSY, small saving securities and life insurance business have also helped to mop up considerable savings.

BANKING
Table 18.1
No. of Bank Branches, Deposits &Advances(Amt in 000s) for 2012-13.

S.No.	Name of the Bank	No. of Branches	Deposits	Advances	Advance %age of Deposits
1	State Bank of India	08	2718161	478028	17.59
2	J&K Bank Ltd.	20	6949991	1429331	20.57
3	Punjab National Bank	02	556280	54444	9.79
4	Ellaqai Dehati Bank	04	61600	29800	48.38
5	Cooperative Bank(JCCB)	06	604515	192596	31.86
6	HDFC Bank	02	35600	2700	7.58

Source: - Distt. Manager, Lead Bank Doda

# **BANKING**

#### **Table 18.2**

# BANK-WISE POSITION OF IMPLEMENTATION OF GOVT. SPONSORED SCHEMES UNDER ANNUAL CREDIT PLAN 2012-13 AS AT THE END OF Dec-2012.(AMT IN 000's)

S.No	S.No Name of the Bank		rsement : year's ng	Targ the curre year		Cases Sponsored	Case Sand	s tioned	%age of saction		Case Disb	es ursed	Total Disburs (1+6)	ements	Cases Rejected/ Returned	Cases Pending
		A/C	AMT	A/C	AMT		A/C	AMT	W.R.T SPON	W.R.T Target	A/C	AMT	A/C	AMT		
1	State Bank of India	0	0	1	300	0	0	0	0	0	0	0	0	0	0	0
2	J&K Bank Ltd.	0	0	1	300	0	0	0	0	0	0	0	0	0	0	0
3	Punjab National Bank	0	0	1	300	0	0	0	0	0	0	0	0	0	0	0
4	Ellaqai Dehati Bank	0	0	0	0	0	0	0	0	0	0	0	0	0	0	0
5	Cooperative Bank(JCCB)	0	0	0	0	0	0	0	0	0	0	0	0	0	0	0
	Total	0	0	3	900	0	0	0	0	0	0	0	0	0	0	0

Source: - Distt. Manager, Lead Bank Doda

# **INDUSTRIES AND LABOUR**



The erstwhile District Doda the is of one most backward **Districts** J&K state. The people of the District are dependent on Agriculture. The land is hilly and rain fed as such prone to drought. The per capita income of the District is the lowest in J&K. There is no Industrial development in District Doda in view of hilly terrain, poor r oad infrastructure, inadequate power supply, non centralized market, lack of entrepreneurship among educated youths of District Doda. However, in spite of above impediments some of the entrepreneurs have come forward and established units with active assistance of DIC Doda. The following units have good scope in Distric Doda.

# 1. Stone crusher and hot mixing plant.

In view of widening of national highway from Batote to Kishtwar and Bhadarwah pul Doda as also availability of raw material in the District the scope for the activity is in abundance.

#### 2. Plaster of Paris:

Due to availability of Gypsum at Assar, the sope for the said activity is sufficient.

#### 3. Fruit processing unit:

Most of the area of District Doda is fruit growing. As such there is good scope for frut processing unit i.e. Jam, juice, etc.

#### 4. Dhoop Industry:

Major portion of District Doda is covered with forest wherein production of Dhoop is in abundance. As such if Govt. allows the sco pefor the said activity is in abundance.

#### 5. Herbal processing.

Due to availability of herbs of different species in the forest of District Doda, the scope for herbal processing is abundance subject to permission from the forests department.

#### 6. Walnut processing:

Due to production of walnuts in District Doda, the scope for walnut processing is good in District Doda.

#### 7. Brick kiln:

Due to huge construction in District Doda, the scope of Brick kiln is enough.

#### 8. Honey processing unit:

The scope for the unit is good in the District in view of favorable environment for Bee keeping in the District.

#### 9. Auto workshop /service station unit:

Due to increased vehicles in the District, the scope for the above activity is good.

#### 10. Steel fabrication:

The scope for manufacture of Gates, Grills, steel furniture, steel door and windows is good In view of restriction of forest wood.

### 11. Cattle/Poultry feed.

Due to increased cattle/poultry farming in the District the demand for cattle /poulty feed is good.

# 12. Wooden furniture:

The scope for wooden furniture is good in view of availability of raw material.

# 15. Ice /Ice candy.

The scope for the said activity is enough in the District . However; the unit is seasonal in nature.

# 16. Computerized Data processing:

In view of computerization in all public/private offices the scope for the activity is good.

Data on the number of handicraft industrial societies with membership, estimated craft wise production and employment of handicraft industry, craft wise number of handicrafts training centers and trainees trained are tabulated in the tables of the chapter.

# DISTRICT INDUSTRIES CENTRE DODA

**Table No. 19.1** 

# Statement showing number of SSI units registered with DIC Doda during the year 2012-13

S.No.	Name of the Block	No. of SSI Units registered	<b>Employment Generation</b>
1	Assar	00	00
2	Marmat	00	00
3	Ghat	02	03
4	Gundna	00	00
5	Bhagwah	00	00
6	Bhaderwah	03	09
7	Gandoh	01	05
8	Thathri	03	29
	Total	09	46

# **TABLE NO. 19.2**

# Industrial Estates PMEGP cases sponsored, sanctioned and disbursement

S.No.	Name of the Block	Total No. of cases sponsored	Total No. of cases sanctioned by banks	Total No. of cases disbursed	Employment generated
1	Assar	-	00	00	00
2	Marmat	-	00	00	00
3	Ghat	-	01 backlog	03	09
4	Gundna	-	00	00	00
5	Bhagwah	-	00	02	06
6	Bhaderwah	-	01 backlog	08	27
7	Gandoh	-	00	06	18
8	Thathri	-	01 backlog	00	00
	Total	-	03 backlog pending In the banks sanctioned in the year 2012-13	19 backlog sanctioned cases distributed in the year 2012-13	60

**Source: - General Manager DIC Doda** 

# DISTRICT INDUSTRIES CENTRE DODA TABLE NO. 19.3 Industrial Estates

# Bankwise No. of cases sponsored, sanctioned, amount of margin money sanctioned and employment generated

S.No.	Name of the Bank	Total No. of cases sponsored	Total No. of cases sanctioned by banks	Amount of margin money sanctioned	No. of cases disbursed	Amount of Margin Money Disbursed	Employment generated
1	J&K Bank	-	-	-	07 backlog	707658/-	25
2	State Bank of India	-	-	-	01backlog	52500/-	03
3	Punjab National Bank	-	-	-	-	-	-
4	Ellaqai Dehati Bank	-	-	-	-	-	-
5	JCC	-	03 backlog	3.50	11 backlog	1187500/-	32
	Total	-	03 backlog pending In the banks sanctioned in the year 2012-13	3.50	19 backlog sanctioned cases distributed in the year 2012-13	1947658/-	60

Source: GM, DIC Doda

# **KHADI AND VILLAGE INDUSTRIES**

**Table No: - 19.4** 

# Registered Khadi and Village units (under PMEGP) for 2012-13.

S.No.	Name of				Ser	vices								Te	xtiles				
	the block	Units	Prod.	Sales	En	nployr	nent	W	ages la	ics.	Units	Prod.	Sales	En	nployn	nent	W	ages la	ics.
		financed	Lacs.	lacs.		Nos.					financed	Lacs.	lacs.		Nos.				
					F.T	P.T	Total	F.T	P.T	Total				F.T	P.T	Total	F.T	P.T	Total
1	Assar	-	-	-	-	-	-	-	-	-	-	-	-	-	-	-	-	-	-
2	Marmat	-	-	-	-	-	-	-	-	-	-	-	-	-	-	-	-	-	-
3	Bhagwah	3	2.66	3	5	4	9	0.20	0.15	0.35	1	0.63	0.66	2	1	3	0.02	0.01	0.03
4	Doda	2	2.39	2.69	5	6	11	0.18	0.12	0.30	4	1.90	2.22	6	5	11	0.21	0.11	0.32
5	Gundna	-	-	-	-	-	-	-	-	-	-	-	-	-	-	-	-	-	-
6	Bhadarwah	1	1.25	1.57	3	3	6	0.19	0.14	0.33	-	-	-	-	-	-	-	-	-
7	Gandoh	-	-	-	-	-	-	-	-	-	-	-	-	-	-	-	-	-	-
8	Thathri	-	-	-	-	-	-	-	-	-	1	0.30	0.39	2	1	3	0.05	0.04	0.09
	Total	6	6.30	7.26	13	13	26	0.57	0.41	0.98	6	2.83	3.27	10	7	17	0.28	0.16	0.44

Source: Asstt. Executive Officer, Khadi & Village Industries Board Doda

Table No. 19.5
Registered Khadi & Village Industrial Units (UNDER PMEGP) 2012-13

						-Based									(Indus				
S.No.	Name of	Units	Prod.	Sales	Empl	loymer	nt Nos	W	ages la	ics.	Units	Prod	Sale	Emp	loymer	nt Nos.	W	ages la	acs.
	the block	finance	Lacs.	lacs.							financ		S						
		d			F.T	P.T	Total	F.T.	P.T.	Total	ed	Lacs	lacs.	F.T	P.T	Total	F.T.	P.T.	Total
1	Assar	-	-	-	-	-	-	-	-	-	-	-	-	-	-	-	-	-	-
2	Marmat	-	-	-	-	-	-	-	-	-	-	-	-	-	-	-	-	-	-
3	Bhagwah	-	-	-	-	-	-	-	1	-	-	-	-	-	-	-	-	-	-
4	Doda	-	-	-	-	-	-	-	•	•	1	1.16	1.36	2	1	3	0.12	0.08	0.20
5	Gundna	-	-	-	-	-	-	-	•	•	-	-	-	-	-	-	-	-	-
6	Bhaderwah	2	1.84	2.02	4	4	8	0.12	0.06	0.18	-	-	-	-	-	-	-	-	-
7	Gandoh																		
8	Thathri	1	54.81	61.88	4	4	8	5	2.07	7.07	1	3.82	4.20	4	3	7	0.25	0.13	0.38
	Total	3	56.65	63.90	8	8	16	5.21	2.13	7.25	2	4.98	5.56	6	4	10	0.37	21	0.58

Source: Asstt. Executive Officer, Khadi & Village Industries Board Doda

# **KHADI AND VILLAGE INDUSTRIES**

#### **Table No. 19.6**

# Registered Khadi & Village Industrial Units (UNDER PMEGP)

2012-13

S.No.			Agro	Based	Black	smith	Tex	tile	Service		
	the Block	G	L	G	L	G	L	G	L	G	L
1	Assar	-	-	-	-	-	-	-	-	-	-
2	Marmat	-	-	-	-	-	-	-	-	-	-
3	Bhagwah	-	-	-	-	-	-	0.525	1.50	1.70	7.00
4	Doda	-	-	-	-	-	-	1.75	5.00	2.45	7.00
5	Gundna	-	-	-	-	-	-	-	-	-	-
6	Bhadarwah	-	-	1.20	4.00	-	-	-	-	1.75	5.00
7	Gandoh	-	-	-	-	-	-	-	-	-	-
8	Thathri	3.5	10.00	-	-	3.5	10.00	0.35	1.00	-	-
	Total	3.5	10.00	1.20	4.00	3.5	10.00	2.625	7.50	5.90	17.00

Source: Asstt. Executive Officer, Khadi & Village Industries Board Doda

# HANDICRAFT DEPARTMENT

**Table No. 19.7** 

# **Block wise No. of Training Centers and Trainees trained (2012-13)**

S.No	Name of the	Crev	val	Stapp	ole	Sozni		Phooli	kari	Chamb	oa	Carp	et	LCL		Total	
	block	С	TT	С	TT	С	TT	С	TT	С	TT	С	TT	С	TT	С	TT
1	Doda(Ghat)	1	25	2	50	-	-	-	-	-	-	-	-	1	18	4	93
2	Bhagwah	-	-	-	-	1	25	-	-	-	-	-	-	-	-	1	25
3	Gundna	-	-	-	-	•	-	-	-	-	-	1	21	-	-	1	21
4	Bhaderwah	3	65	-	-	1	25	1	25	-	•	•	•	•	-	5	115
5	Thathri	1	23	-	-	•	-	-	-	1	25	•	•	•	-	2	48
6	Gandoh	1	23	-	-	•	-	-	-	-	•	•	•	•	-	1	23
7	Assar	NA	NA	NA	NA	NA	NA	NA	NA	NA	NA	NA	NA	NA	NA	NA	NA
8	Marmat	NA	NA	NA	NA	NA	NA	NA	NA	NA	NA	NA	NA	NA	NA	NA	NA
	G.Total	6	136	2	50	2	50	1	25	1	25	1	21	1	18	14	325

**Table No. 19.8** 

# CRAFTWISECONSUMPTIONOFRAW-MATERIALINHANDICRAFTSTRG.CENTERSOFDODADISTT. (2012-13)

S. No	Name of the Activity	Consumption of Raw-Material(in Rs)	Value of Out-put	Gross value added.
1	Crewal	21562	21562	21562
2	Stapple	-	-	-
3	Sozni	4181	4181	4184
4	Phoolkari	-	-	-
5	Chamba	-	-	-
6	Carpet	-	-	-
7	Leath-cum-Lacquer	-	-	-

**Source: Assistant Director Handicrafts, Doda** 

# **EMPLOYMENT AND COUNCILING CENTRE**



One of the basic objectives of the National Employment Service is to promote placement activity by acting as a match making agency between the Job seekers as well as the employers. For the purpose Employment and counciling center registers the names of the potential job- seekers and also sponsor their names to different employers against the notified vacancies. This activity is being regulated by enforcement of the compulsory Notification of Vacancies Act, 1959 and the (C.N.V Rules - 1960) framed there under.

Objective of Employment and counciling center: -

- Helping Employers and unemployed to contact each other, so that employers can get suitable employees and persons needing employment. This work is done by the Registration/vacancy section of the employment and counciling center.
- To provide vocational guidance to the school/college students to the unemployed persons and to
  motivate and guide unemployed persons for self employment, this work is done by the vocational
  guidance section of the employment and counciling center.
- To collect the information of employers (both private and public sector) of district and about the number of employees working under them in accordance with the employment and counciling center compulsory notification of vacancies act 1959.
- To provide unemployment allowance to educated unemployment persons (Matric and above)
   registered with Employment and counciling center continuously for more than three years.
- To help the persons to get employment abroad through overseas employment web site.

The number of Employment and counciling center and number of job seekers on the registers, number of registration made and number of placements made are shown in this chapter.

Table No. 20.1
Registrations and placements made by the Employment Exchange for 2012-13

S.No.	Name of the block	Employment and counciling center (No's)	Registration made	Placements made	Strength on live register as on last day of the year
1	Assar	0	38	-	487
2	Marmat	0	29	-	509
3	Bhagwah	0	39	-	539
4	Doda	01	89	-	583
5	Gundana	0	39	-	329
6	Thathri	0	59	-	535
7	Gandoh	0	59	-	483
8	Bhadarwah	0	154	-	611
Т	otal :	01	504	-	4081

Table No. 20.2

Qualification-wise number of persons on live register number as on last day of the year.2012-13

S.No	Name of	Illiterate		Matric &	Graduates	Post-	Medicine	Degree	Diploma	ITI	Skilled	Total
3.140	The block	illiterate	Matric	above	Graduates	Graduates	Wedicine	Eng.	Eng.	Trained	(other than ITI)	on live register
1	Assar	-	47	311	122	14	-	00	02	04	-	500
2	Marmat	-	41	308	120	13	-	00	01	05	-	488
3	Bhagwah	-	43	312	117	12	-	00	02	06	-	492
4	Doda	-	65	315	125	19	-	03	06	07	-	540
5	Gundana	-	41	300	117	12	-	00	01	04	-	475
6	Thathri	-	51	309	120	18	-	01	05	06	-	510
7	Gandoh	-	57	307	121	17	-	01	05	05	-	513
8	Bhaderwah	-	75	318	128	20	-	05	08	09	-	563
	Total :		420	2480	970	125	-	10	30	46		-

Source: - Dy. Director Employment Doda.

### **EMPLOYMENT**

# **Table No. 20.3**

# **Employment in State Government Offices in the District 2012-13**

S.No.	Name of	Cases	Loans San	ctioned	Loans Dis	sbursed
	the block	Sponsored	No. of cases	Amount	No. of cases	Amount
1	Assar	28	20	58.817	20	49.793
2	Marmat	26	14	44.011	14	34.819
3	Bhagwah	74	56	173.789	56	137.627
4	Doda	198	103	307.103	102	240.881
5	Gundana	01	00	0.00	00	0.00
6	Thathri	166	92	211.380	92	151.760
7	Gandoh	138	56	118.760	55	108.900
8	Bhadarwah	241	132	289.513	126	222.130
•	Total :	872	473	1203.373	468	945.91

**Source: - Dy. Director Employment Doda.** 

# **TRADE AND COMMERCE**



This chapter gives data on the shops and commercial establishments, cinemas and theatres, hotels and restaurants and employment therein, activity wise revenue generated and activity wise expenditure.

#### **TRADE & COMMERCE**

#### **Table No. 21.1**

# No. of shops and Commercial Establishments and Employment 2012-13

S.No Name of the Commercial Establishment **Hotel & Restaurant** Total Shops **Block** Emp. Emp. Emp. Emp. No. No. No. No. Assar 1 Marmat 2 3 Bhagwah Doda 4 1234 243 144 373 224 224 1602 840 5 Gundana Bhaderwah 835 132 87 144 104 1071 380 6 149 7 Gandoh 8 Thathri

Source: - Assistant Labour Commissioner Doda.

231

2069

375

517

373

2673

328

1220

Total

### **TRADE & COMMERCE**

# **Table No. 21.2**

# Ownerships of shops and Employment there in Doda District.

# 2012-13

S.No.	Name of the Block	Shops run by owners Independently	Others	Total	Shops owners	Persons employed
1	Assar	-	-	-	-	-
2	Marmat	-	-	-	-	-
3	Bhagwah	-	-	-	-	-
4	Doda	1234	368	1602	1234	840
5	Gundana	-	-	-	-	-
6	Bhaderwah	835	236	1071	835	350
7	Gandoh	-	-	-	-	-
8	Thathri	-	-	-	-	-
	Total	2069	604	2673	2069	1220

**Source: - Assistant Labour Commissioner Doda.** 

# **URBAN DEVELOPMENT**

**Table No. 21.3** 

# WARD WISE POPULATIONyear 2012-13

Ward No.	Doda	Bhaderwah
1	1143	932
2	2657	1138
3	1308	514
4	1417	1000
5	2217	889
6	2278	594
7	751	535
8	1065	1220
9	894	1182
10	829	494
11	1377	1242
12	959	636
13	4710	708
Total	21605	11084

**Source: - Project Officer Urban Dev. Agency Doda.** 

# ACTIVITY WISE REVENUE GENERATED Table No. 21.4for the Year 2012-13

S.No	Doda		BHADERWAH	
1	Source OF Income	Income(Rs)	Source of Income	Income(Rs)
2	Adda Lorry	10,25,000/-	Adda Lorry	5,01,100/-
3	Slaughter House	1100/-	Slaughter House	26,000/-
4	Mule Adda	3150/-	Mule Adda	15,000/-
5	Rent of Shops	4,54,280/-	Rent of Shops	36,500/-
6	Thara Tax/	36,600/-	Thara Tax/	-
	Moving Rehari		Moving Rehari	
7	Misc fee	10,350/-	Any Other(auction)	-
8	Building Fee	1,59,866/-	Auction of office building material	20,000/-
9	License fee	80,470/-	License fee	97,300/-
10	Cattle Pond Contract	•	Tipper Charges	1,000/-
11	Clearance Tax	22,400/-	Tower Fee	1,20,000/-
12	Premium of Shops	20,000/-	Adv. charges	1,800/-
13	Compound Fee/Fine	32,350/-	Hoarding fee	3,600/-
14	Interest From Bank	3,34,628/-	Registration Fee(B&D)	15,200/-
15	Recovery of Outstanding Arrears	16,000/-	Compound fee	13,550/-
16	Organic Manual Income	23,690/-	Building Fee	1,47,834/-
17	Compensation of Shops at Pul Doda	· <u>-</u>	Sanitation Tax	3,90,060/-
18	Holding/Kiosks Board Contract	-	Bank Interest	2,40,339/-
19	Sanitation tax	2,05,450/-	Recovery of IHSDP	30,000/-
20	Registration of Births and deaths	12,400/-	Organic Manure (Vermicompost)	37,420/-
21	Auction of B/D Stock	-	Copying fee	415/-

	Material			
22	Town Hall Fees	53,000/-	Pay arrear	4,50,000/-
23	Installation of Tower fees.	5,00,000/-	Salary	1,00,00,000/-
	Total-1	29,90,734/-	Grant-in-aid	15,00,000/-
II			6 <sup>th</sup> pay commision	14,50,000/-
1	Dharat Share	1,01,96,000/-		
2	Grant in aid (Devolution Grant)	19,54,700/-	Heiring charges	1,500/-
3	Census Grant received from DDC Doda	2,27,200/-	Normal grant works	1,04,400/-
4	D.A.Grant	-	BRGF	28,06,400/-
5	Other grant for purchase of high mast light	-	I.D.M.T High Mast Lights & CFL	15,10,890/-
6	Cash in Lieu(Leave salary)	10,16,960/-	Clearance of Snow Fall	-
7	6 <sup>th</sup> pay Arrear	38,685/-	U.D.S	10,00,000/-
8	Time bound Arrear	-	IHSDP	1,22,28,000/-
	Total-II	1,34,33,545/-	Honorarium for Enumerators	1,00,400/-
III 1	I.D.S.M.T Grant.	169/-	Contingency for census	50,000/-
2	I.D.M.T Grant.	8932/-	Total	3,28,98,708/-
3	N.S.D.P Grant	473/-		
4	12 <sup>th</sup> Finance Commission Grant	4193/-		
5	Urban Dev. Grant	11,20,964/-		
6	Other Grant Road Cutting from Telephone Deptt.	1,07,547/-		
7	CDS/MLA Grant	40,000/-		
8	BRGF Grant	25,56,400/-		

	Total-III	38,38,678/-	
IV	Festival Advance	-	
1			
2	Scooter Advance	-	
3	Other Advance/Pay	-	
	Recovery.		
	Total-IV	-	
	G.Total	2,02,62,957/-	

Source: -EO, Municipal Committee, Doda, Bhaderwah

# ACTIVITY WISE EXPENDITURE Table No. 21.5(2012-13)


S.No	Doda		Bhaderwah	
	Item	Expenditure	Item	Expenditure
1	Pay Establishment	38,87,769/-	Salary And Wages	1,20,73,198/-
2	D.A	32,57,916/-	Honorarium	1,06,400/-
3	C.A	1,27,050/-	6 <sup>th</sup> Pay arrear	8,19,649/-
4	M.A	1,35,600/-	DA arrear	2,20,172/-
5	House rent allowance	4,97,112/-	Telephone Charges	20,895/-
6	Personal pay	1,000/-	POL	3,75,281/-
7	Death & birth allowance	500/-	Repair Of Tipper 3772	18,147/-
8	Wages of daily wagers.	24,20,750/-	Repair Of transformer	16,300/-
9	G.P.F deposited into try	10,07,000/-	Repair Of tractor	1,150/-
10	Income tax of Employees	74,461/-	Office Expenditure	1,36,352/-
11	D.A Arrear	2,62,650/-	T.A	1,26,967/-
12	Pay Arrear/Increment Arrear	3,35,554/-	Printing Charges	41,482/-
13	Time bound Arrear	28,067/-	Bank Charges	146/-
14	Cash in Lieu Salary	10,16,960/-	Stationery	37,873/-
15	6 <sup>th</sup> Pay Arrear	1,18,748/-	Rent of office building	1,23,000/-
16	Festival Advance	•	Work Normal	1,33,338/-
17	Medical Reimbursement	-	CFL light	19,10,102/-
18	Census charges	2,26,900/-	Income Tax	28,211/-
	Total-I	1,34,18,037/-	Payment Of High Mast Lights	8,40,286/-
II			(UDS) Urban Development	8,62,600/-
1	Traveling Allowance	1,13,369/-	Sector	
	Total-II	1,13,369/-	Devaluation	87,553/-
<b>III</b> 1	Street Light Charges	13,89,796/-	Service Stamps	3,200/-
2	Tools & Plants	1,67,428/-	Gas refill	17,974/-
3	Disinfectants	1,99,282/-	Electric Goods	19,650/-

4	Contingents	61,561/-	Heiring charges	43,400/-
5	Stationery & Printing	21,856/-	Refreshment for census staff	600/-
6	Postage & Telegram	3,000/-	Disinfectants	4,60,867/-
7	Litigation	16,500/-	Sale Tax	1,32,237/-
8	PSP/New Connections	920/-	BRGF Works	1,58,703/-
9	Sampling	-	Purchase of cowdung	20,200/-
10	Advertisements	21,975/-	Repair of siren shed	3,400/-
11	Newspaper	5,840/-	Purchase of empty bag for Vermicompost	34,440/-
12	Uniform of Class IV	-	Repair of Auto 3770	16,430/-
13	Republic Day Charges	1,500/-	Contribution of 15 <sup>th</sup> August &26 <sup>th</sup> jan.	8,900/-
14	Telephone	21,450/-	Digital camera	18,320/-
15	Removal of refuels/ POL for Tipper/Tractor	4,43,823/-	Labour Charges	4,62,000/-
16	Furniture	13,943/-	Reimbursement	3,602/-
17	Repair of Computer/ Photostat.	11,840/-	IHSDP Scheme	89,54,600/-
	Total-III	23,80,714/-	Litigation charges	17,000/-
IV 1	Normal Grant	10,10,601/-	DRP of community hall	25,000/-
2	Purchase of Photostat/Fax Machine out of Devotional fund.	•	Repair of tipper 1668	10,720/-
3	Purchase/Repairof high mast light out of Devotional fund.	-	Bag Closure	-
4	Devotional Grant for execution of Work	5,24,783/-	Designing of Slaughter house	-
5	I.D.S.M.T Grant.	-	House numbering plates	-

6	I.D.M.T Grant.	-	Purchase of furniture	18,000/-
7	N.S.D.P Grant	-	Tools and Plants	1,03,690/-
8	12 <sup>th</sup> Finance Commission	-	Purchase of computer	15,000/-
	Grant			
9	Urban Dev. Grant	14,31,995/-	(Stryehine) dog poison	-
10	Cess Tax.	1,05,986/-	Sampling charges	-
11	CDS/MLA Grant	88,490/-	Notice Board PSG	-
12	BRGF Grant	16,27,478/-	Toner	-
13	Sale Tax	5,23,181/-	Cess deduction	12,594/-
14	Income Tax	1,11,837/-	Grant in aid works	90,055/-
	Total-IV	54,24,351/-	Pedestrial	-
	G.Total	2,13,36,471/-	Repair of Dumper placer	-
			Income tax of employees	-
			Clearance of snow	-
			Total	2,86,29,684/-

Source: -EO, Municipal Committee, Doda, Bhaderwah

# **EDUCATION**



In 1970, the state government of Jammu and Kashmir established its own education board and university. Jammu and Kashmir follows the 10+2 pattern for education of children. This is handled by Jammu and Kashmir State Board of School Education (abbreviated as JKBOSE).

District Doda too follows same pattern (i.e JKBOSE) of Education. Education in the district too is divided into primary, middle, high secondary, college and university level. Private and public schools are recognised by the board to impart education to students. Board examinations are conducted for students in class VIII, X and XII. In addition, there are Kendriya Vidyalayas (run by the Government of India) and Indian Army schools that impart secondary school education. These schools follow the Central Board of Secondary Education (CBSE) pattern.

Considerable progress has been made in establishment of primary educational institutions throughout the District especially in the rural areas. Besides, mobile education institutions have been provided for nomadic population of Gujjars and Bakerwals. The enrolment has gone up considerably. Information on the number of institutions, students and teachers is given in this chapter.

EDUCATION
Table No. 22.1
Institutions, Teachers and Students in Doda District in Primary Schools 2012-13

S .No.	Name of the Zone			No. of Inst	itutions					Students	on roll		
			Govt.			Private			Govt.			Private	
		Boys	Girls	Total	Boys	Girls	Total	Boys	Girls	Total	Boys	Girls	Total
1	Assar	76	06	82	13	-	13	1016	1006	2022	204	153	357
2	Ghat	1493	1528	3021	728	452	1180	1493	1528	3021	728	452	1180
3	Bhalla	31	11	42	10	-	10	328	409	737	62	106	168
4	Gundna	60	2	62	11	-	11	533	581	1114	365	328	693
5	Bhatyas	48	-	48	9	-	9	738	808	1546	86	88	174
6	Bhagwah	107	-	107	8	-	8	1770	1841	3611	180	100	280
7	Bhallesa	98	06	104	9	-	9	1808	1775	3583	285	155	440
8	Thathri	60	5	65	9	-	9	448	531	979	203	134	337
9	Doda	50	10	60	10	-	10	541	565	1106	402	306	708
10	Bhaderwah	NA	NA	NA	NA	NA	NA	NA	NA	NA	NA	NA	NA
	Total	2023	1568	3591	807	452	1259	8675	9044	17719	2515	1822	4337

S.No.	Name of Zone			No.	of Teachers			
			Govt.			Private		
		Male	Female	Total	Male	Female	Total	
1	Assar	15	5	20	36	19	55	
2	Ghat	100	80	180	75	25	100	
3	Bhalla	26	15	41	18	12	30	
4	Gundna	83	31	114	40	15	55	
5	Bhatyas	76	23	99	36	9	45	
6	Bhagwah	264	68	332	20	20	40	
7	Bhallesa	161	57	218	22	06	28	
8	Thathri	73	60	133	40	35	75	
9	Doda	70	48	118	20	33	53	
10	Bhaderwah	NA	NA	NA	NA	NA	NA	
	Total	868	387	1255	307	174	481	

## INSTITUTIONS, TEACHERS AND STUDENTS IN DODA DISTRICT IN MIDDLE SCHOOLS TABLE 22.2 (2012-13)

						DLL 22.2 (2)							
S.No.	Name of the			No. of In	stitutions					Students	on roll		
	Zone		Govt.			Private			Govt.			Private	
		Boys	Girls	Total	Boys	Girls	Total	Boys	Girls	Total	Boys	Girls	Total
1	Assar	40	06	44	07	0	07	1461	1390	2851	317	248	565
2	Ghat	704	676	1380	160	114	274	704	676	1380	160	114	274
3	Bhalla	24	5	29	6	0	6	700	787	1487	771	416	1187
4	Gundna	43	5	48	0	0	0	1422	1427	2849	0	0	0
5	Bhatyas	66	11	77	2	0	2	3092	3106	6198	36	20	56
6	Bhagwah	39	11	60	3	0	3	2737	2633	5370	156	150	306
7	Bhallesa	19	7	26	5	-	5	1343	1241	2584	780	490	1270
8	Thathri	29	12	41	8	-	8	998	1064	2062	436	290	726
9	Doda	20	17	37	09	0	09	973	1220	2363	721	580	1301
10	Bhaderwah	NA	NA	NA	NA	NA	NA	NA	NA	NA	NA	NA	NA
	Total	984	750	1742	200	114	314	13430	13544	27144	3377	2308	5685

S.No.	Name of the Zone			No. of To	eachers				
			Govt.		Private				
		Male	Female	Total	Male	Female	Total		
1	Assar	91	17	108	29	28	57		
2	Ghat	80	67	147	25	12	37		
3	Bhalla	76	36	112	27	15	42		
4	Gundna	162	56	218	0	0	0		
5	Bhatyas	208	64	272	10	5	15		
6	Bhagwah	202	46	248	20	15	35		
7	Bhallesa	88	22	110	42	11	53		
8	Thathri	130	63	193	28	25	53		
9	Doda	97	103	200	21	35	56		
10	Bhaderwah	NA	NA	NA	NA	NA	NA		
	Total	1134	474	1608	202	146	348		

## INSTITUTIONS, TEACHERS AND STUDENTS IN DODA DISTRICT IN HIGH SCHOOLS Table 22.3(2012-13)

S.No.	Name of the			No. of Ins	titutions					Student	s on roll		
	Zone		Govt.			Private			Govt.			Privat	е
		Boys	Girls	Total	Boys	Girls	Total	Boys	Girls	Total	Boys	Girls	Total
1	Assar	12	0	12	2	0	2	1138	1001	2139	287	213	500
2	Ghat	454	391	845	7	7	14	454	391	845	7	7	14
3	Bhalla	5	1	6	2	0	2	427	428	855	296	191	487
4	Gundna	4	0	4	0	0	0	294	280	574	0	0	0
5	Bhatyas	20	03	20	1	0	1	961	713	1674	0	0	0
6	Bhagwah	10	-	10	-	-	-	1129	1041	2170	-	-	-
7	Bhallesa	10	2	12	-	-	-	1104	998	2102	-	-	-
8	Thathri	9	-	9	5	-	5	454	359	813	960	575	1535
9	Doda	4	3	7	4	0	4	408	357	765	1532	1264	2796
10	Bhaderwah	NA	NA	NA	NA	NA	NA	NA	NA	NA	NA	NA	NA
	Total	528	400	925	21	7	28	6369	5568	11937	3082	2250	5532

S.No.	Name of the Zone			No. of T	eachers				
			Govt.		Private				
		Male	Female	Total	Male	Female	Total		
1	Assar	51	27	68	17	19	36		
2	Ghat	21	14	35	0	0	0		
3	Bhalla	40	28	68	13	18	31		
4	Gundna	12	2	14	0	0	0		
5	Bhatyas	55	9	64	15	5	20		
6	Bhagwah	48	16	64	-	-	-		
7	Bhallesa	60	9	69	-	-	-		
8	Thathri	45	27	72	52	30	82		
9	Doda	38	24	62	31	93	124		
10	Bhaderwah	NA	NA	NA	NA	NA	NA		
	Total	370	156	516	128	165	293		

## INSTITUTIONS, TEACHERS AND STUDENTS IN DODA DISTRICT IN HIGHER SECONDARY SCHOOLS Table 22.4(2012-13)

S.No	Name of the			No. of In	stitutions		.(20:2 :0)	Students on roll						
	Zone		Govt.			Private			Govt.			Private		
		Boys	Girls	Total	Boys	Girls	Total	Boys	Girls	Total	Boys	Girls	Total	
1	Assar	3	0	3	0	0	0	746	625	1371	0	0	0	
2	Ghat	253	136	389	0	0	0	0	0	0	0	0	0	
3	Bhalla	3	0	3	0	0	0	337	355	692	0	0	0	
4	Gundna	3	0	3	0	0	0	550	470	1020	0	0	0	
5	Bhatyas	4	0	4	0	0	0	519	293	812	0	0	0	
6	Bhagwah	4	-	4	-	-	-	1034	664	1698	-	-	-	
7	Bhallesa	5	1	6	-	-	-	1112	900	2012	-	-	-	
8	Thathri	4	1	5	-	-	-	674	830	1504	-	-	-	
9	Doda	2	1	3	3	0	3	559	421	980	1005	664	1669	
10	Bhaderwah	NA	NA	NA	NA	NA	NA	NA	NA	NA	NA	NA	NA	
	Total	281	139	420	3	0	3	5531	4558	10089	1005	664	1669	

S.No.	Name of the Zone			No. o	of Teachers		
			Govt.			Private	
		Male	Female	Total	Male	Female	Total
1	Assar	10	04	14	0	0	0
2	Ghat	13	10	23	0	0	0
3	Bhalla	28	15	43	0	0	0
4	Gundna	10	4	14	0	0	0
5	Bhatyas	29	4	33	0	0	0
6	Bhagwah	45	12	57	-	-	-
7	Bhallesa	82	6	88	-	-	-
8	Thathri	48	16	64	-	-	-
9	Doda	30	42	72	32	26	58
10	Bhaderwah	NA	NA	NA	NA	NA	NA
	Total	295	113	408	32	26	58

## STAGE-WISE ENROLLMENT IN GENERAL UP TO HIGHER SECONDARY LEVEL Table 22.5 (2012-13)

S.No.	Name of			Primary St	tage(I to IV)					Middle Sta	ge(VI to VIII	)	
	Zone		Govt.			Private			Govt.			Private	
		Boys	Girls	Total	Boys	Girls	Total	Boys	Girls	Total	Boys	Girls	Total
1	Assar	2002	1955	3957	595	472	1067	1069	985	2054	147	107	254
2	Ghat	1493	1528	3021	728	452	1180	1493	1528	3021	728	452	1180
3	Bhalla	764	913	1677	479	326	805	508	535	1043	348	190	538
4	Gundna	533	581	1114	365	328	693	1422	1427	2839	0	0	0
5	Bhatyas	3092	3106	6198	0	0	0	0	0	0	0	0	0
6	Bhagwah	1770	1841	3611	180	100	280	2737	2633	5370	156	150	306
7	Bhallesa	2867	2621	5488	460	312	772	1367	1324	2691	218	107	325
8	Thathri	1070	1228	2298	1034	672	1706	612	663	1275	427	250	677
9	Doda	1197	1188	2385	1030	933	1965	927	922	1849	712	563	1275
10	Bhaderwah	NA	NA	NA	NA	NA	NA	NA	NA	NA	NA	NA	NA
	Total	14788	14961	29749	4871	3595	8468	10135	10017	20142	2736	1819	4555

S.No.	Name of the Zone		ŀ	ligh Schoo	I Stage(IX to	X)		Higher Secondary Stage(X to XII)						
	Zone		Govt.			Private			Govt.		Private			
		Boys	Girls	Total	Boys	Girls	Total	Boys	Girls	Total	Boys	Girls	Total	
1	Assar	793	740	1533	76	456	121	499	345	844	0	0	0	
2	Ghat	454	391	845	7	7	14	353	136	489	0	0	0	
3	Bhalla	364	575	739	180	116	296	157	157	314	0	0	0	
4	Gundna	294	280	574	0	0	0	550	470	1020	0	0	0	
5	Bhatyas	961	713	1674	0	0	0	519	293	812	0	0	0	
6	Bhagwah	1129	1041	2170	-	-	-	1034	664	1698	-	-	-	
7	Bhallesa	862	748	1610	-	-	-	321	200	521	-	-	-	
8	Thathri	484	504	988	138	77	215	408	389	797	-	-	-	
9	Doda	591	480	1071	365	232	597	471	311	782	135	74	209	
10	Bhaderwah	NA	NA	NA	NA	NA	NA	NA	NA	NA	NA	NA	NA	
	Total	5932	5472	11204	766	888	1243	4312	2965	7277	135	74	209	

## EXAMINATION RESULTS 8<sup>th</sup> Class

#### Table 22.6 for 2012-13

S.No.	Name of the			No. of Stude	nts appear	ed			ı	No. of Stude	nts Passed		
	Zone		Govt.			Private			Govt.			Private	
		Boys	Girls	Total	Boys	Girls	Total	Boys	Girls	Total	Boys	Girls	Total
1	Assar	400	393	793	94	40	134	370	381	751	94	40	134
2	Ghat	263	289	552	50	37	87	255	282	537	50	37	87
3	Bhalla	199	199	398	86	31	117	185	188	373	80	28	108
4	Gundna	NA	NA	NA	NA	NA	NA	NA	NA	NA	NA	NA	NA
5	Bhatyas	522	449	971	69	19	88	518	441	959	69	17	86
6	Bhagwah	290	215	505	23	21	44	280	200	480	23	21	44
7	Bhallesa	670	386	1056	95	40	145	625	360	985	95	40	145
8	Thathri	253	309	562	104	65	169	248	306	554	104	65	169
9	Doda	307	273	580	269	200	469	289	255	544	264	197	461
10	Bhaderwah	NA	NA	NA	NA	NA	NA	NA	NA	NA	NA	NA	NA
	Total	2904	2513	5417	790	453	1253	2770	2413	5183	779	445	1234

S.No.	Name of the Zone			Pass% a	age		
			Govt.			Private	
		Boys	Girls	Total	Boys	Girls	Total
1	Assar	92.5%	96%	94%	100%	100%	100%
2	Ghat	96%	97%	97%	0	0	0
3	Bhalla	93%	94%	94%	93%	90%	92%
4	Gundna	NA	NA	NA	NA	NA	NA
5	Bhatyas	99%	98.20%	98%	100%	89.47%	97.72%
6	Bhagwah	96.55%	93.23%	95.05%	100%	100%	100%
7	Bhallesa	93%	93%	93%	100%	100%	100%
8	Thathri	98%	99%	98%	100%	100%	100%
9	Doda	94%	93%	93.79%	98%	98.5%	98.29%
10	Bhaderwah	NA	NA	NA	NA	NA	NA
	Total	95.26%	95%	95%	86%	85%	86%

#### EXAMINATION RESULTS 10<sup>th</sup> Class Table 22.7 for 2012-13

S.No.	Name of the Zone	1	No. of Stude	ents appeared	k				No. of Stu	udents Passe	d		
	Zone		Govt.			Private			Govt.		Private		
		Boys	Girls	Total	Boys	Girls	Total	Boys	Girls	Total	Boys	Girls	Total
1	Assar	161	136	297	31	25	56	78	69	147	25	23	48
2	Ghat	131	110	241	0	0	0	71	42	113	0	0	0
3	Bhalla	147	145	292	49	27	76	85	75	160	35	15	50
4	Gundna	NA	NA	NA	NA	NA	NA	NA	NA	NA	NA	NA	NA
5	Bhatyas	243	181	424	0	0	0	81	52	133	0	0	0
6	Bhagwah	372	298	670	-	-	-	154	137	291	-	-	-
7	Bhallesa	172	124	296	-	-	-	97	65	162	-	-	-
8	Thathri	215	167	382	69	30	99	72	51	123	59	25	84
9	Doda	NA	NA	NA	NA	NA	NA	NA	NA	NA	NA	NA	NA
10	Bhaderwah	NA	NA	NA	NA	NA	NA	NA	NA	NA	NA	NA	NA
	Total	1441	1161	2606	149	82	231	638	491	1129	119	63	182

S.No.	Name of the Zone			Pass'	% age		
			Govt.			Private	
		Boys	Girls	Total	Boys	Girls	Total
1	Assar	47%	47%	47%	81%	92%	85%
2	Ghat	54%	38%	46%	0	0	0
3	Bhalla	58%	52%	55%	71%	56%	66%
4	Gundna	NA	NA	NA	NA	NA	NA
5	Bhatyas	33.33%	28.8%	31.5%	0	0	0
6	Bhagwah	41.39%	45.97%	43.43%	-	-	-
7	Bhallesa	56%	52%	55%	-	-	-
8	Thathri	33%	30%	32%	85%	83%	84%
9	Doda	NA	NA	NA	NA	NA	NA
10	Bhaderwah	NA	NA	NA	NA	NA	NA
Total		46%	42%	44%	47%	46%	47%

#### EXAMINATION RESULTS 12<sup>th</sup> Class

Tob	10 22	0	-	201	12-1	2
ıab	le 22.	.Ö	ror	ZUʻ	Z-	IJ

S.No.	Name of the			No. of Stude	ents appeare	ed			No	o. of Studen	ts Passed		
	Zone		Govt.			Private			Govt.		Private		
		Boys	Girls	Total	Boys	Girls	Total	Boys	Girls	Total	Boys	Girls	Total
1	Assar	223	181	384	0	0	0	90	78	168	0	0	0
2	Ghat	49	60	109	0	0	0	13	23	36	0	0	0
3	Bhalla	77	69	146	0	0	0	45	35	80	0	0	0
4	Gundna	NA	NA	NA	NA	NA	NA	NA	NA	NA	NA	NA	NA
5	Bhatyas	101	67	168	0	0	0	36	46	82	0	0	0
6	Bhagwah	221	139	360	-	-	-	105	57	162	-	-	-
7	Bhallesa	113	48	161	-	-	-	54	25	79	-	-	-
8	Thathri	136	127	263	-	-	-	79	80	159	-	-	-
9	Doda	NA	NA	NA	NA	NA	NA	NA	NA	NA	NA	NA	NA
10	Bhaderwah	NA	NA	NA	NA	NA	NA	NA	NA	NA	NA	NA	NA
	Total	920	691	1591	0	0	0	422	344	766	0	0	0

S.No.	Name of the Zone			Pas	s% age		
			Govt.			Private	
		Boys	Girls	Total	Boys	Girls	Total
1	Assar	65%	64%	64.5%	0	0	0
2	Ghat	33%	38%	33%	0	0	0
3	Bhalla	58%	51%	55%	0	0	0
4	Gundna	NA	NA	NA	NA	NA	NA
5	Bhatyas	42.5%	67%	52%	0	0	0
6	Bhagwah	47.51%	41%	45%	-	-	-
7	Bhallesa	48%	52%	49%	-	-	-
8	Thathri	58%	62%	60%	NA	NA	NA
9	Doda	NA	NA	NA	NA	NA	NA
10	Bhaderwah	NA	NA	NA	NA	NA	NA
	Total	50%	54%	51.21%	0	0	0

## QUALIFICATION WISE NUMBER OF TEACHERS IN ALL SCHOOLS Table 22.9 for 2012-13

S.No.	Name of the Zone			Post G	raduates			Graduates						
			Govt.			Private			Govt.		Private			
		Male	Female	Total	Male	Female	Total	Male	Female	Total	Male	Female	Total	
1	Assar	50	22	72	17	5	22	73	18	91	35	17	52	
2	Ghat	55	26	81	0	0	0	60	40	100	0	0	0	
3	Bhalla	60	60	120	12	6	18	89	20	109	5	7	12	
4	Gundna	24	7	31	0	0	0	123	35	158	0	0	0	
5	Bhatyas	81	16	97	19	5	24	116	26	142	31	11	42	
6	Bhagwah	78	14	92	-	-	-	118	30	148	-	-	-	
7	Bhallesa	118	22	140	09	-	09	142	23	165	11	02	13	
8	Thathri	62	31	95	-	-	-	48	25	73	-	-	-	
9	Doda	30	59	89	35	20	55	63	76	139	29	39	68	
10	Bhaderwah	NA	NA	NA	NA	NA	NA	NA	NA	NA	NA	NA	NA	
	Total	558	257	817	92	36	128	832	293	1125	111	76	187	

S.No.	Name of the Zone			Undergra	duates		
			Govt.			Private	
		Male	Female	Total	Male	Female	Total
1	Assar	40	7	47	30	44	74
2	Ghat	55	44	99	0	0	0
3	Bhalla	34	17	51	45	15	60
4	Gundna	55	20	75	0	0	0
5	Bhatyas	173	57	230	22	13	35
6	Bhagwah	67	24	91	-	-	-
7	Bhallesa	114	58	172	44	15	59
8	Thathri	76	43	119	-	-	-
9	Doda	124	91	215	30	120	150
10	Bhaderwah	NA	NA	NA	NA	NA	NA
	Total	738	361	1099	171	207	378

### QUALIFICATION WISE NUMBER OF RET'S IN ALL IN SCHOOLS Table No. 22.10 for 2012-13

S.No.	Name of the Zone	F	Post Graduate	S		Gradu	uates	Undergraduates			
		Male	Female	Total	Male	Female	Total	Male	Female	Total	
1	Assar	4	2	6	77	25	102	91	23	114	
2	Ghat Bhalla	5 10	0 7	5 17	11 43	5 21	16 64	50 29	32	82 40	
4	Gundna	2	1	3	27	11	38	50	12	62	
5 6	Bhatyas Bhagwah	NA 09	NA 04	NA 13	NA 33	NA 20	NA 53	NA 125	NA 17	NA 142	
7	Bhallesa	09	09	18	19	06	25	70	29	99	
8	Thathri	19	10	29	54	18	72	44	30	74	
9	Doda	NA	NA	NA	NA	NA	NA	NA	NA	NA	
10	Bhaderwah	NA	NA	NA	NA	NA	NA	NA	NA	NA	
	Total	58	33	91	264	106	370	459	154	613	

# HIGHER EDUCATION TABLE 22.11 TEACHERS & STUDENTS ON ROLL IN BHADERWAH CAMPUS JAMMU UNIVERSITY FOR 2012-13

Teaching Department	Semester		Students On Roll	Teachers				
		Male	Female	Total	Male	Female	Total	
M.B.A	1 <sup>st</sup>	12	4	16	6	2	8	
	3rd	11	9	20				
M.C.A	1 <sup>st</sup>	13	8	21	5	2	7	
	3rd	14	4	18	_			
	5th	14	1	15				
MA English	1 <sup>st</sup>	7	19	26	4	-	4	
	3rd	11	13	24				
	Total	82	58	140	15	4	19	

Source: - Assistant Registrar Bhaderwah Campus Jammu University

## HIGHER EDUCATION Table No. 22.12

#### Teachers and Students on roll in Colleges

Name of the college	Year	No	o. of students on I	oll	No. of teachers on roll				
		Male	Female	Total	Male	Female	Total		
GDC Bhadarwah		832	517	1349	22	01	23		
GDC Doda	2012-13	649	428	1077	17	06	23		
GDC Kilhotran		271	112	283	10	-	10		
GDC Thathri		21	27	48	05	01	06		
Total		1773	1080	2757	54	8	62		

Source: - Principal Govt. Degree College/Doda/Bhaderwah/Kilhotran.

#### HIGHER EDUCATION

#### **Table No. 22.13**

## Students on roll in colleges according to faculties For 2012-13

Name of the college		Į.	Arts			So	ience			Com	nmerce			Cor	nputer	
	Stude:		Teach	ers on roll	Studer ro		Teache	ers on roll	Stude:		Teach	ers on roll	Stude: ro			chers on roll
	Boys	Girls	Male	Female	Boys	Girls	Male	Female	Boys	Girls	Male	Female	Boys	Girls	Male	Female
GDC Bhaderwah	587	375	07	00	214	152	16	01	22	00	01	00	17	05	01	00
GDC Doda	489	351	10	3	164	114	6	1	-	-	-	-	-	-	-	-
GDC Kilhotran	175	63	7	3	-	-	-	-	-	-	-	-	-	-	-	-
GDC Thathri	21	27	05	01	-	-	-	-	-	-	-	-	-	-	-	-
Total :	1272	816	29	7	378	266	22	2	22	00	01	00	17	05	01	00

Source: - Principal Govt. Degree College/Doda/Bhaderwah/Kilhotran.

# EDUCATION TABLE NO: 22.14 LITERACY RATE BY SEX AND AREA

S.No.	Name of the Tehsil		1981 C	Census			2001 Censu	IS	2011 Census			
			Persons	Male	Female	Persons	Male	Female	Persons	Male	Female	
1	2	3	4	5	6	7	8	9	10	11	12	
3	Doda	Total	18.75	30.12	6.30	48.9	66.3	29.4	62.90	76.60	47.90	
		Rural	16.62	27.98	4.27	46.2	64.1	26.4	60.10	74.30	44.90	
		Urban	53.98	63.84	42.02	81.4	90.3	69.4	86.10	92.10	75.20	
5	Thathri	Total	23.07	34.56	10.90	53.6	70.7	35.6	64.90	79.10	48.90	
		Rural	21.04	32.70	8.70	53.6	70.7	35.6	64.90	79.10	48.90	
		Urban	55.26	64.33	45.75	-	-	-	-	-	-	
6	Bhalessa(Gandoh)	Total	23.07	34.56	10.90	48.2	67.4	27.5	57.40	73.40	40.70	
		Rural	21.04	32.70	8.70	48.2	67.4	27.5	57.40	73.40	40.70	
		Urban	55.26	64.33	45.75	-	-	-	-	-	-	
7	Bhaderwah	Total	19.51	30.02	7.98	69.5	66.35	53.4	75.50	87.10	63.00	
		Rural	21.04	32.70	8.70	66.6	82.1	49.7	73.50	86.10	60.00	
		Urban	55.26	64.33	45.75	83.1	90.8	72.8	86.60	93.10	79.80	
Grand	Total for District	Total	-	-	-	44.24	58.49	28.63	64.70	77.00	47.40	
		Rural	-	-	-	42.13	56.69	26.43	62.70	78.40	49.70	
		Urban	•	-	•	72.98	80.84	62.51	85.60	92.50	76.90	

Source: - Census Department.

#### **INDUSTRIAL TRAINING INSTITUTE**



The Department of Technical Education besides its other activities in the sphere of Vocational Education has been implementing Craftsmen Training Scheme sponsored by the Govt. of India in the State of Jammu and Kashmir for more than half a century now. It has been playing a proactive role in cultivating and nurturing the industrial work culture in the State and in doda district as well, by equipping the unemployed educated youth with gainful training in the Trades emerging in the market both in the industrial and services sectors from time to time.

The Trades are need based and job oriented. The Department continually made its sincere efforts to extend the scope and growth of ITIs even in the arduous and painstaking situations.

#### **INDUSTRIAL TRAINING INSTITUTE**

Table: - No. 23.1

**Training Institute and Trainees Trained2012-13** 

Д	ssar		Ma	armat		Gha	it(Doda)		Bh	agwah	
Trade	Actual Intake	Out turn	Trade	Actual Intake	Out turn	Trade	Actual Intake	Out turn	Trade	Actual Intake	Out turn
Plumber	-	-	Plumber	03	03	Plumber	05	05	Plumber	06	06
IT&ESM	-	-	IT&ESM	01	01	IT&ESM	05	05	IT&ESM	07	07
Cutting& Sewing	-	-	Cutting& Sewing	-	-	Cutting& Sewing	04	04	Cutting& Sewing	05	05
Welder	-	-	Welder	-	-	Welder	01	01	Welder	02	02
Draught's man Civil	01	-	Draught's man Civil	-	-	Draught's man Civil	16	-	Draught's man Civil	09	-
COPA	03	03	COPA	01	01	COPA	10	10	COPA	05	05
Electrician	01	01	Electrician	01	01	Electrician	06	06	Electrician	05	05
Stenography	-	-	Stenography	01	01	Stenography	03	03	Stenography	-	-

Gu	Gundana		В	haderwah		Gand	oh		Thatl	nri	
Trade	Actual	Out	Trade	Actual	Out	Trade	Actual	Out	Trade	Actual	Out
	Intake	turn		Intake	turn		Intake	turn		Intake	turn
Plumber	-	-	Plumber	-	-	Plumber	-	-	Plumber	-	-
IT&ESM	-	-	IT&ESM	-	-	IT&ESM	-	-	IT&ESM	-	-
Cutting&	02	02	Cutting&	-	-	Cutting&	01	01	Cutting&	-	-
Sewing			Sewing			Sewing			Sewing		
Welder	02	02	Welder	-	-	Welder	-	-	Welder	-	-
Draught's	-	-	Draught's man	-	-	Draught's man	-	-	Draught's man	-	-
man Civil			Civil			Civil			Civil		
COPA	03	03	COPA	-	-	COPA	-	-	COPA	-	-
Electrician	-	-	Electrician	-	-	Electrician	-	-	Electrician	-	-
Stenography	01	01	Stenography	-	-	Stenography	01	01	Stenography	-	-

Source: - Superintending ITI Doda/Bhaderwah/Gandoh

#### **HEALTH AND FAMILY WELFARE**



First wealth is health. Hence health & welfare are of prime concerns for our District. Over the years the Government has introduced various health programmes and policies to better the standard of life of its citizens. This has improved the life expectancy of males & females at birth every year and there has been a good decline in infant mortality rate as well. The government has also been able to control and cure illnesses such as tuberculosis, malaria, pneumonia & water borne diseases tom a certain extent.

Family welfare is responsible for aspects relating to family welfare, especially in reproductive health, maternal health, pediatrics, information; coorperation with NGO's & international aids groups and rural health services.

The department of Health & family welfare is working towards providing health care "to the last household & to the last person of the State".

This chapter consists of 9 tables providing information about number of medical institutions, technical personnel and sanctioned strength, Prosecution launched & Cases Decided by the court etc.

Table No: - 24.1

Medical Institutions in District Doda (2012-13)

		HOSPIT	ALS				Dispe	nsaries		
S.No.	Name of the Block	District Hospitals	Sub-district Hospitals	Other Hospitals	Allopathic Dispensaries	Unani	Ayurvedic	Primary Health Centers	Sub- centers	Medical Aid centers & Mobile Units
1	Assar	00	00	00	01	Pertain to ISM	Pertain to ISM	01	08	04
2	Marmat	00	00	00	01	do	do	01	07	02
3	Bhagwah	00	00	00	00	do	do	01	01	00
4	Doda	01	00	00	08	do	do	02	17	12
5	Gundana	00	00	00	00	do	do	01	00	00
6	Bhaderwah	00	01	00	05	do	do	02	17	05
7	Bhallessa	00	01	00	02	do	do	02	10	04
8	Thathri	00	00	01	03	do	do	03	15	03
	Total	01	02	01	20	0	0	13	75	30

Table No: - 24.2 For 2012-13

S.No	Name of the Block	T.B Centers	STD/VD Clinics	Post Partum unit	Leprosy Control Unit /Set Unit	Evening Clinic/ UHU	Emergency Hospital	District Mobile Eye Unit	Total
1	Assar	01	00	01	00	00	00	00	02
2	Marmat	00	00	00	00	00	00	00	00
3	Bhagwah	00	00	00	00	00	00	00	00
4	Doda	01	01	01	01	00	00	00	04
5	Gundana	00	00	00	00	00	00	00	00
6	Bhaderwah	00	01	01	00	00	00	00	01
7	Bhallessa	01	00	01	01	00	00	00	03
8	Thathri	01	00	01	00	00	01	00	04
	Total	04	02	05	02	00	01	00	14

Source: - Chief Medical Officer, Doda HEALTH AND FAMILY WELFARE

Table No: - 24.3
Sectioned Strength of Medical Personnel (2012-13)

S.No	Name of the Block	Basic Health Workers	Lady Health Workers	Ancillary Nurses / Dais	Health Educators	Nursing Orderlies /Class IV	Hakim /Vaid	Davasaz / Pharmacist	Total
1	Assar	01	02	20	00	05	Pertain to ISM	22	39
2	Marmat	01	00	00	01	01	do	11	17
3	Bhagwah	00	00	00	02	06	do	00	11
4	Doda	10	02	37	01	40	do	56	100
5	Gundana	00	00	00	01	10	do	00	12
6	Bhaderwah	05	02	27	02	38	do	29	84
7	Gandoh	03	02	19	02	29	do	24	73
8	Thathri	00	01	21	05	21	do	27	31
	Total	20	09	124	14	150	do	169	367

**Table No: - 24.4** 

#### **Sectioned Strength of Medical Personnel 2012-13**

S.No	Name of the Block	Doctors	Sisters/Nurses	Compounders	Sanitary Inspectors	Health Inspectors	Total
1	Assar	07	11	13	00	01	32
2	Marmat	05	10	11	00	00	26
3	Bhagwah	07	17	16	00	00	40
4	Doda	61	44	33	02	02	142
5	Gundana	10	14	12	00	00	36
6	Bhaderwah	54	40	31	01	01	127
7	Gandoh	28	21	23	00	01	73
8	Thathri	35	29	14	01	00	79
	Total	207	186	153	04	05	555

Source: - Chief Medical Officer Doda

**DRUG & FOOD CONTROL ORGANISATION** 

Table 24.5
Premises existed for 2012-13 in Doda District

S. No.	Retail	Whole Sale	Manufacturing
1	320	22	nil

#### **Table 24.6**

S.No		License Issued				License	License Fee
	Retail	Whole Restricted Homeopathic Sale			suspended	Cancelled	Deposited(Rs)
1	53	01	nil	nil	01	53	3,83,600/-

#### **Table 24.7**

#### **Prosecution launched & Cases Decided by the court for 2012-13**

S.No	Prosecution launched	Number of cases Decided by court	Under-Trial	Fine imposed
1	03	nil	05	nil

#### **Table 24.8**

#### **Inspection Conducted for 2012-13**

S.No	Sale Establishment	Manufacturing units
1	1092	nil

#### **Table 24.9**

#### **Sample/Lifted Tested foryear 2012-13**

S.No	Sample Lifted	Sample Tested	Standard Samples	Sub Standard Samples
1	78	77	72	05

**Source: - Drug Inspector, Doda.** 

#### **SOCIAL WELFARE**



Social welfare department has been constituted as an independent department under Govt. order no. 602 dated 20-03-2007. After its reorganization, three seprate directorates came to exist under it. These are: - a) Social welfare Directorate b) Integrated Child Development Services (ICDS) c) social security & disability Directorate. In addition to this women development corperation has also been functioning as an autonomous institution under this department itself.

In District Doda, Social welfare department runs a number of training centers for training of scheduled castes and other backward classes. They also gave aid to weaker families on various accounts. Integrated Child Development Services (ICDS) is primary social welfare scheme to tackle malnutrition and health problems in children below 6 years of age and their mothers. The main beneficiaries of the programme were aimed to be the girl child up to her adolescence, all children below 6 years of age, pregnant and lactating mothers. The gender promotion of the girl child by trying to bring her at par with the male child is a key component of the scheme.

The number of social welfare training centers, number of persons trained, and students benefited under various schemes are identified in this chapter. In addition social welfare department provided supplementary nutrition through ICDS scheme among the needy people like pregnant women, nursing mothers and young children under age group 0-6 years through network of Aanganwari centers established in almost every village/hamlet in district Doda.

**SOCIAL WELFARE** 

Table No. 25.1
Social Welfare Centres & Trainees trained. (2012-13)

S.No.	Name of the Block	Training centres	No. of Persons Trained
1	Assar	00	00
2	Marmat	02	50
3	Bhagwah	00	00
4	Ghat/Doda	02	50
5	Gundna	01	25
6	Bhaderwah	03	75
7	Gandoh	01	25
8	Thathri	01	25
	Total	10	250

Table 25.2

Prematric Scholarship to the Departments 2012-13

S.No.	Name of the Block	Scheduled Caste		Gujar & Backarwals		Other Ba	ckward Classes	Total	
		No.	Amount(Rs.)	No.	Amount(Rs.)	No.	Amount(Rs.)	No.	Amount(Rs.)
1	Assar	185	118500	00	00	037	54900	222	173400
2	Marmat	143	106000	00	00	039	43875	182	149875
3	Bhagwah	129	272000	00	00	246	317925	375	589925
4	Ghat/Doda	1044	208625	00	00	643	561375	1687	770000
5	Gundana	287	205750	00	00	425	376200	712	581950
6	Bhaderwah	1540	761000	00	00	071	61650	1611	822650
7	Gandoh	882	404875	00	00	459	565425	1341	970300
8	Thathri	1174	550250	00	00	551	551650	1725	1101900
	Total	5384	2627000	00	00	2471	2533000	7855	5160000

Source: - District Social Welfare Officer, Doda

**Table No. 25.3** Post-Matric Statement to the Students (2012-13)

S.No.	Name Of the Block	Scheduled	Caste	Gujar & Backarwals Other Backward Classes		Total			
		No.	Amount(Rs.)	No.	Amount(Rs.)	No.	Amount(Rs.)	No.	Amount(Rs.)
1	Assar	00	00	00	00	00	00	00	00
2	Marmat	00	00	00	00	00	00	00	00
3	Bhagwah	00	00	00	00	00	00	00	00
4	Doda	91	666610	00	00	134	965040	225	1631650
5	Gundna	00	00	00	00	00	00	00	00
6	Bhaderwah	66	494890	00	00	13	67615	79	562505
7	Gandoh	20	044000	00	00	14	23800	34	067800
8	Thathri	27	059400	00	00	00	00	27	059400
	Total	204	1264900	00	00	161	1056455	365	2321355

#### STATEMENT SHOWING THE NUMBER OF ICDS PROJECTS/ANGANWARI CENTRES/NUTRITION **ISSUED TO NUMBER OF CHILDREN FOR 2012-13**

**Table No. 25.4** 

S.NO.	Name of the block	No. of Anganwari Centers sanctioned	No. of Children receiving nutrition per month				
1	Assar	102	2471				
2	Marmat	100	2206				
3	Bhagwah	155	3881				
4	Ghat	164	4025				
5	Gundana	106	2620				
6	Bhadarwah	188	3654				
7	Gandoh	302	5762				
8	Thathri	243	5710				
	Total	1360	30329				

Source: - Programme Officer ICDS, Doda
STATEMENT SHOWING THE PROJECT WISE DETAILS OF BENEFICIARY OF DISTRICT DODA DURING 2012-13

Table: - 25.5

S.NO.	Name of Block	Number of AWC sanctioned	Number of Pregnant Women	Number of Nursing Mothers	Children06 months to 6 years Enrolled		
			enrolled	enrolled	Male	Female	
1	Assar	102	211	333	1261	1210	
2	Marmat	100	211	292	1111	1095	
3	Bhagwah	155	378	448	1972	1909	
4	Ghat	164	422	435	2068	1957	
5	Gundana	106	205	440	1300	1320	
6	Bhadarwah	188	422	582	1898	1756	
7	Gandoh	302	623	945	2940	2820	
8	Thathri	243	514	630	3083	2627	
	Total	1360	2986	4105	15633	14694	

Source: - Programme Officer ICDS, Doda

### JUDICIAL STATISTICS





The **District Courts of India** are presided over by a judge. They administer justice in India at a district level. These courts are under administrative and judicial control of the High Court of the State to which the district concerned belongs.

The highest court in each district is that of the District and Sessions Judge. This is the principal court of civil jurisdiction. This is also a court of Sessions. Sessions-triable cases are tried by the Sessions Court. It has the power to impose any sentence including capital punishment.

There are many other courts subordinate to the court of District and Sessions Judge. There is a three tier system of courts. On the civil side, at the lowest level is the court of Civil Judge (Junior Division). On criminal side the lowest court is that of the Judicial Magistrate. Civil Judge (Junior Division) decides civil cases of small pecuniary stake. Judicial Magistrates decide criminal cases which are punishable with imprisonment of up to five years.

At the middle of the hierarchy there is the Court of Civil Judge (Senior Division) on the civil side and the Court of the Chief Judicial Magistrate on the Criminal side. Civil Judge (senior division) can decide civil cases of any valuation. There are many additional courts of Additional Civil Judge (senior division). The Jurisdiction of these addition courts is the same as that of the principal court of Civil Judge (Senior Division). The Chief Judicial Magistrate can try cases which are punishable with imprisionment for a term up to seven years. Usually there are many additional courts of Additional Chief Judicial Magistrates. At the top level there may be one or more courts of additional district and session's judge with the same judicial power as that of the District and Sessions judge.

Judicial independence of each court is the characteristic feature of the district judiciary. In each district there is a strong bar which ensures that courts decide cases according to law and without fear or favour. The greatest problem of district courts is that of huge backlog of cases leading to undue delay in deciding cases.

The chapter gives the data on the number of Judicial Divisions, courts, police posts, institutions disposal of civil and criminal cases, cognizable cases reported etc.

POLICE Table No. 26.1

Road Accidents & Persons Killed / Injured in District Doda for the Year 2012-13

S.No.	Name of Police Posts	Road Accidents Occurred (No.)	Persons Killed (No.)	Persons Injured (No.)
1	Doda	48	06	74
2	Dessa	-	-	-
3	Assar	16	01	76
4	Bhaderwah	51	20	124
5	5 Thathri 25		01	60
6	Gandoh	16	24	17
	Total	156	52	351

**Table No: 26.2** 

Cognizable Crime Cases reported in Doda District for the year 2012-13

S.	Name of	Murder	Rape	Kidnapping	Dacoity	Robbery	Burglary	Theft	Riots	CBT	cheating	others	drugs	Total
No.	Police													
	Station													
1	Doda	01	07	12	00	01	24	11	10	05	03	224	03	301
2	Dessa	-	-	02	00	00	-	05	-	-	-	20	-	27
3	Assar	01	01	-	00	00	-	01	-	-	-	26	02	31
4	Bhaderwah	01	04	03	00	00	13	13	05	03	03	129	06	179
5	Thathri	-	01	03	00	00	03	03	01	01	01	77	01	90
6	Gandoh	02	03	11	00	00	07	02	06	-	-	122	-	154
	Total	05	16	31	00	01	47	35	22	09	09	598	12	782

Source: - S.S.P, Doda.

**POLICE** 

**Table No: 26.3** 

No. of police stations and police posts for the Year 2012-13

S.No.	Name of the Block	No. of police stations	No. of police posts	Total
1	Assar	01	00	01
2	Marmat	00	01	01
3	Bhagwah	00	01	01
4	Bhaderwah	01	03	04
5	Doda	01	03	04
6	Gandoh	01	00	01
7	Dessa	01	00	01
8	Thathri	01	02	03
	Total	06	10	16

Source: S.S.P, Doda.

#### JUDICIAL STATISTICS Table No. 26.4

Year	District Sessions Judges Court	CJM Court	Addl. Distt. sessions Judges Court and District Magistrate	Sub-Judges Courts including mobile courts	Munsiff courts	Total
2012-13	2	One CJM Court at Doda	One Addl.Distt. & Sessions judge Court at Doda	2	4	10

Source: - High court, Jammu

**FIRE STATISTICS** 



Table No 26.5
Fires Attendance and Property Damaged/salvaged for 2012-13

S.No	Name of The Block	No. of Fire Stations	No. of Fires attendants	Property involved (Rs. Lac.)	Property Damaged (Rs. Lac.)	Property salvaged (Rs. Lac.)	Damaged %
1	Assar	00	00	00	00	00	
2	Marmat	00	00	00	00	00	
3	Bhagwah	00	00	00	00	00	
4	Doda	02	26	591.20	25.65	565.55	
5	Gundana	00	00	00	00	00	
6	Thathri	01	05	03	30.50	0.75	
7	Bhallessa	00	00	00	00	00	
8	Bhaderwah	01	21	249.10	23.65	225.45	
Tota	l e	04	52	870.80	50.05	820.75	5.75%

**Source: - Assistant Director Fire & Emergency Doda** 

#### **MOTOR VEHICLE DEPARTMENT**



The roads are the main mode of transport available to us. Therefore, side by side with the road length, the number of vehicles has also shown great increase. Road transport is primarily the responsibility of state government. The government regulates road transport under the provisions of motor vehicles Act.

This chapter presents the information on number of Vehicles Registered for the Year 2012-13 in the district Doda.

**Table No: - 27.1** 

#### **Vehicles Registered For the Year 2012-13**

S. No	Type of vehicle	April 2012 to March 2013
1	Buses	1
2	Mini Buses	3
3	Cars	382
4	Taxi/Maxi Bac	149
5	Jeep/Gypsy	1
6	Auto Rickshaw(Passenger)	15
7	3-Wheelers(P/Van)	4
8	2-Wheelers(Scooter/M.C)	363
9	Tractor	10
10	Tipper	18
11	Trucks	9
12	Ambulance	1
13	Tankers	Nil
14	P/Van	30
15	J.C.B Loader	3
	Total	989

Source: - Assistant Regional Transport Officer Doda

#### <u>PLANNING</u>

The Planning and Development Department is interdisciplinary in nature and acts as a nodal agency to look after the implementation of planning process. The main objective of the Planning Department is to redress all inter-regional and interdistrict imbalances in developmental process and ensure equitable share of all regions/districts in speedy implementation of various developmental programs. The decentralized planning introduced in the state as a part of 'Single Line Administration' ultimately aims at providing an opportunity to the people of the state to decide their destiny for economic development. The department is entrusted with very important assignments which mostly comprise of the formulation of annual plans, five year plans, mid term appraisals, project appraisals, conduct of evaluation studies, preparation of monitoring reports on monthly, quarterly and yearly basis, conduct of district developmental board meetings and maintaining active liaison with the Government of India.

The district plans have been claiming respectable share in total plan of the state. Sector wise information of outlay/expenditure under the district plan 2012-13 and export of different types of Fruits & Vegetables from Societies is reflected in this chapter.

PLANNING
TABLE: 28.1
SECTOR-WISE EXPENDITURE UNDER DISTRICT PLAN (fig in lacs.) 2012-13

S.No.	Sector	0	utlay			Expend	iture
		Revenue	Capital	Total	Revenue	Capital	Total
i)	Agri. and allied se	rvices					
1	Agriculture	20.39	16.95	37.34	20.39	16.95	37.34
2	Soil conservation	0.00	2.35	2.35	0.00	2.35	2.35
3	Horticulture	0.00	8.74	8.74	0.00	8.74	8.74
4	Dte. of soil conservation	0.00	9.20	9.20	0.00	9.20	9.20
5	Animal husbandry	5.30	13.74	19.04	5.30	13.74	19.04
6	Sheep husbandry	0.00	3.11	3.11	0.00	3.11	3.11
7	Fisheries	0.00	10.35	10.35	0.00	10.35	10.35
8	Forest	0.00	21.08	21.08	0.00	21.08	21.08
9	Social forestry	0.00	12.93	12.93	0.00	12.93	12.93
	Sub Total	25.69	108.45	134.14	25.68	108.45	134.13
ii)	Rural Developmen	t Department					
1	DPAP	0.00	0.00	0.00	0.00	0.00	0.00
2	SGSY/IRDP	0.00	38.36	38.36	0.00	38.36	38.36
3	DRDA(ADM)	31.70	0.00	31.70	31.70	0.00	31.70
4	NREGA	0.00	506.00	506.00	0.00	506.00	506.00
5	IAY	0.00	32.42	32.42	0.00	32.42	32.42
	Sub Total	31.70	576.78	608.48	31.70	576.78	608.48
iii)	Special Area Prog	ramme					
1	G&B	35.69	14.40	50.09	35.69	14.40	50.09
iv)	I & FLOOD CONTR	ROL					
1	M.Irrigation	0.00	79.83	79.83	0.00	79.83	79.83
v)	ENERGY						

1	PDD	0.00	34.50	34.50	0.00	34.49	34.49		
vi)	Industries	·	·			·			
1	Handicraft	0.00	4.38	4.38	0.00	4.38	4.38		
2	Handloom	0.00	1.43	1.43	0.00	1.43	1.43		
3	DIC	0.00	2.25	2.25	0.00	2.25	2.25		
4	Sericulture	0.00	4.72	4.72	0.00	4.72	4.72		
	Sub Total	0.00	12.78	12.78	0.00	12.78	12.78		
vii)	TRANSPORT								
1	R&B	0.00	1453.21	1453.21	0.00	1453.21	1453.21		
viii)	GENERAL ECONOMICS								
1	Planning	19.93	0.00	19.93	19.93	0.00	19.93		
	Machinery								

ix)	Social services													
1	Elementary	840.14	172.02	1012.16	826.95	158.22	985.17							
	Education													
2	SSA	562.32	659.09	1221.41	562.32	659.09	1221.41							
3	Adult education	137.89	0.00	137.89	137.89	0.00	137.89							
4	Secondary	588.00	148.61	736.61	580.65	148.16	728.81							
	education													
5	RMSA	524.40	147.18	671.58	524.40	147.18	671.58							
6	Teacher	177.67	0.00	177.67	177.67	0.00	177.67							
	Education													
7	YSS	0.00	15.00	15.00	0.00	15.00	15.00							
8	Health	65.18	308.06	373.24	65.09	308.06	373.15							
9	R.Sanitation	0.00	26.52	26.52	0.00	26.52	26.52							
10	PHE(MNP)	97.64	241.00	338.64	95.74	241.00	336.74							
11	Urban Dev	0.00	23.00	23.00	0.00	23.00	23.00							
12	Self	3.00	273.35	276.35	3.00	273.35	276.35							
	employment													

13	SC/OBC	54.00	0.90	54.90	53.90	0.90	54.80						
14	S.Welfare	2.49	2.27	2.27 4.76 2.49		2.27	4.76						
15	Nutrition	0.00	286.00	286.00	0.00	286.00	286.00						
	Sub Total	3052.73	2303.00	5355.73	3030.10	2288.75	5318.85						
x)	General services												
1)	NFB	0.00	60.00	60.00	0.00	60.00	60.00						
2)	S.Supplies	2.32	0.00	2.32	2.32	0.00	2.32						
4)	Un-tied Grants	0.00	0.00	0.00	0.00	0.00	0.00						
	Sub Total	2.32	60.00	62.32	2.32	60.00	62.32						
G. To	otal	3168.06	4642.95	7811.01	3145.42	4628.69	7774.11						

Source: - Chief Planning Officer, Doda.

Table No: 28.2
Export of different types of Fruits & Vegetables from Societies in District Doda (in Quintals)
For the year 2012-13

S.No	Name of Society	Fruits	Vegetables	Dry Fruits
1	Bhaderwah	2570	-	NA
2	Dhar Beli	1730	-	NA
3	Jangalwar	-	1165	NA
4	Jathi	-	1965	NA
5	Bulandpur	-	1250	NA
6	Kulhand	2205	1160	NA

**Source:-Assistant Grading & Marketing Officer Doda.** 

#### **Climate**



Doda is located at **33.13°N 75.57°E**. Due to its varying physical features, the district does not have a uniform climate. The climate is **temperate** in the places like Bhaderwah and Gandoh and **sub-tropic** in the areas like Doda and Thathri. Doda experience a cool and pleasant climate throughout the year. The best time to visit here is between March to November because of favourable climate conditions. Snowfall during winter is common here.

In this chapter, the statistics related to temperature and rainfall is collected by Meteorological Department, Bhaderwah. This chapter contains a set of two tables presenting information Block/Tehsil-wise on number of rainy days and month-wise maximum and minimum rainfall recorded. It also provides the information on the mean- maximum and mean- minimum temperature (°C) for all the Blocks/Tehsils.

CLIMATE
Table No: 29.1
Monthly Rainfall (in mm) for the year 2012-13

Month	Average Rainfall	Min-Rainfall	Max-Rainfall	No. of Rainy days
1	2	3	4	5
March 2012	2.8	1.2mm	47.0mm	13 days
April 2012	5.0	0.5mm	50.0mm	18days
May 2012	2.7	0.8mm	25.0mm	14 days
June 2012	1.0	0.2mm	10.4mm	15days
July2012	2.0	0.4mm	13.2mm	14 days
August 2012	3.0	0.2mm	14.2mm	18 days
September 2012	4.0	0.2mm	74.5mm	15 days
Oct. 2012	0.1	0.2mm	1.2mm	4days
Nov. 2012	0.42	2.8mm	10.0mm	2 days
Dec.2012	2.9	0.8mm	16.8mm	8 days
Jan 2013	2.5	1.0mm	33.0mm	5 days
Feb-2013	11.4	14.2mm	74.0mm	10 days

**Source: Metrological Department Bhaderwah.** 


**Table No: 29.2** 

Mean Max. And Mean Min. Temperature (Unit degree in Celsius) For the Year 2012-13

S.No	Month	Mean Max. Temperature	Mean Min. Temperature
1	2	3	4
1	March 2012	19.1	4.1
2	April 2012	22.0	7.6
3	May 2012	25.9	9.6
4	June 2012	30.0	13.2
5	July2012	31.4	18.0
6	August 2012	28.8	18.3
7	September 2012	26.6	14.5
8	Oct. 2012	22.5	6.7
9	Nov. 2012	19.0	3.5
10	Dec.2012	12.8	1.3
11	Jan 2013	11.5	-00.3
12	Feb-2013	12.0	1.2

Source: Metrological Department Bhaderwah.

#### SCIENCE AND TECHNOLOGY



Science is the search for truth and the history reveals that the Science and Technology is the back bone for the development of any Nation. Its impact is visible around us, and its influence is in every facet of life. The blessings of Science and Technology are enormous and the research in Science and Technology is exponentially increasing with passage of time. From centuries the different fields of Science and Technology are growing fastly and research in old and never fields had never stopped. Knowledge and wisdom of humans had given birth to large number of discoveries, inventions and innovations for the benefit of human creation. The human creation has always shown a thrust for knowledge and the Department of Science and Technology has been playing a key role in Nation Development.

In District Doda, various schemes have been introduced by the Science and Technology department like Solar Home lights under RVE programme, SHL Under general category, Solar Lantern under GB and Gobar gas plant.

The information on target issued by different blocks under these schemes is given in this chapter.

Table No: 30.1(2012-13)

S.No.	Name of the scheme	Name of the block	Target issued(Nos)
1	Solar Home lights underRVE programme	Bhagwah	1787
		Gundna	507
		Ghat	133
		Assar	900
		Thathri	1985
		Bhalessa	692
		Marmat	450
2	SHL Under general category	District Doda	1500
3	Solar Lantern under GB	Gundna	
		Gandoh	
		Bhagwah	87
		Ghat	
		Thathri	
4	Gobar gas plant	District Doda	38

Source: District Officer (AE) JAKEDA

#### STATE FOREST CORPORATION

## Table No. : 1 Export of Timber for the Year 2012-13

S.No	Division			Quant	ity Exported	(Lacs. cft)	
			Deodar	Kail	Chir	Fir	Remarks
1	2		3	4	5	6	7
1		I	Nil	Nil	Nil	Nil	Nil
	Doda	Ш					
2	Bhaderwah	- 1	0.217	0.840	-	0.169	-
		Ш					

Source: - J&K Forest cooperation

#### **Youth Services & Sports**







Department of Youth Services & Sports has over a period of time brought under its cover a wide spectrum of activities like organizing Domestic & National level competitions in various games and sports for school children, conducting Physical Education activities like Mass Physical Display in various schools, promoting adventure sports, promoting talented school children in extra curricular activities like dance & drama, organizing Youth and Cultural Festivals across the District and outside, promoting Scouts & Guides activities besides providing opportunities to school children for participation and excellence in various sports activities. The Department caters to the personality development aspect of school children through Physical Education Teachers and Masters lecturers posted in different schools which are being supervised by District Officers at District Level, besides encouraging youth activities the in various social at the State and National level. The Department is headed by the District Youth Services & Sports Officers in the District, Physical Education Lecturers in Higher Secondary Schools, Masters and Teachers in various schools.

This chapter provides the information about no. of Players participating in different games and Sports Competitions of Doda District (zonal as well as Div./State level) for the Year 2012-13.

Table No: 2.1

No. of Players participating in different games and Sports Competitions of Doda District (zone level)

for the Year 2012-13

S.No	Name of the Zone		Kabadi		ŀ	Kho-Kho	)		Cricket		ı	Handball	l	٧	olley Ba	II		Athletics	;	١	Vrestling	g
		Boys	Girl s	Tota I	Boy s	Girl s	Tota I	Boy s	Girl s	Tota I	Boys	Girls	Total	Boys	Girls	Total	Boys	Girls	Total	Boys	Girls	Total
1	Doda Zone	85	60	145	60	44	104	120	-	120	50	30	80	80	65	145	30	15	45	13	-	13
2	Bhalla Zone	70	55	125	80	60	140	-	-	-	-	-	-	75	45	120	-	-	-	-	-	-
3	Assar/Mar mat Zone	80	54	134	60	45	105		•	•	-	•	1	80	40	120	20	-	20	-	•	-
4	Bhagwah Zone	70	35	105	65	48	113	•	•	•	-	•	1	85	38	123	15	10	25	-	•	-
5	Gundana Zone	90	50	140	81	35	116	-	•	•	-	1	1	75	39	114	05	-	05	-	•	-
6	Bhaderwah Zone	95	60	155	90	45	135	88	25	113		ı	1	101	53	154	35	15	50	10	ı	10
7	Bhallessa Zone	79	31	110	80	40	120	38		38			•	65	25	90	10	-	10	15	•	15
8	BhatyasZo ne	65	33	98	60	35	97						-	70	42	112	10	-	10	-	-	-
9	Thathri Zone	80	32	112	80	48	128	37		37	-	•	1	60	45	105	10	-	10	10	1	10
10	Ghat Zone	72	42	114	65	45	110	85	•	85	•	•	1	83	49	131	15	10	25	10	ı	10
	Total	786	452	123 8	723	445	116 8	368	25	393	50	30	80	774	441	1215	150	50	200	58	-	58

**Source: - District Youth Services & Sports Officer Doda.** 

#### **Youth Services & Sports**

Table No: 2.2

## No. of Players Selected for participating in different games and Sports Competitions of Doda District(Div./State level) for the Year 2012-13

S.	.No	Name of		Kabadi		Kho-Kho				Cricket			Handball			Volley Ball			Athletics			Wrestling		
		District	Boys	Girls	Total	Boys	Girls	Total	Boys	Girls	Total	Boys	Girls	Total	Boys	Girls	Total	Boys	Girls	Total	Boys	Girls	Total	
	1	Doda	30	31	61	36	36	72	45	0	45	27	26	53	19	10	29	0	6	6	0	0	0	
		Total	30	31	61	36	36	72	45	0	45	27	26	53	19	10	29	0	6	6	0	0	0	

Source: - District Youth Services & Sports Officer Doda.