

OFFICERS AND STAFF ASSOCIATED WITH THIS PUBLICATION

Overall Guidance

Dr. Atul Anand, I.A.S.,

Commissioner

Department of Economics and Statistics

TECHNICAL GUIDANCE

Dr. B. Hariharadhas, M.Sc.,M.Phil.,Ph.D.,

Regional Joint Director of Statistics, Tirunelveli

Thiru. P. Gomudurai Pandian, M.Sc., B.Ed.,

Deputy Director of Statistics, Nagercoil

DATA PROCESSING

Thiru.V. Karthigeyan, M.A., Statistical officer

Tmt. B. Meena, B.Sc., Statistical Inspector

Selvi. G. Jeba Jenifa, B.E., Data Coordinator

PREFACE

The District Statistical Hand Book is prepared and published by our Department every year. This book provides useful data across various departments in Kanniyakumari District. It contains imperative and essential statistical data on different Socio-Economic aspects of the District in terms of statistical tables and graphical representations. This will be useful in getting a picture of Kanniyakumari's current state and analyzing what improvements can be brought further.

*I would like to thank the respectable District Collector **Prashant M. Wadnere, IAS** for his cooperation in achieving the task of preparing the **District Hand Book for the year 2018-19** and I humbly acknowledge his support with profound gratitude.*

The co-operation extended by the officers of this district, by supplying the information presented in this book is gratefully acknowledged.

I express my appreciation for the effort taken by the district statistical unit in compilation and computerisation of this publication.

I would be glad to welcome your valuable suggestions for improving the publication.

Place : Kanniyakumari
Date : 31-10-2019

Deputy Director of Statistics ,
Nagercoil

KANNIYAKUMARI DISTRICT MAP





*Thiru. Prashant.M.Wadnere, I.A.S.,
District Collector,
Kanniyakumari.*



FOREWORD

I am very glad to note that the Department of Economics and Statistics of Kanniyakumari District is publishing this District Statistical Handbook for the year 2019. It is a long time felt need to have a comprehensive information booklet which provides extensive information and various data about Kanniyakumari District.

This Handbook contains various details like Salient features, District profile, Population, Literacy rate, Agriculture, Irrigation, Education etc....will be very much useful for the Research scholars, Students, Philosophers, Policy and Decision makers.

I take this opportunity to express my sincere thanks to all officers in this district who have furnished the required data within the prescribed time limit and I extend my warm wishes and appreciation for the sincere efforts taken by the Deputy Director of Statistics and team officials of the Department of Economics and Statistics, Kanniyakumari District. I am sure that this Hand book will help all types of stake holders to know and understand about this district and help them to contribute to the development of this district.

Best wishes

*Station: Kanniyakumari
Dated :*


*District Collector
Kanniyakumari*

<u>INDEX</u>	Page No
<u>STATISTICAL TABLES CONTENTS</u>	
Salient Features of Kanniyakumari District	1-12
District Profile 2018-19	13-30
1. AREA AND POPULATION	
1.1 Area, Population, Literate, SCs and STs- Sex wise by Blocks and Municipalities	31-34
1.2 Population by Broad Industrial categories of Workers.	35
1.3 Population by Religion	36
1.4 Population by Age Groups	37,38
1.5 Population of the District-Decennial Growth	39
1.6 Salient features of 1991 Census - Block and Municipality wise.	40,41
2. CLIMATE AND RAINFALL	
2.1 Temperature at select Stations	42
2.2 Season wise Rainfall	43-45
2.3 Time Series Date of Rainfall by seasons	46
2.4 Monthly Rainfall from April 2015 to March 2016	47
3. AGRICULTURE	
3.1 Soil Classification (with illustration by map)	48-52
3.2 Land Utilisation	53-55
3.3 Area and Production of Crops	56,57

3.4	Agricultural Machinery and Implements	58,59
3.5	Number and Area of Operational Holdings	60
3.6	Consumption of Chemical Fertilizers and Pesticides	61
3.7	Regulated Markets	61
3.8	Crop Insurance Scheme	62
3.9	Sericulture	62
<u>4. IRRIGATION</u>		
4.1	Sources of Water Supply with Command Area - Blockwise.	63,64
4.2	Actual Area Irrigated (Net and Gross) by sources.	65
4.3	Area Irrigated by Crops.	66
4.4	Details of Dams, Tanks, Wells and Borewells.	67
<u>5. ANIMAL HUSBANDRY</u>		
5.1	Livestock Population	68,69
5.2	Veterinary Institutions and Animals treated - Blockwise.	69
5.3	No.of Veterinary Hospitals	70
5.4	Diary Development	70,71
5.5	Poultry Development	72
5.6	Fisheries Development and Production	72
<u>6. BANKING AND INSURANCE</u>		
6.1	No. of Commercial Banks	73,74

6.2	Insurance Schemes	75
<u>7. CO-OPERATION</u>		
7.1	Co-operative Societies	76,77
<u>8. CIVIL SUPPLIES</u>		
8.1	No.of Fair Price Shops	78,79
8.2	Quantum of Essential Commodities distributed and their retail prices	79
8.3	No.of Ration Cards (Rural and Urban)	80
8.4	Quantity supplied	80
8.5	No.of LPG Connections	81
8.6	No.of Persons waiting for LPG connection	82
<u>9. COMMUNICATION</u>		
9.1	Post-Offices doing postal business only	83,84
9.2	Post-Offices doing Post and Telegraphic Business	85
9.3	Telegraph Offices	86
9.4	No.of Telephone Exchanges, Capacity and No.in Use	86
9.5	No.of PCOs attached to each exchange	87
9.6	No.of Persons waiting for Phone Connection.	88
<u>10.ELECTRICITY</u>		
10.1	No.of Power Stations	89,90
10.2	Quantum of Power purchased	90

10.3	Power Consumption Sectorwise	91
10.4	Peak Demand and Energy Output	91
10.5	Revenue from Electric Schemes and Cost per Unit	92
10.6	Transmission and Distribution of Electricity	93
10.7	Capacity of Transformers	93
11. EDUCATION		
11.1	Universities, Students and Teachers and Courses offered	94,95
11.2	Colleges for General Education, Students and Teachers	95,96
11.3	College for Professional Education, Students and Teachers	97-99
11.4	Colleges for Other Professional Education, Students and Teachers	100
11.5	Schools for General Education, Students and Teachers	101
11.6	Colleges for General Education, Students and Teachers	102-104
11.7	Schools for Special Education, Students and Teachers	105
11.8	Institutions for Other Professional Education, Students and Teachers	106
11.9	Computer Training Centers	107
11.10	Hostels and Inmates by Community	108
11.11	Scholarships to Students by Community	109
12. FISHERIES		
12.1	Fisheries Development	110,111

12.2	Estimated M F Production/Inland Fish Production	111
12.3	Infrastructure in Private sector	111
12.4	Marian Fish Production and Inland	112
12.5	No. Of Families Engaged In Fishing	112
<u>13. HANDLOOM</u>		
13.1	No. of Focal Centers with Location details	113,114
13.2	No.of Societies and Varietywise Production	114
13.3	No.of Power Looms and No.of Employees working	115
13.4	No.of Families engaged	115
<u>14.HANDICRAFTS</u>		
14.1	Name and Addresses of Handicrafts	116,117
14.2	Articles available in the Handicrafts	118
14.3	Value of Articles produced and Value of Articles sold	119
14.4	No.of Families engaged in Handicrafts	120
<u>15.HEALTH AND FAMILY WELFARE</u>		
15.1	Hospitals, Dispensaries, Bed Strength, Doctors and Nurses	121,122
15.2	No.of Allied Pathological Units available	123
15.3	Diseasewise patients treated	124-126
15.4	Distribution of Medical Personnel	127
15.5	Progress of Family Welfare Program	127
<u>16.HOUSING</u>		

16.1	Plans sanctioned, Building completed under Private Sector	128
16.2	Plans sanctioned, Building completed under Public Sector	128
16.3	Amount invested in Housing and Building activity under Public Sector	129
16.4	Construction activity of Tamil Nadu Housing Board	129
16.5	Construction activity of Tamil Nadu Slum Clearance Board	129
16.6	Construction activity of Tamil Nadu Police Housing corporation ltd	129
16.7	Index No.of Building Construction cost in Urban centers	130
16.8	Labor charges of Construction Workers	130
<u>17.INDUSTRIES</u>		
17.1	Results of ASI	131
17.2	Estimates of Value of Output and Value Added by Manufacture by Industries Based on ASI	132
17.3	Industrial Production	133
17.4	Production and Value of Major Minerals in the District	134
17.5	Production of Handloom Cloth	134
17.6	Small Scale Industries	135-137
17.7	Khadi and Village Industries	138
17.8	No.of Printing Presses	139
17.9	No.of Photocopy (Xerox) centres	140
<u>18. FACTORIES</u>		

18.1	Registered and Working Factories	141
18.2	Employment in Working Factories	141,142
18.3	Trade Unions, Industrial Disputes by Strikes, Lockout and Gheraos	142
19.LOCAL BODIES		
19.1	Municipal Bodies Area and Population by Grades	143
19.2	Municipal Bodies by Taluks	143
19.3	Panchayat Union, Village/Town Panchayats	144
19.4	Revenue Divisions, Taluks, Firkas and Revenue Villages	144
19.5	Tax Collected by Corporation/Municipality/Panchayat Union/Town Panchayat/Village Panchayat	144
20.LABOUR AND EMPLOYMENT		
20.1	No.of Persons registered during the year and Total No.of Persons waiting upto the end of the year as per Live Register	145
20.2	No.of Placement during and upto the end of the year.	145
21.LEGAL SERVICE		
21.1	Judicial Divisions and Original Jurisdiction	146,147
21.2	Results of Civil and Criminal cases in the Court of Original Jurisdiction, Civil Suits Regular.	147
21.3	Results and Revenue cases in the courts of original jurisdiction Civil suits / Criminal Regular for the year	147
21.4	Results of civil and Revenue cases in the courts of original	148

jurisdiction Civil suits / criminal regular	
21.5 Nature of Free legal available and No. of Beneficiaries, No. of Cases disposed off in Lok Adalat during the year	148
21.6 No. of Advocates practicing in courts	148
<u>22. LIBRARIES</u>	
22.1 List of Head and Branch Libraries in the district with details, of Members Books available and Readers	149-150
22.2 No.of Libraries houses in Government Building / Rental Building	151
22.3 No.of Reading Rooms	151-155
<u>23.MINING AND QUARRYING</u>	
23.1 No.of Mining and Quarrying units in the district	155
23.2 Classification-wise production during the year	155
<u>24.MANUFACTURING SECTOR</u>	
24.1 No.of Food and other allied manufacturing units in the district	156
24.2 No.of Non-Food manufacturing units in the district	157-160
<u>25.MEDICAL SERVICES</u>	
25.1 No.of Medical Colleges in the district with Students and Teachers	161
25.2 No.of College of Pharmacy with Students and Teachers	162
25.3 No.of Medical Stores in the district - Category-wise	162

25.4	No.of Veterinary Colleges with Students and Teachers	162
<u>26.MOTOR VEHICLES</u>		
26.1	No.of Motor Vehicles on Road up to the end of the year 2018-19	163,164
26.2	No.of Motor Vehicles (Category-wise) registered during the year 2018-19	164
26.3	No.of Persons issued with Driving Licence	164
<u>27. NON-CONVENTIONAL ENERGY GENERATION</u>		
27.1	No.of solar energy generating units in the district with production area	165
27.2	No.of Wind Mills Generating units with production data	165
<u>28. POLICE AND PRISONS</u>		
28.1	Police Force	166,167
28.2	Cognizable Offences under Indian Penal Code	167
28.3	Prisons and Convicts	168
28.4	No.of Cases Registered under PCR	169
28.5	No.of Cases Registered against Woman Harassment and dowry	169
<u>29. PUBLIC HEALTH</u>		
29.1	Public Health and Medical Services rendered by Organizations and Individual	170
29.2	No.of Primary Health Centers with Sub-centers	170

<u>30. PRINTING AND PUBLICATION</u>		
30.1	No. of Newspapers, Weekly Magazines, Monthly Magazines, etc., Published	171
30.2	No. of Publishes in the District other than newspapers and magazines	171
30.3	No. of Printing, presses in the district	171
<u>31. PRICE INDICES</u>		
31.1	Index Numbers of Wholesale Prices	172,173
31.2	Consumer Price Index Numbers for Industrial Workers	174-177
31.3	Consumer Price Index Numbers for selected essential items in Rural	177,178
31.4	Consumer Price Index Numbers for selected essential items in Urban	178,179
31.5	All India consumer Price Index nos. for Industrial workers	179
31.6	Consumer Price Index for Rural and Urban combined.	180
<u>32. QUALITY CONTROL</u>		
32.1	List of Industrial / Establishment Units having Quality Control Facilities and the products subjected to Quality Control	181
<u>33. REGISTRATION</u>		
33.1	No. of Registration Offices in the district	181
33.2	Registration and Aggregate Value of properties transferred During the year.	181,182

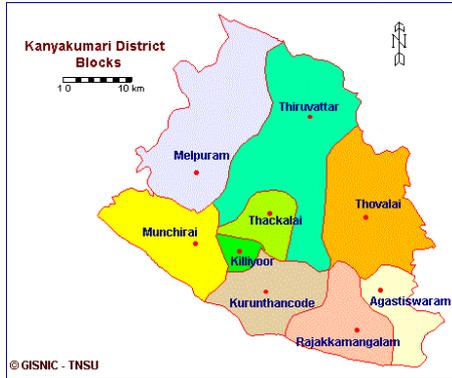
<u>34. REPAIR AND SERVICES</u>		
34.1	Authorized Automobiles Repair and Service Stations	182
34.2	Authorized Electrical and Electronic goods Repair and Service Unit	182
<u>35. RESTAURANTS AND HOTELS</u>		
35.1	Restaurants, Cafes and Other Eating and Drinking Places	184
35.2	Details of Hotels	185,186
<u>36. RECREATION AND CULTURAL SERVICES</u>		
36.1	List of Cinema Theatres and their capacities	187
36.2	List of Clubs and Associations	188
36.3	List of Motion Picture Distributors and Projection Services	188
<u>37. SOCIAL WELFARE</u>		
37.1	Puratchi Thalaivar MGR Nutritious Meals Programme Centres	189
37.2	No.of Beneficiaries under Puratchi Thalaivar MGR Nutritious Meals Programme	189
37.3	No.of Beneficiaries under the free supply of Text Books and Uniforms	189
37.4	No.of Beneficiaries under Social security and Pension Schemes	190
37.5	Free Houses and House sites distributed to community	190
37.6	No of Beneficiaries under Welfare schemes	191
<u>38. CONSERVANCY SERVICES</u>		

38.1	No. of Conservancy Workers engaged in Conservancy, Garbage and Debris disposal and other particulars.	192
38.2	No.of Vehicles engaged in the conservancy services	192
<u>39. SCIENTIFIC AND RESEARCH SERVICES</u>		
39.1	Institutions and Laboratories engaged in Research Work	192
<u>40. STORAGE FACILITIES</u>		
40.1	List of Agricultural and Non-Agricultural Storage Godowns	193
40.2	List of Cold Storage Godowns	194
<u>41. TEXTILES</u>		
41.1	No.of Ginning, Spinning and Weaving Mills in the district	194
41.2	Quantum of Production during the year	195
<u>42. TRADE AND COMMERCE</u>		
42.1	No.of Major and Minor Trade and Commercial Estate in the district	195
<u>43. TRANSPORT</u>		
43.1	Length of Roads	196,197
43.2	Road Accidents	197
43.3	Register Motor Vehicles	198
43.4	Transport Corporation	199
43.5	Select indicators of overall performance of State Transport Corporation	199
43.6	Railway Lines and Stations	200

43.7	Port Development	200,201
43.8	Airports	201
43.9	Private Transport Operations	201
<u>44. TOURISM</u>		
44.1	Places of Tourist Attraction	202,203
44.2	The List of Places of Worship	204,205
44.3	List of Hotels and Restaurants	206,207
44.4	The List of Travel Agents	208
44.5	Train and Air Service Timings	209,210
<u>45. VITAL STATISTICS</u>		
45.1	Births and Deaths registered in the district	211
45.2	Birth , Death and Infant Mortality rates in the district	211
45.3	Death by Causes	212
<u>46. VOLUNTARY SERVICES</u>		
46.1	List of Voluntary Services available in the district for the development of Rural and Urban Population	213
<u>47. WATER WORK AND SUPPLY</u>		
47.1	No.of Schemes Operated in the district	214,215
47.2	No.of Workers engaged in the Water Works and Supply	216
47.3	No.of House connections, fountains	216,217
<u>48 FIRE AND RESCUE SERVICES</u>		
48.1	Fire and Rescue services	218

SALIENT FEATURES OF KANNIYAKUMARI DISTRICT

Kanniyakumari District is the Southernmost tip of the Indian Peninsula and a unique



place where trisea namely the Indian Ocean, Arabian Sea and Bay of Bengal confluences, It located between 8°03' to 8°35' North latitude and 77°15' to 77°36' East longitude. The total Geographical area of this district is 1672 square kilometer. As per the Census 2011, the total population of this district was 1870374 out of which, 926345 males and 944029 females. The density of population was 1119 per sq.km which is the highest next to Chennai District in

Tamil Nadu State.

The District was named after the Goddess Kanniyakumari a virgin and incarnation of Parvathy. The consort of Lord Shiva. It has been a great centre for art, culture and religion for centuries. In the sangam literature, poets in elegant verse extolled the ambience of this place presenting on one side as a tourist centre and on the other a holy place.

This District was bounded by Tirunelveli district on the North and the East, The Indian ocean on the south, Gulf of Mannar on the SouthEast. Kerala State on the North West and the Arabian Sea on the west. By its very location, the District occupies a unique place amongst the districts of Tamil Nadu. It is the only place in the entire world where one can witness both the sun rise and the sun set. It has a coastal line of 71.5 kms stretched on three sides. This small district is famous for its vast green stretches of paddy fields, coconut groves, Rubber garden and luxurious lush green forests and the rare earth of the western sea shore and stretched valley mountain of the Western Ghats.

The district is divided into two Revenue Divisions namely **Padmanabhapuram** and **Nagercoil** having the headquarters at Thuckalai and Nagercoil respectively. There are Six Taluks namely, **Agastheeswaram, Thovalai, Vilavancode, Kalkulam, Killiyoor and Thiruvattar**. This district owns one Corporation is **Nagercoil**, Three Municipalities i.e. **Padmanabhapuram, Colachel and Kuzhithurai** and nine development blocks. Six blocks Melpuram, Munchirai, Killiyoor, Thiruvattar, Thuckalai and Kurunthancode form a part of Padmanabhapuram Revenue Division and the remaining three Agastheeswaram, Rajakkamangalam and Thovalai come under Nagercoil Revenue Division. There are **55 Town Panchayats** in this district. And also the District comprises in six Assembly segments and one Parliament Constituency.

AGRICULTURE:

The District is purely Agriculture oriented and its economy solely depends on Agricultural production and its allied activities. Indeed, it is one of the most industrially backward districts in Tamil Nadu State. Based on the Topography, the District is divided into three mountainous terrain, plain lands and undulating valley. In



the hilly tracks of Western Ghats plantation crops like rubber, coffee, tea, pepper, gloves, spices, coconut, tapioca and horticultural crops like mango, pineapple and jackfruits are raised, where as in the plain lands, paddy, banana, coconut and vegetables are grown. Paddy is the most essential food crop of the District and it is extensively cultivated in 11954 (Gross) hectares. Among the commercial crops, rubber, coconut cashew and pepper occupy the major area. Dams, Government Canals, Canals fed with tank are the major sources of

irrigation. **Petchiparai, Perunchani, Kodayar, Pattanamkal, Neyyar** are the main water systems of this District.

INDUSTRIES:

In fact as far as Industrial Development is concerned, this District is one of the most Industrial Backward Districts in the State. The District has no major industries except **Indian Rare Earths Ltd.**, A Government of India enterprise at Manavalakurichi, Kannya **Spinning Mill** the co-operative sector at Aralvaimozhi and Nagammal Mills Private sector at Nagercoil, Tapioca Flour, Wheat Flour Mill, in Cape Flour Chunkankadai and **coir industry** at Ammandivilai, Gloves factory at Konam and Anandhanadarkudi and some big and small **Fishnet factories** in private sector. **Forty two fishing centres** are located in the sea shore. Next to Agriculture, people are engaged in fishing. A meager 1% of the population is engaged in **handloom weaving** occupation which is also dwindling year after year less wage when compared with the other occupation. **Coir manufacturing** is also to be mentioned. Palmgur production is almost dwindled in view of scarce palmyrah climbers and reduced palmyrah crop area in this district. As a major source of private sector of employment more than 30000 female employees are employed in the **cashew nut** processing of roasting, shelling, peeling and grading.



A **Hydro Electric Power Generating Project** is located in **Kodayar** and **wind Mill**



Energy generated at **Aralvaimozhi** supplement the energy needs of this district. It is under the consideration of the Government, to establish a Rubber Park at Chenbagaramanputhur and preliminary works commenced. It will accelerate the growth of the economy of Kanniyakumari.

EDUCATION:

There are many Educational Institutions in this District which offers Primary Education to Higher Education. In Education front, this District stood first in Literacy rate in Tamil Nadu Government Medical College Asaripallam has commenced in 2003-2004, with the strength of 100 students and now the college has strength of 506



students. This district has one **Government Medical College**, one **Government Ayurvedic college**, one Private Medical College, 3 Private Homeopathy Medical Colleges, 2 Private Siddha Medical Colleges, 2 Private Pharmacy College, one private Dental Medical College, 2 private physiotherapy College , 24 Private Nursing Colleges, **One Government Arts & Science College**, 26 Private Arts & Science Colleges, 29 Private Engineering

Colleges, One Deemed to be Government College and 21 Polytechnic Colleges, 261 Higher Secondary Schools, 212 High Schools, 201 Middle Schools, 412 Primary Schools and 145 Nursery and Primary Schools attributing nearly cent percent literacy in this district.

TOURISM:

Kanniyakumari district has many tourist attraction spots, which can be classified as places of interest for religious (Pilgrim) tourism, historical tourism, manmade attractions, nature tourism such as water falls, bird watching and wild life sanctuaries, medical tourism, adventurous tourism and heritage tourism.

THIRUVALLUVAR STATUE

Thiruvalluvar is the immortal poet of Tamil Nadu and has given to the world Thirukkural. The memorial statue of Thiruvalluvar is in nearby Vivekanantha rock in the sea of Kanniyakumari. The pedestal of the statue is of 38 feet height and the statue over it is 95 feet tall with a grand total of 133 feet for the entire sculpture. To help the tourists to worship the holy feet of Thiruvalluvar 140 steps are constructed inside the Mandapam. The pedestal with a height of 38 feet represents the 38 chapters in the Book of Aram in Thirukural and the statue of 95 feet on the pedestal represents the total chapters in Porul (70 chapters) and Inbam (25 Chapters). Thus the statue symbolically and artistically signifies that the theme of Porul and Inbam are based on Aram.



VIVEKANANDA ROCK MEMORIAL

The Vivekananda Rock Memorial was built in the memory of India's one of the greatest saint and Leader **Swami Vivekananda**. It is the place where he has meditated.



Swami Vivekananda has arrived to Kanniyakumari in 1892 and has mediated on this rock for two days. This was few days before his departure for Chicago to attend World Religious Conference. It is said that at this place, Goddess Parvati has blessed Swamiji and this rock has great significance religiously as well. It is the place where Goddess Kanya Kumari has done her penance. The marks of Goddess's pious feet can be seen on the rock.

Vivekananda Rock Memorial is a popular tourist monument in Kanniyakumarai; it was built in 1970 in honour of Swami Vivekanandha. A meditation hall known as Dhyana mandabamis also attached to the memorial for visitors to meditate. The memorial consists of two main structures, the Vivekananda Mandapam and the Shripada Mandapam.

KANNIYAKUMARI ECO PARK

It is located in nearby Kanniyakumari and it is an initiative taken by the department of Horticulture with a cause to "attract extra tourists, preserve a balance eco gadget and help researchers and students academically". This park is located at few kilometers far away from the roundabout at the National motorway NH-47. This enormous park covers a place of 15 acres, with numerous species of flowers and trees. The grand entrance takes you to the rock waterfalls, it further leads you through a small wooden bridge and from there Mother Nature takes you to taste its beauty in all corners.



CHITHARAL JAIN MONUMENT

Chitharal **Jain Monument**; also known as Chitharal Malai Kovil. It is situated on the Thiruchanattu Hillocks near Chitharal Village in Vellamcode, Kanniyakumari District. It is located about 64Kms from Thiruvananthapuram and 42Kms from



Kanniyakumari. It is famous for the **Rock-cut** temple. Hillock at Chitharal has a cave containing Rock-cut sculptures of Thirthankaras and attendant deities carved inside and outside dating back to 9th Century A.D. King **Mahendra Varman I**(610-640) was responsible for the Jainism influence in this region. It was converted into Bagavathy Temple in the 13th Century

A.D. The Temple is Protected Monument under the maintenance and control of Central Archeological Survey of India.

PADMANABHAPURAM PALACE

The ancient historical town Padmanabhapuram is one of the Three municipalities in the district is 55 Km south of Trivandrum, about two km east of Thuckalay and 35 km from Kanniyakumari. This town is surrounded by a fort with an area of 187 acres. The palace with an area of seven acres, is situated in the very centre on the Padmanabhapuram Fort, amidst hills, dales and rivers. The fort which was built with mud originally was dismantled and reconstructed with granite by Maharaja Marthanda Varma. Now the palace is under the control of Kerala state.



MATHOOR AQUEDUCT

Mathoor Hanging Trough is the tallest as well as the longest trough bridge in Asia, having a height of 115 feet and a length of one kilometre. The bridge has been



constructed in 1966; this bridge has become a place of tourist importance. This is situated in Mathoor hamlet of Aruvikkarai revenue village in Thiruvattar Panchayat Union; It is located about 60 km from Kanniyakumari and about 60 km from the city Thiruvananthapuram. The canal is being shouldered by 28 huge pillars.

The trough has a height of seven feet with a width of seven feet six inches. The bridge has been constructed at Mathoor across the Pahrili River (Parazhiyar) and the trough canal (Pattanamkal canal) on the bridge carries water for irrigation from one side of a hill to the other side of a hill.

COLACHEL PILLAR

Colachel Pillar is a heritage structure located in Colachel town in Kanniyakumari District. Colachel was an important Port city during Travancore Kingdom. Colachel was the location of the battle between the Travancore Kingdom and the Dutch East India Company Forces. Dutch Forces which landed at Colachel on July 1741 the reign of the Travancore King Sree Padmanabhadasa Maharajah Sree nizham Thirunal Veera Bala Marthanda Varma Kulasekhara Perumal. In the Battle of Colachel, Cap De Lannoy, the Dutch Naval Forces Commander, was captured. To commemorate this great victory of the Travancore Army over the Dutch at Colachel, the Travancore Government installed the Colachel Pillar at the very spot where the Dutch had



Capitulated to the Maharaja of Travancore. It was the first time in Indian History that an Asian Country defeated a European naval Force. The Colachel War Memorial/Victory Pillar is a Pillar of Valour and remembrance of the great Victory of Travancore Army over the Dutch Forces. The granite Pillar is Cylindrical in shape and 15 ft. in height excluding the Pedestal. The Pedestal is 10 ft. high and the whole structure is of 25 ft. It is located about 19Kms from Nagercoil, 40Kms from Kanniyakumari and 63Kms from Thriuvananthapuram.

COLACHEL HARBOUR

Colachel is already a natural harbour with water that is about 20 metres deep. Colachel is 19 km away from Nagercoil. It is the major fishing harbor in the west coast



in this district. Chinnamuttom is the main fishing harbour in Kanniyakumari District. The harbour was constructed between 1984 and 1994 by Fishermens from Chinna Muttom, Kanniyakumari and Arogyapuram on the east coast of Kanniyakumari district are mostly benefited. This harbor is located in East cost in kanniyakumari district.


MUTTOM BEACH

Muttom beach is hidden gem of Kanniyakumari district. It is the only beach with so many rocks on the shore. The light house which is about 200m from the beach is 135 years old and still functioning. It is one of the oldest light houses in Tamil Nadu. The museum explains about the origin or lighthouse and the equipment used in olden days to function the light house. The mini video hall in the museum has video of 8 min which is very informative.



UDAYAGIRI FORT

It is located on the Thiruvananthapuram - Nagercoil National Highway at Puliyoorkurichi which is 14Kms from Nagercoil and 3Kms from Thuckalay Town. This was the most important military barracks of the **Travancore rulers**. The fort was rebuilt by **Maharaja Marthanda Varma** of Travancore in the 18th Century. Enclosing an area



of about 90 acres (36 ha), including an isolated 260 feet (79m), the fort contains an old foundry which was used for casting guns. The fort is built of massive Granite blocks around an isolated hillock. De Lannoy's body was buried within the fort and a chapel was built at his burial site. De Lannoy's tombstone lies within the walls of the ruined chapel. The inscriptions on his stone are both in **Tamil** and in **Latin**. His wife and son were buried by his

side. Recently, officials of the Department of Archaeology found a **tunnel** within the fort. Presently, the fort has been turned into a bio-diversity park by the Tamil Nadu forest department, with sites of historical importance, such as De Lannoy's tomb, remaining as protected archaeological sites under the Archaeological Department of India.

VATTAKOTTAI FORT

A Coastal Fort, Vattakottai is built in 18th Century during the reign of Travancore Kingdom. It is one of the Popular sightseeing Places in Kanniyakumari. It was constructed for the Purpose of Coastal defence. This Fort was the last seaside fort that was built by Travancore Kingdom. During the rule of Travancore King **Marthanda Varma** (1729-1758) this fort was built. The Fort has been declared as a protected site and come under the administration of Indian Archeological Department.



Contrary to the name, Vattakottai Fort which means Circular Fort; the shape of this fort is rectangular. The fort is surrounded by the majestic walls of 25-26 feet height. Vattakottai Fort, presenting an impressive Architecture within its strong walls has watch towers, weapon rooms. It is constructed of Granite blocks. The walls of the Fort are carved with motifs of Fish. The fish motif was extensively used by **Pandya** Kingdom. It is located at about 7Kms from Kanniyakumari.

THIRPARAPPU WATERFALLS



Kodayar makes its descend at Thirparappu and the water falls at this place is about 13km. from Petchiparai dam. The river bed is rocky and about 300 feet in length. The water falls from a height of nearly 50 feet and the water flows for about seven months in a year. Thirparappu weir has been constructed for supplying water to the paddy fields.

On either side of the river, on the left bank of the river in between the water falls and the weir, there is a Mahadevar temple dedicated to Siva enclosed by strong fortification.

OLAKKAI WATER FALLS

Olakkai Water Falls is a natural Picturesque Waterfall situated near Azhagiyapandipuram Village of Thovalai Block.

When the falls is viewed from the distance it resembles as Pestle which in Tamil Language is called "Ulakkai". The Pathway through the Reserve Forest leads Tourists to this scenic Waterfall. The falls is up in the Middle of the forested hills (the hills of the Western Ghats) which are accessible only by foot from the base of the hills. Ollakai Water falls comprises of two Waterfalls. The Lower falls serves as a Beautiful



Picnic spot for the Tourists. The other is a higher fall and that is located uphill. To

reach Higher falls one needs to climb about 200 metres uphill from Lower falls. Visitors can neither enjoy by bathing in the Lower falls or trek further up to the Higher falls. It is located at about 20Kms from Nagercoil, 44Kms from Kanniyakumari and 82Kms from Thiruvananthapuram.

PETCHIPARAI RESERVOIR

The Pechiparai Reservoir is one among the central attractions found in Kanyakumari. It is located at about 45 km from Nagercoil; The Pechiparai Reservoir was worked amid the rule of Maharaja Sri Moolam Thirunal 1885 - 1924, over the River Kodayar, in light of the model of Periyar Dam in Madurai. The storage region is around 425.1 meters in length and has a catchment region of 204.8sq.km. Pechiparai



Reservoir is in the midst of the Western Ghats. There is a camp shed in favor of the Reservoir which goes about as a resting place for guests. The water from the reservoir is used for both irrigation of crops and for drinking purposes, which has led to conflict between farmers who want to use all the water for their crops, and local authorities, who don't have

another place to draw drinking water from, for supply to the urban areas. The dam is surrounded by hills of the Western Ghats.

DISTRICT PROFILE 2018 – 19

❖ GEOGRAPHICAL POSITION

- North Latitude Between : 8°-03' to 8° 35'
- East Longitude Between : 77° -15' to 77° - 36 '

❖ AREA & POPULATION (2011 Census)

- Area (q.Km.) : 1672
- Population : 1870374
 - Male : 926345
 - Female : 944029
 - Rural : 330572
 - Urban : 1539802
- Density : 1119
- Literate : 1548738
 - Male : 780541
 - Female : 768197
- Language spoken in the District : Tamil & Malayalam
- Workers : 679620
 - Male : 524629
 - Female : 154991
- Main Workers : 552658
 - Male : 446895
 - Female : 105763
- Main Cultivators : 12229
 - Male : 10619
 - Female : 1610
- Main Agricultural laborers : 51350
 - Male : 44394
 - Female : 6956
- Main Household Industry Worker : 21078
 - Male : 8626
 - Female : 12452
- Main Other Workers : 468001

• Male	: 383256
• Female	: 84745
➤ Marginal Workers	: 102816
• Male	: 63167
• Female	: 39649
➤ Marginal Cultivators	: 2927
• Male	: 2108
• Female	: 819
➤ Marginal Agricultural laborers	: 17212
• Male	: 13865
• Female	: 3347
➤ Marginal Household Industry workers	: 10670
• Male	: 2619
• Female	: 8051
➤ Marginal Other Workers	: 72007
• Male	: 44575
• Female	: 27432
➤ Non Workers	: 1190754
• Male	: 401716
• Female	: 789038

❖ VITAL STATISTICS

➤ Birth	: 23617
➤ Death	: 15740
➤ Infant Death	: 107
➤ Birth rate (Per 1000 Population)	: 11.05
➤ Death rate (Per 1000 Population)	: 6.2
➤ Infant Mortality rate (Per 1000 live birth)	: 6.95
➤ No. of deaths of women due to problems related to child birth	
• At the time of delivery	: 7
• During pregnancy	: 00
• After child birth (within 42 days)	: -

❖ TEMPERATURE (In Celsius)

➤ Plans	
---------	--

- *Maximum* : 34.6
- *Minimum* : 30.1
- *Hill Station*
 - *Maximum* : N.A
 - *Minimum* : N.A

❖ *RAINFALL (In mm)*

- *Normal*
 - *North East Monsoon* : 496.4
 - *South West Monsoon* : 477.4
- *Actual*
 - *North East Monsoon* : 402.8
 - *South West Monsoon* : 579.8

❖ *AGRICULTURE (In. Hec.)*

- *Total cultivated area (Hec.)* : 79043
- *Net area sowed (Hec.)* : 73079
- *Area sown more than once (Hec.)* : 5964
- *Area and production of Principal crops (2016-17)*

	<i>Area '000' (Hect.)</i>	<i>Production in '000' Tonnes</i>
• <i>Rice (Paddy)</i>	12.156	48.670
• <i>Millets & Other Cereals</i>	Nil	Nil
• <i>Pulses</i>	0.566	0.256
• <i>Sugarcane (In terms of gur)</i>	Nil	Nil
• <i>Groundnut</i>	0.030	0.058
• <i>Gingelly</i>	Nil	Nil
• <i>Cotton (bales of 170Kg lint each)</i>	Nil	Nil
- *Agricultural land Holdings (2010-2011)*
 - *Holdings (In Nos)* : 380248
 - *Area (In Hec.)* : 83394.49
 - *Average size of holdings (In Hec.)* : 0.21.9
- *FOOD CROPS*
 - *Name of the important food crops* : *Paddy, Tapioca, Plantain*

- *Important non food crops* : *Coconut, Rubber*

❖ *IRRIGATION*

➤ *Net area irrigated by (Hec.)*

- *Government Canals* : *7841*
- *Private Canals* : *NIL*
- *Tanks* : *10264*
- *Tube wells* : *3746*
- *Other wells (Dug Wells)* : *3236*

- *Other sources* : *Nil*
- *Total net area irrigated* : *25085*

➤ *Gross area irrigated by (Hec.)* : *30946*

- *Name of the Rivers* : *Pazhayar, Thamaraparani, Mullaiyar, paraliyar,*
- *Name of the lakes* : *Nil*

❖ *ANIMAL HUSBANDRY*

➤ *Veterinary Institutions*

- *Veterinary Hospitals* : *02*
- *Veterinary Dispensaries* : *49*
- *Clinical Centers* : *01*
- *Sub Centers* : *15*
- *Rural Veterinary Dispensaries* : *12*
- *Mobile unit* : *02*

➤ *Poultry Development*

- *Chicks Produced in hatcheries* : *Nil*
- *Birds sold for breeding* : *Nil*
- *Birds sold for table (for food in lakhs)* : *7.5 lakhs*

➤ *Livestock and poultry population (20th Livestock Census)*

- Cow : 72098
- Buffaloes : 1412
- Sheep : 224
- Goat : 114028

- Poultry : 934575

❖ *DAIRY DEVELOPMENT*

- *Daires* : 01
- *Milk chilling plans* : NIL
- *No. of milk co-operative societies* : 53
- *Supply of Milk per day (Liters in Lakhs)* : 0.43171

❖ *FISHERIES*

- *Length of coastal line (In Kms)* : 72
- *No. of coastal blocks* : 05
- *No. of coastal centers (Landing)* : 42
- *Marine Fish production (Tonne)* : 52048.5
- *Inland Fish Production (Tonne)* : 7981

❖ *FOREST*

- *Forest area* (In Hec.)
 - *Reserved forest* : 42778
 - *Reserved land* : 4138
 - *Unclassified forest* : 11305
- *Out turn of Forest produce*
 - *Timber (Cum)* : Nil
 - *Pulp wood (MT)* : Nil
 - *Ply wood (MT)* : Nil
 - *Sandalwood* : Nil
 - *Rubber (MT)* : Nil

- *Bamboo* : *Nil*
- *Tea green leaves (Tonne)* : *Nil*
- *Wattle bark* : *Nil*
- *Cashew (Tonne)* : *Nil*
- *Others* : *Nil*
- *Poles (Teak)* : *Nil*
- *Firewood* : *Nil*

❖ *ELECTRICITY*

➤ *Generation of electricity (In M.U)*

- *Hydro* : *194.0875m.u*
- *Wind mill (In Units)* : *454.43 m.u*
- *Thermal* : *Nil*
- *Power purchased* : *Nil*
- *Gas Turbine* : *Nil*

➤ *Consumption of electricity (In M.U) K Wh*

- *Agriculture* : *Nil*
- *Industry* : *130.601 m.u*
- *Commercial* : *163.836 m.u*
- *Domestic* : *644.991m.u*
- *Public lighting & Water works* : *77.410 m.u*
- *Sales to licenses* : *Nil*
- *Sales to other states* : *Nil*
- *Miscellaneous* : *22.151 m.u*

➤ *Rural electrification*

- *Number of pump sets energized* : *21 Nos*
- *Number of revenue villages Electrified* : *188*
- *Number of Hamlets Electrified (Including Tribal)* : *2544*

❖ *ENTERPRISES (Sixth Economics census)*

Rural

Urban

No. of enterprises

• With premises	6367	43823
• Without premises	3790	9701
• Inside House Hold	5729	26994

❖ **INDUSTRIES**

➤ No. of working factories (Registered)	: 488
➤ No. of man days worked (In Lakhs)	: 86.02
➤ No. of trade unions	: 85
➤ No. of strikes	: 1
➤ No. of lockouts	: Nil
➤ Large scale industries	: 149
➤ Medium scale industries	: 206
➤ Small scale industries	: 177
➤ Name of the important industry in the district	
1. Co-operative spinning mills, Aralvaimozhi.	
2. Nagammal spinning mill, Nagercoil.	
3. Indian rare earths, Manavalkurichy.	
4. Flour mill & Coir industry	
5. Fida filament pvt. ltd.	
➤ Name of the industrial park	: Nil

❖ **KHADI & VILLAGE INDUSTRIES**

	Production (Rs. in lakhs)	Sales (Rs. in lakhs)
➤ Khadi		
• Cotton	32.77	39.30
• Polyester	14.91	3.26
• Silk	Nil	24.49
• Yarn	-	-
➤ Village industries	182.17	341.52
➤ Total	229.85	409.20

❖ **MEDICAL & HEALTH (In Nos.)**

➤ Modern Medicine	
• Hospitals (Including T.B Hospital)	: 10
• Dispensaries	: 02

• <i>Primary Health Centres (Rural + Urban)</i>	: 47
• <i>Health Sub Centres</i>	: 267
• <i>Other Medical Institution</i>	: Nil
• <i>Beds in hospitals and dispensaries</i>	: 1916
• <i>Total Number of Doctors</i>	: 364
• <i>Total Number of Nurses</i>	: 532
➤ <i>Indian Medicine</i>	
• <i>Hospitals</i>	: 9
• <i>Dispensaries</i>	: -
• <i>Primary Health Centres</i>	: 32
• <i>Beds in hospitals and dispensaries</i>	: 7
• <i>Doctors</i>	: 37
• <i>Nurses</i>	: Nil
➤ <i>Homeopathy</i>	
• <i>Hospitals & PHC</i>	: 03
• <i>Dispensaries</i>	: -
• <i>Beds in hospitals and dispensaries</i>	: Nil
• <i>Doctors</i>	: 03
• <i>Nurses</i>	: Nil

❖ *EDUCATION*

➤ <i>Universities</i>	: 01
➤ <i>Arts & Science Colleges</i>	: 28
➤ <i>Colleges for profession education (B.Ed)</i>	: 33
➤ <i>Medicine</i>	
• <i>Allopathy</i>	: 02
• <i>Indian Medicine</i>	: 04
• <i>Homeopathy</i>	: 03
➤ <i>Engineering</i>	: 30
➤ <i>Agriculture</i>	: Nil
➤ <i>Veterinary</i>	: Nil
➤ <i>Law</i>	: Nil
➤ <i>Nursing</i>	: 23
➤ <i>Colleges for special education (Polytechnic)</i>	: 21

➤ <i>Pre primary schools</i>				: 145
➤ <i>Primary schools</i>				: 412
➤ <i>Middle schools</i>				: 201
➤ <i>High schools</i>				: 212
➤ <i>Higher secondary schools</i>				: 261
➤ <i>Teacher training institute</i>				: 7
➤ <i>ICDS</i>				: 1401
➤ <i>No. of fresh entries</i>	<i>Male</i>	<i>Female</i>		<i>Total</i>
➤ <i>I to V Std.</i>	7418	9117		16535
➤ <i>No. of students passed at</i>	-	-		-
• <i>High school (X std)</i>	11513	11781		23294
• <i>Higher secondary school (XII std)</i>	10187	12150		22337
➤ <i>No. of children never enrolled in school</i>	<i>Nil</i>	<i>Nil</i>		<i>Nil</i>

❖ *TRANSPORT*

➤ <i>Road Length (In Kms)</i>	
• <i>National Highways</i>	: 78.6
• <i>State Highways</i>	: 228.167
• <i>Major District Road</i>	: 266.30
• <i>Panchayat & Panchayat Union Road</i>	: 1689.77
• <i>District Road others</i>	: 721.577
• <i>Others (Forest road)</i>	: 36.88
➤ <i>Registered motor vehicles</i>	
• <i>Commercial</i>	: 18199
• <i>Non commercial</i>	: 275403
➤ <i>Railway length (In Kms)</i>	
• <i>Route length</i>	
• <i>Broad Gauge</i>	: 78
• <i>Meter Gauge</i>	: Nil
• <i>Track length</i>	
• <i>Broad Gauge</i>	: 78

• Meter Gauge	: Nil
No. of railway station	: 11
• No. of sea ports	: Nil
• No. of air ports	: Nil
• Name of sea ports	: Nil
• Name of air ports	: Nil
• Name of export commodity	: Cashew, Monazite, Flowers, Prawn, Banana, Coir Nylon fishnet, Cloves, Cashew kernels.
• Name of import commodity	: Raw cashew, Wood.
• Meter Gauge	: Nil

❖ COMMUNICATION

➤ Post & Telegraph (In Nos.)

• Post offices doing postal business alone	: 267
• Post offices doing post & Telegraph business	: Nil
• Telegraph offices	: Nil

➤ Telephones

• No. of Telephones in use	: 57358
• No. of public call offices (with ISD)	: 115
• No. of public call offices without ISD	: 612
• No. of Telephone Exchanges	: 44

❖ CO-OPERATION

➤ Co-operative Agricultural Development Banks	: 05
➤ Co-operative Credit Society	: 05
➤ DistrictCentralCo-operativeBanks(Incl. Branches)	: 21
➤ Urban Banks (Including branches)	: 01
➤ Primary Agricultural credit Societies	: 114
➤ Housing co-operative societies	: 19
➤ Employees co-operative Societies	: 40
➤ Milk Pro. Co.op societies	: 52
➤ Weavers co-operative societies	: 40

➤ <i>Industrial co-operative societies</i>	: 16
➤ <i>Urban co-operative Credit Societies</i>	: 03
➤ <i>Primary co-operative stores (including students co-operative societies)</i>	: 184
➤ <i>Co-operative spinning mills</i>	: 01
➤ <i>Co-operative marketing societies</i>	: 03
➤ <i>Fishing co-operative societies</i>	: 112
➤ <i>Other co-operative societies(LabourContract)</i>	: 04
• <i>District co-operative Milk Union</i>	: 01
• <i>Institute of co-operative Management</i>	: 01
• <i>District Co-operative Union</i>	:01
• <i>Agro Engineering Co-operative Society</i>	: 02
• <i>Co-operative printing press</i>	: 01
• <i>Co-operative training institute</i>	: 01
• <i>Farmer's co-operative society</i>	: 02
• <i>Non agricultural credit societies</i>	: 01
• <i>Jaggery Manufacturers Co-operative societies</i>	: 44
• <i>Social Welfare Co-operative societies</i>	: 02
• <i>Co- operative Federation</i>	: 03
❖ <i>REGISTRATION</i>	
➤ <i>No. of registration offices</i>	: 21
➤ <i>Aggregated value of property transferred</i>	: 4056.73 Crores
➤ <i>Total receipts</i>	: 192.49 Crores
❖ <i>HOUSING</i>	
➤ <i>No. of Tenements constructed by TN Housing Board</i>	: 13
➤ <i>Deputy registrar housing</i>	: Nil
➤ <i>No. of Tenements constructed by Tamilnadu Slum Clearances Board</i>	: Nil
➤ <i>No. of Tenements constructed by Police Housing Board</i>	: Nil

➤ Deputy Registrar Housing – Rural	: Nil
➤ Deputy Registrar Housing – Urban	: Nil
➤ Samathuvapuram	: Nil
➤ Total No. of Households	:
• SC	: 13542
• ST	: 1088
• Others	: 361869
➤ No. of Households below Poverty Line	: 48470

❖ SOCIAL WELFARE (In Nos.)

➤ Indra Gandhi National Old Age Pensioners	: 26998
➤ Intercaste marriage assistant Scheme	: 25
• Moovalur ramamirtham ammaiyar ninaivu thirumana schemes	: 5399
• Marriage Assistance for daughters of poor widow	: 24
• Dr.Dharmampal ammaiyar widow re-marriage assistance scheme	: 1
• Chief Minister's Girl Child's protection Scheme	: -
• Marriage of Girls below poverty line under Moovalur ramamirtham ammaiyar ninaivu thirumana schemes	: -
➤ Aid for Handicapped (2018-19)	
• Tricycle	: 10
• Wheel chair	: 10
• Artificial limb	: Nil
• Hearing aid & solar rechargeable battery	: 50
• Caliper	: Nil
• C.B chair	: Nil
• Goggles & folding stick	: Nil
• Crutches	: 60
• Scholarship	: 634

• Sewing machine	: Nil
• subsidy for bank loan	: 48
• Motor cycle	: Nil
• Assistant to DA to DA marriage	: Nil
• Assistant to ortho marriage	: 5
• Assistant to Blind Marriage	: 1
• Free bus pass	: -
• Modular artificial limp (CMCHIS)	: 79
• Reader allowances for blind	: 76
• Petrol Sector	: Nil
• Braille Watch	: 30
• Maintenance Grant (old scheme)	: 559
• Cash award	: -
• CP Chair	: -
• Magnifire	: -
• Petrol, Scooter	: -
• Maintanance Grants (old scheme)	: 4925
• Maintanance Grants (new pattern)	: 235
• Women welfare co-operative societies	: 02
• Training centres	: 02
• Mahalir Mandram I. Group & Member	: Nil
• Women development centre (Self help groups)	: 13343
• Beneficiaries (Members)	: 201029
• Uzhavar santhai	: 02
• Youth self help groups	: 311
• Members	: 5514

❖ **NUTRITIOUS MEALS PROGRAMME**

<i>Name of programme</i>	<i>Total beneficiaries</i>
➤ <i>Noon meal programme</i>	
• <i>Puratchi Thalavier MGR</i>	<i>620013</i>
➤ <i>Supplementary Nutrition</i>	

• Programme (3 months to 36 months Children)	43602	
• Ante natal mothers		: 9685
• Post natal mothers		: 8608
• Old age pensioners programme		: 23
❖ REVENUE ADMINISTRATIVE DIVISIONS		
➤ Revenue divisions		: 02
➤ Revenue taluks		: 06
➤ Revenue Firkas		: 18
➤ Revenue villages		: 188
❖ LOCAL BODIES		
➤ Corporations		: 01
➤ Municipalities		: 03
➤ Panchayat Unions		: 09
➤ Town panchayats		: 55
➤ Village panchayats		: 95
❖ COMMUNITY DEVELOPMENT		
➤ No. of development divisions		: 02
➤ No. of block covered		: 09
➤ Population covered (Lakhs)		: 18.79
➤ Area covered (In Sq. Km)		: 1672
❖ POLICE & PRISONS		
➤ Police force		
• Local strength		: 1308
• Armed reserve strength		: 664
• Police stations including AWPS		: 37
• Police outposts		: 2
➤ Prisons		
• Central prisons		: Nil

- *Other prisons* : 03

❖ *LEGISLATURE*

➤ *Member of legislative assembly*

- *Elected* : 06
- *Nominated* : Nil

➤ *Member of Parliament (Lok sabha)* : 01

➤ *Member of Parliament (Rajya sabha)* : Nil

❖ *CINEMA THEATRES*

➤ *Permanent*

- *Air conditioned* : 07
- *Non air conditioned* : 04
- *Air cooled* : Nil

➤ *Open air theatre* : Nil

➤ *Semi permanent* : Nil

➤ *Touring* : Nil

❖ *BANKING & INSURANCE*

➤ *Bank offices*

- *Primary co-op banks* : 112
- *Urban banks* : 01
- *Co-operative primary agri rural development bank* : 05

➤ *Life insurance*

- *Offices* : 04
- *Policies issued* : 36373

❖ *NATURAL RESOURCES*

➤ *Name of the minerals found in the district*

- *Major minerals* : *Illuminate, Monazite, Zircon, Rutile, Garnet, Silimanite*
- *Minor Minerals* : *Granites, Rough stone Gravel and Earth.*

❖ *GENERAL*

➤ *Name of the important pilgrim centres*

- *Arulmigu Bhagavathiamman Temple, Kanyakumari*

- *Alankaramatha Holy Church, Kannyakumari*
- *Arulmigu Thanumalyar Temple, Suchindram*
- *Arulmigu Nagaraja Temple, Nagercoil*
- *St. Xavier Church, Kottar.*
- *Peer Mohamed Oliyullah Mosque, Thuckalay*
- *Velimalai Kumarakoil*
- *Arulmigu Bhagavathiamman Temple, Mandaicaud*
- *Arulmigu Jain Kovil, Chitharal*
- *Arulmigu Athikesava Temple Thiruvattur*
- *Arulmigu Balamurugan Temple, Vellimalai*
- *Arulmigu Boothalingasmy Temple, Boothapandy*
- *Idaividda Sahayamatha Kovil, Sahayapuram*
- *Iyya Vaikundasami Kovil, Swamithoppu*
- *Arulmigu Madhadevar Temple, Thirparappu.*
- *Arulmigu Mahadevar Kovil, Ponmanai.*
- *Arulmigu Mahadevar Kovil, Pannipagam*
- *Arulmigu Mahadevar Kovil, Thickerichi.*
- *Arulmigu Mahadevar Kovil, Thiruvaidaicodu.*
- *Arulmigu Mahadevar Kovil, Melamcodu.*
- *Arulmigu Mahadevar Kovil, Kalkulam*
- *Arulmigu Mahadevar Kovil, Thiruvithamcodu*
- *Arulmigu Mahadevar Kovil, Thirupannicodu*
- *Arulmigu Mahadevar Kovil, Thirunattalam.*
- *Arulmigu Mahadevar Kovil, Munchirai*
- *Arulmigu Mahadevar Kovil, Thirunanthikarai*
- *Arulmigu Iyappasami Kovil, Vettuvenni*
- *Arulmigu Sivan Kovil, Kalliankadu*
- *Arulmigu Awayar Amman Kovil, Sathaiyillai, Thazhakudy*
- *Arulmigu Esakkiamman Thirukovil, Muppanthal*
- *Arulmigu Murugan Kovil, Thovalai.*
- *Arulmigu Pathreswari Amman Kovil, Koottalumudu*
- *Arulmigu Mathusoothanaperumal Kovil, Parakkai*
- *Muslim Mosque, Thiruvithamcode*

- *Arulmigu Thiruvalliarpathi Kovil, Thirupathisaram.*
- *Mayamma Temple, Kanyakumari*
- *Sankarachariar Temple, Kanyakumari*
- *Guganatheeswarar Temple*
- *Murugan Koil, Marungoor*
- *Sri Venkatachalapathi Temple, Vivekanandapuram*

➤ *Name of the important tourist centres*

- *Arul Migu Bhagavathiamman Temple Kanyakumari*
- *Vivekananda Memorial Rock*
- *Thiruvalluvar Statue*
- *Gandhi Memorial*
- *Guganataswamy Temple*
- *Vattakottai Fort and Beach*
- *Nagaraja Temple*
- *Suchindram Temple*
- *Udayagiri fort*
- *Muttam*
- *Chitharal*
- *Pechiparai Dam*
- *Perunchani Dam*
- *Mathoor Hanging Bridge*
- *Padmanabhapuram Palace*
- *Ulakkaruvi Falls*
- *Thengapattanam Beach*
- *Thirparappu Water Falls*
- *Thiruvattar Temple*
- *Mondaikad Temple*
- *Sothavilai Beach*
- *Sanguthurai Beach*
- *Kalikesam*
- *Aruwikari Falls*

1.AREA AND POPULATION


1.1 AREA, POPULATION, LITERATES, SC, ST - SEXWISE BY BLOCKS

YEAR: 2018-19

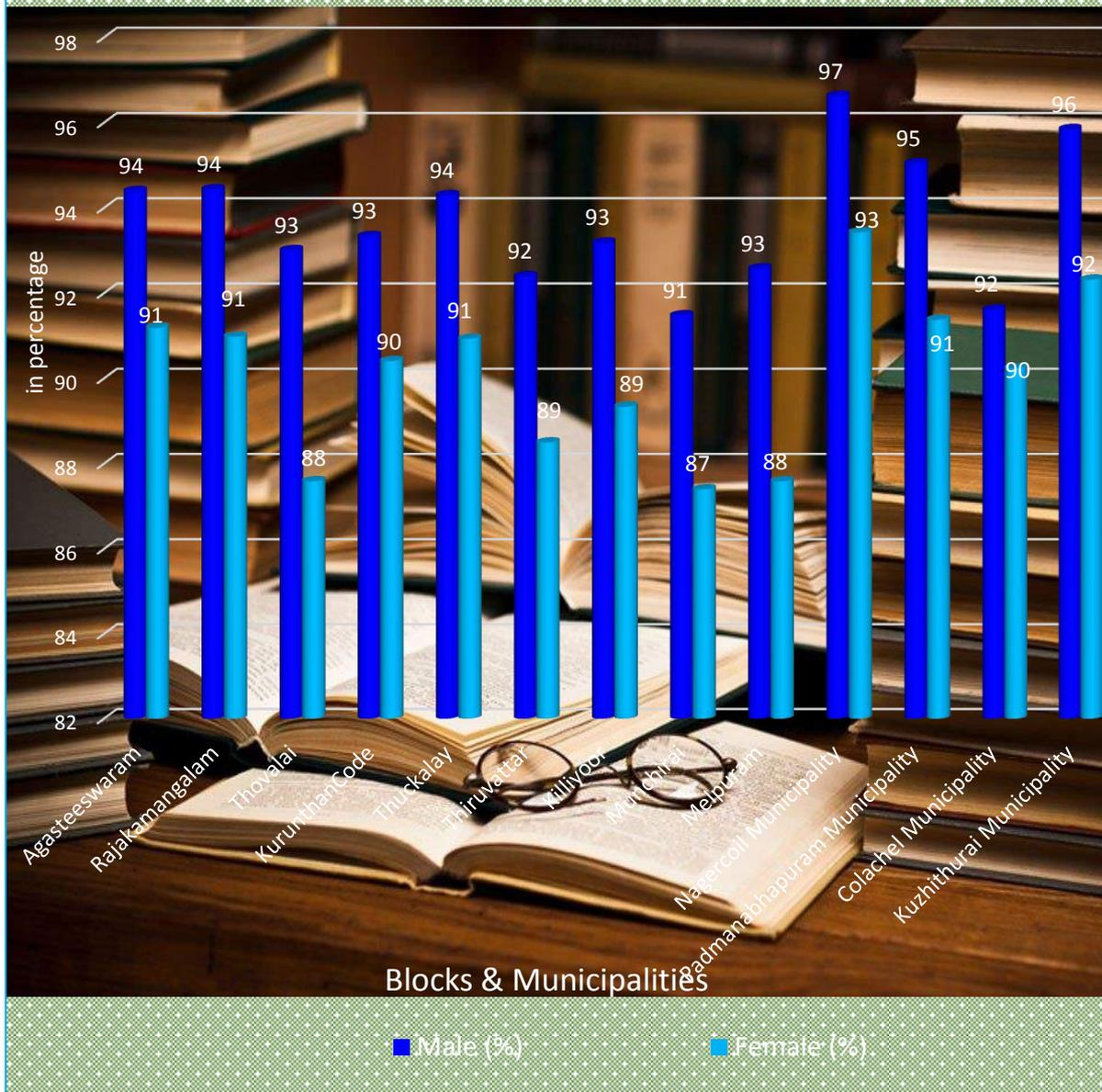
Sl. No.	Name of the Blocks/ Municipalities	Area (sq.km)	Population			Literate		
			Persons	Male	Female	Persons	Male	Female
1	2	3	4	5	6	7	8	9
1	Agastheswaram	133.1 2	161080	79923	81157	134270	67586	66684
2	Rajakkamangalam	120.1 6	166246	82532	83714	139135	70189	68946
3	Thovalai	369.0 7	120926	60056	60870	98890	50439	48451
4	Kurunthancode	106.8 5	197591	98656	98935	163288	82698	80590
5	Thuckalay	130.3 3	187865	93205	94660	157221	79156	78065
6	Thiruvattar	344.8	176681	88037	88644	144969	73594	71375
7	Killiyoor	82.7	171727	84824	86903	140658	70648	70010
8	Munchirai	72.01	199967	99244	100723	160165	81051	79114
9	Melpuram	271.8 9	197566	97106	100460	160846	81007	79839
10	Nagercoil Municipality	24.27	224849	109938	114911	194361	96454	97907
11	Padmanabapuram Municipality	6.47	21342	10518	10824	17911	8967	8944
12	Colachel Municipality	5.18	23227	11767	11460	18702	9534	9168
13	Kuzhithurai Municipality	5.15	21307	10539	10768	18322	9218	9104
TOTAL		1672	1870374	926345	944029	1548738	780541	768197

Source : Census of India 2011

TALUK WISE POPULATION



Literacy rate among Male & Female



1.1 AREA, POPULATION, LITERATES, SC, ST - SEXWISE BY BLOCKS (Contd.)

Sl.No	Name of the Blocks/Municipalities	Scheduled Caste			Scheduled Tribes		
		Persons	Male	Female	Persons	Male	Female
1	2	10	11	12	13	14	15
1	Agastheswaram	11981	5952	6029	459	228	231
2	Rajakkamangalam	9104	4506	4598	126	73	53
3	Thovalai	13413	6690	6723	389	198	191
4	Kurunthancode	7169	3605	3564	107	56	51
5	Thuckalay	5352	2663	2689	51	19	32
6	Thiruvattar	3126	1588	1538	2798	1361	1437
7	Killiyoor	2076	1015	1061	136	67	69
8	Munchirai	5248	2558	2690	142	75	67
9	Melpuram	4325	2139	2186	2688	1310	1378
10	Nagercoil Municipality	9427	4593	4834	381	165	216
11	Padmanabapuram Municipality	2264	1117	1147	1	0	1
12	Colachel Municipality	455	236	219	0	0	0
13	Kuzhithurai Municipality	309	155	154	4	2	2
TOTAL		74249	36817	37432	7282	3554	3728

Source : Census of India 2011

**1.2. POPULATION BY BROAD INDUSTRIAL
CATEGORIES OF WORKERS**

YEAR:2018-19

Sl.No	Industrial Category	District		Tamil Nadu	
		Persons	% to total population	Persons	% to total population
1	2	3	4	5	6
1	Main Workers	552658	29.55	27942181	38.73
2	Marginal Workers	126962	6.79	4942500	6.85
3	Total Workers(1+2)	679620	36.34	32884681	45.58
	a) Cultivators (Main)	12229	0.65	4248457	5.89
	b) Agricultural (Main)Labourers	51350	2.75	9606547	13.32
	c) Household Industry Manufacturing, Processing, Servicing and Repairs	21078	1.13	1364893	1.89
	d) Other Workers	468001	25.02	17664784	24.48
4	Non workers	1190754	63.66	39262349	54.42
Total (3+4)		1870374	100	72147030	100.00

Source : Census of India 2011

1.3 POPULATION BY RELIGION

(as per 2001 census)

YEAR:2018-19

SL. No.	Religions	Persons in Kanyakumari District	Persons in Tamil Nadu	Percentage(%)	
				In the District	Tamil Nadu
1	2	3	4	5	6
1	Hindus	859307	54985079	51.27	88.11
2	Muslims	70360	3470647	4.20	5.56
3	Christians	745406	3785060	44.47	6.07
4	Sikhs	31	9545	0.00	0.02
5	Buddhists	26	3265	0.00	0.01
6	Jains	77	83359	0.00	0.13
7	Other Religions	113	7525	0.01	0.01
8	Other Religions not stated	714	59344	0.04	0.10
Total		1676034	62405679	100.00	100.00

Source : Census of India 2001

1.4. POPULATION BY BROAD AGE GROUPS

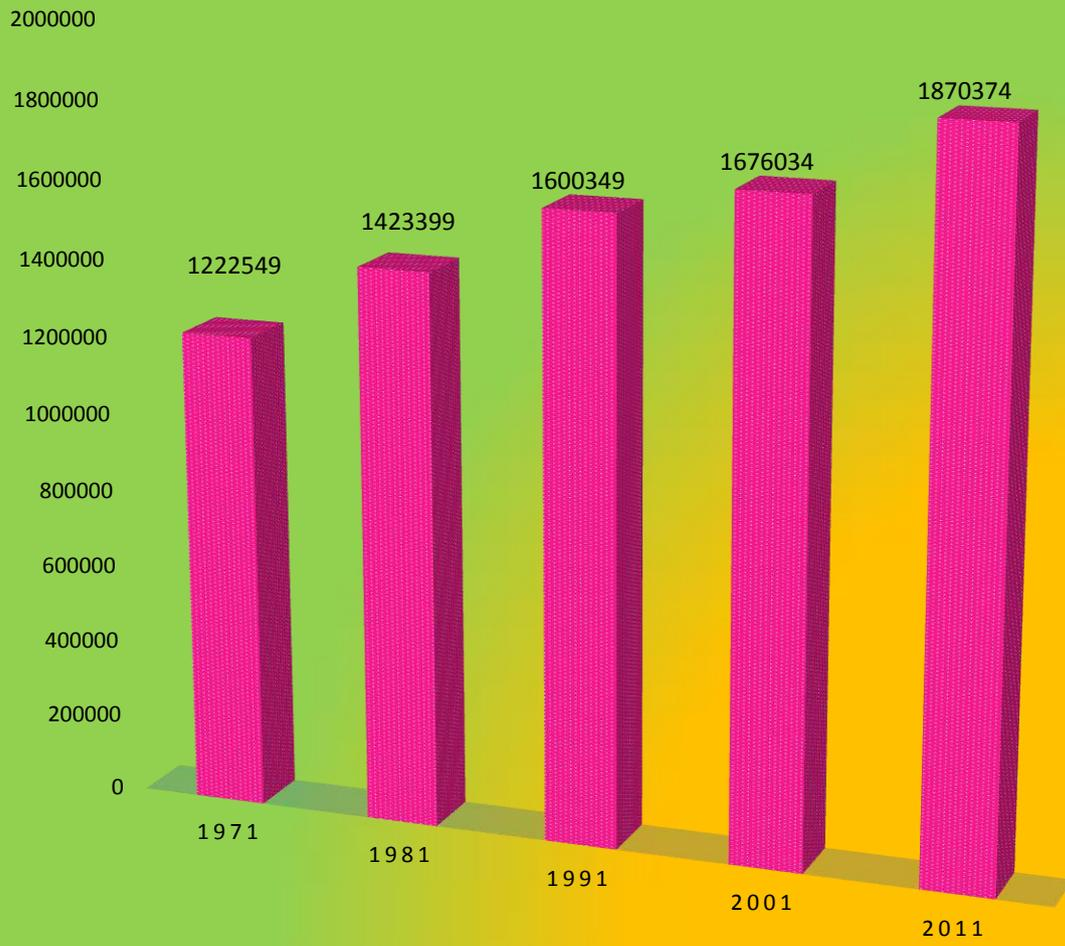
(as per 2001 census)

YEAR:2018-19

Sl.No	Age Groups	Persons in Districts (in'000')	Persons in Tamil Nadu (in'000')	Percentage to total in	
				District	Tamil Nadu
1	2	3	4	5	6
1	0-14	419	16826	25.00	26.96
2	15-29	174	6087	10.38	9.75
3	20-24	166	5917	9.90	9.48
4	25-29	154	5520	9.19	8.85
5	30-34	125	5038	7.46	8.07
6	35-39	123	4610	7.34	7.39
7	40-44	101	4054	6.03	6.50
8	45-49	102	3480	6.09	5.58
9	50-54	78	2889	4.65	4.63
10	55-59	67	2349	4.00	3.76
11	60-64	54	1940	3.22	3.11
12	65-69	43	1468	2.57	2.35
13	70-74	31	1130	1.85	1.81
14	75-79	19	686	1.13	1.10
15	80& Above	20	441	1.19	0.71
TOTAL		1676	62406	100.00	100.00

Source : Census of India 2001

COMPARISON OF POPULATION



1.5 POPULATION OF THE DISTRICT DECENNIAL GROWTH

Year: 2018-19

Period (Subject to the period of availability)	Region	Population	Percentage Variation Since previous Census
1	2	3	4
1971	Total	1222549	-
	Rural	1018144	-
	Urban	204405	-
1981	Total	1423399	16.43
	Rural	1177867	15.69
	Urban	245532	20.12
1991	Total	1600349	12.43
	Rural	1330240	12.94
	Urban	270109	10
2001	Total	1676034	4.73
	Rural	582107	(-)5.51
	Urban	1093927	304.99
2011	Total	1870374	11.17
	Rural	330572	(-)43.21
	Urban	1539802	40.76

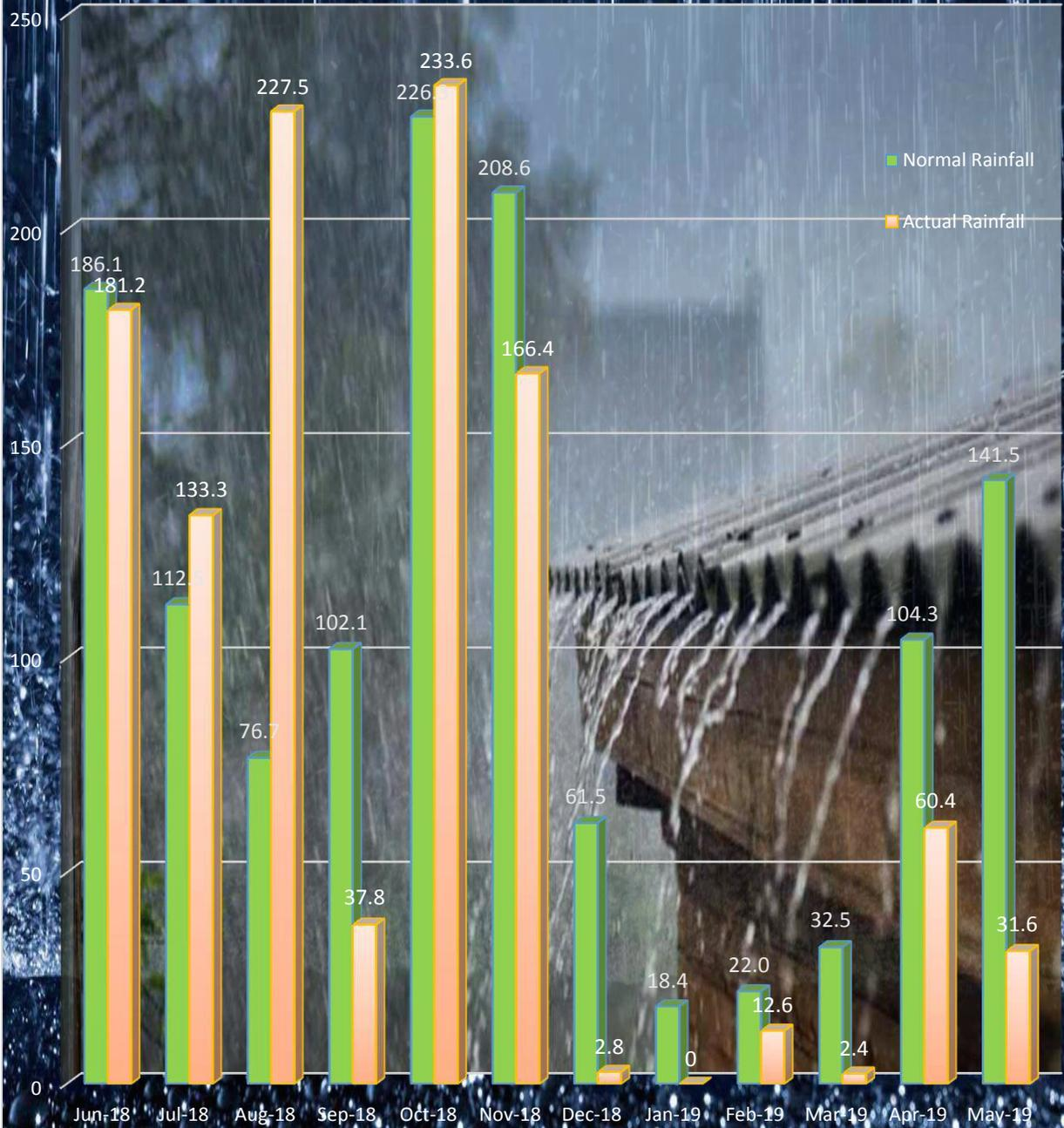
Source : Census of India 2011

1.6 SALIENT FEATURES OF 2011 CENSUS
BLOCK AND MUNICIPALITY WISE

Year: 2018-19

Sl.No.	Name of the Block/Municipality	Density per Sq. Km	Females per 1000 males	Increase in population since 2001 (%)	Literacy rate among		S.C. Population (%)	S.T. Population (%)
					Male (%)	Female (%)		
1	2	3	4	5	6	7	8	9
1	Agasteeswaram	1210	1015	10.39	94.40	91.19	7.44	0.28
2	Rajakamangalam	1383	1014	19.11	94.44	90.98	5.48	0.07
3	Thovalai	328	1014	9.22	93.01	87.59	11.09	0.32
4	KurunthanCode	1849	1003	19.70	93.34	90.41	3.63	0.05
5	Thuckalay	1441	1016	12.32	94.30	90.93	2.85	0.03
6	Thiruvattar	512	1007	9.32	92.40	88.50	1.77	1.58
7	Killiyoor	2077	1025	9.81	93.19	89.34	1.21	0.08
8	Munchirai	2777	1015	12.83	91.48	87.40	2.62	0.07
9	Melpuram	727	1035	10.04	92.58	87.59	2.19	1.36
10	Nagercoil Municipality	9264	1045	8.01	96.63	93.43	4.19	0.17
11	Padmanabhapuram Municipality	3299	1029	6.31	95.05	91.38	10.61	0.00
12	Colachel Municipality	4484	974	-2.35	91.62	90.24	1.96	0.00
13	Kuzhithurai Municipality	4137	1022	3.92	95.85	92.32	1.45	0.02
Total		1119	1019	11.60	93.65	89.899	3.96	0.39

Actual and Normal Rainfall (in mm) 2018-19



2. CLIMATE AND RAINFALL

2.1 TEMPERATURE AT SELECT STATIONS

YEAR : 2018-19

Months	Mean Maximum		Mean Minimum		Humidity			
	Normal	Actual	Normal	Actual	0830 Hrs IST		1730 Hrs IST	
					Normal	Actual	Normal	Actual
June 2018	30.6	30.3	24.7	24.1	81	87	79	86
July 2018	30.4	31.1	24.3	23.5	81	86	79	87
Aug. 2018	30.5	30.1	24.2	22.6	79	84	79	84
Sep. 2018	30.6	30.8	24.4	23.5	77	76	80	83
Oct. 2018	30.5	31.4	24.2	24.1	78	81	80	83
Nov. 2018	30.3	31.5	24.2	23.6	77	81	75	77
Dec. 2018	30.5	31.9	23.9	23.8	71	77	68	74
Jan. 2019	31.1	32.2	23.6	22.4	66	70	69	70
Feb. 2019	31.8	33.5	24.0	24.2	66	75	68	75
Mar.2019	32.4	34.1	25.3	25.1	69	70	70	70
Apr. 2019	32.8	34.6	26.3	26.8	73	73	71	74
May 2019	32.4	33.6	26.3	27.1	76	79	77	84

Source:Deputy Director General of Metrology, Chennai.

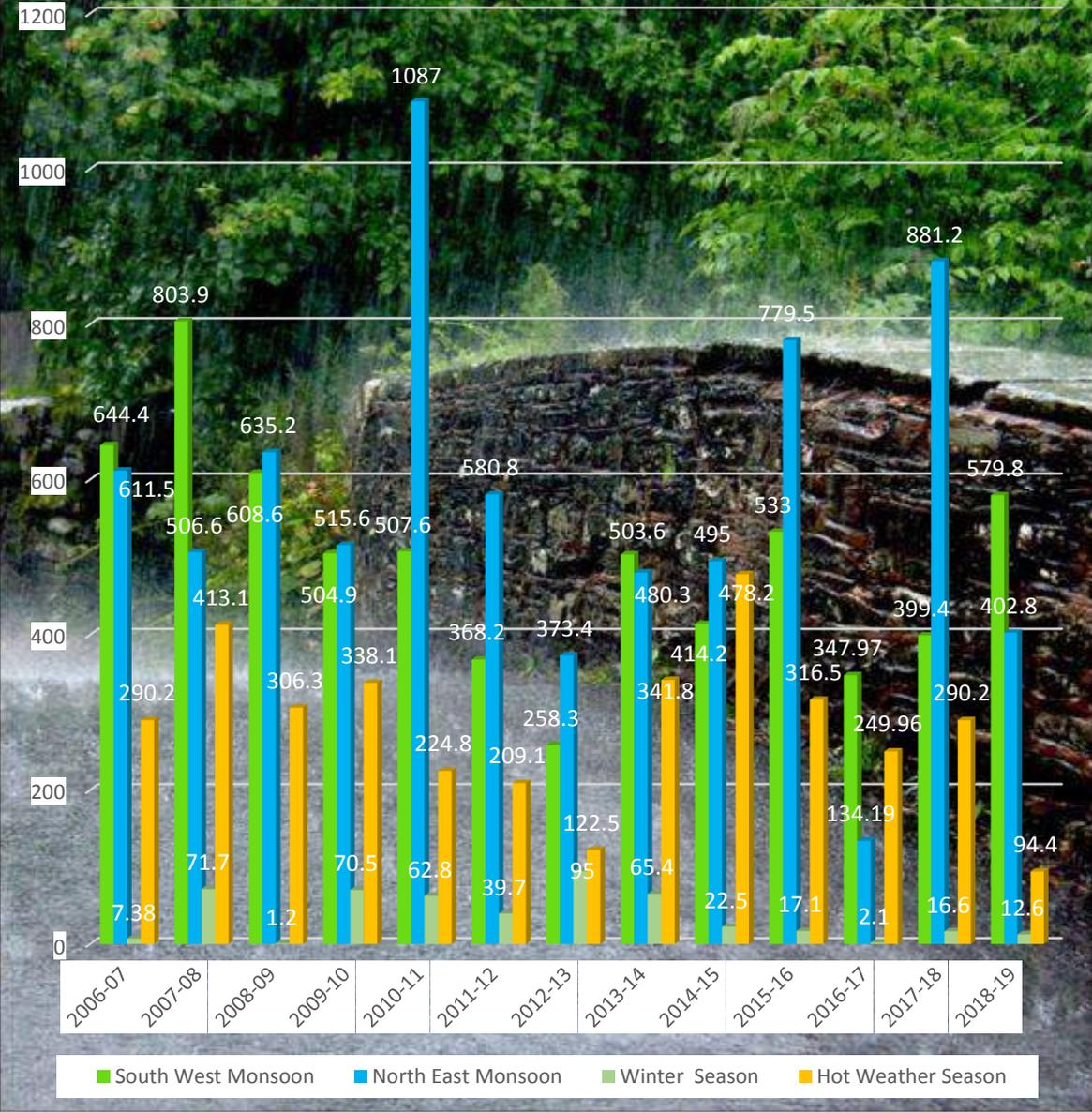
Climatological Section, RMC Chennai Normal is based on the data from 1981-2010

2.2 SEASON WISE RAINFALL

YEAR : 2018-19

District : Kanniyakumari	(in mm)			
	Actual	Normal	Deviation	% VARIATION
SOUTH WEST MONSOON				
Jun-18	181.2	186.1	-4.9	-2.6
Jul-18	133.3	112.5	20.8	18.5
Aug-18	227.5	76.7	150.8	196.6
Sep-18	37.8	102.1	-64.3	-63
Total	579.8	477.4	102.4	21.45
NORTH EAST MONSOON				
Oct-18	233.6	226.3	7.3	3.2
Nov-18	166.4	208.6	-42.2	-20.2
Dec-18	2.8	61.5	-58.7	-95.4
Total	402.8	496.4	-93.6	-18.86
WINTER SEASON				
Jan-19	0	18.4	-18.4	-100.0
Feb-19	12.6	22.0	-9.4	-42.7
Total	12.6	40.4	-27.8	-68.81
HOT SEASON				
Mar-19	2.4	42.5	-40.1	-94.4
Apr-19	60.4	104.3	-43.9	-42.1
May-19	31.6	141.5	-109.9	-77.7
TOTAL	94.4	288.3	-193.9	-67.26
GRAND TOTAL	1089.6	1302.5	-212.9	-16.35

TIME SERIES DATA- RAINFALL BY SEASONS 2006-07 to 2017-18



TIME SERIES DATA -ANNUAL RAINFALL



2.3 TIME SERIES DATA OF RAINFALL BY SEASONS

(LAST 13 YEARS)

Year :2018-19

YEAR	SWMS				NEMS				WINTER				HOT WEATHER				ANNUAL RAINFALL			
	Normal	Actual	Deviation	% Variation	Normal	Actual	Deviation	% Variation	Normal	Actual	Deviation	% Variation	Normal	Actual	Deviation	% Variation	Normal	Actual	Deviation	% Variation
2005-06	327.8	389.3	61.5	19	427.4	549.9	122.5	29	33.4	38.6	5.2	16	217.4	272.1	54.7	25	1006.0	1249.9	243.9	24
2006-07	327.8	644.4	316.6	97	427.4	611.5	184.1	43	33.4	7.38	26.02	78	217.4	290.2	72.8	33	1006.0	1553.9	547.9	54
2007-08	327.8	803.9	476.1	145	427.4	506.6	79.2	19	33.4	71.7	38.3	115	217.4	413.1	195.7	90	1006.0	1795.3	789.3	78
2008-09	327.8	608.6	280.8	86	427.4	635.2	207.8	49	33.4	1.2	32.2	96	217.4	306.3	88.9	41	1006.0	1551.3	545.3	54
2009-10	327.8	504.9	177.1	54	427.4	515.6	88.2	21	33.4	70.5	37.1	111	217.4	338.1	120.7	56	1006.0	1429.4	423.4	42
2010-11	327.8	507.6	179.8	55	427.4	1087	659.6	154	33.4	62.8	29.4	88	217.4	224.8	7.4	3	1006.0	1882.2	876.2	87
2011-12	327.8	368.2	40.4	12	427.4	580.8	153.4	36	33.4	39.7	6.3	19	217.4	209.1	8.3	4	1006.0	1197.8	191.8	19
2012-13	477.4	258.3	219.1	46	496.4	373.4	123	25	40.4	95	54.6	135	288.3	122.5	165.8	58	1302.5	849.2	453.3	35
2013-14	477.4	503.6	26.2	5	496.4	480.3	16.1	3	40.4	65.4	25	62	288.3	341.8	53.5	19	1302.5	1391.1	88.6	7
2014-15	477.4	414.2	63.2	13	496.4	495.0	1.4	0	40.4	22.5	17.9	44	288.3	478.2	189.9	66	1302.5	1409.9	107.4	8
2015-16	477.4	533.0	55.6	12	496.4	779.5	283.1	57	40.4	17.1	23.3	58	184	316.5	132.5	72	1302.5	1646.1	447.9	37
2016-17	392	347.9	-44.03	-11	545.5	134.2	-411.3	-75.4	32.5	2.1	-30.4	-93.54	101.8	249.9	148.2	146	1071.8	734.22	-337.6	-32
2017-18	477.4	399.4	-78	-16.34	496.4	881.2	384.8	77.52	40.4	16.6	-23.8	-58.91	288.3	290.2	1.9	0.66	1302.5	1587.4	284.9	21.87
2018-19	477.4	579.8	102.4	21.45	496.4	402.8	-93.6	-18.86	40.4	12.6	-27.8	-68.81	288.3	94.4	-193.9	-67.26	1302.5	1089.6	-212.9	-16.35

2.4 MONTHLY RAINFALL

YEAR: 2018-19

Month	Actual	Normal	% Deviation
June 2018	181.2	186.1	-2.6
July	133.3	112.5	18.5
August	227.5	76.7	196.6
September	37.8	102.1	-63
October	233.6	226.3	3.2
November	166.4	208.6	-20.2
December	2.8	61.5	-95.4
January 2019	0	18.4	-100
February	12.6	22	-42.7
March	2.4	42.5	-94.4
April	60.4	104.3	-42.1
May	31.6	141.5	-77.7
Total	1089.6	1302.5	-16.35



AGRICULTURE



3.AGRICULTURE

3.1.SOIL CLASSIFICATION

Year: 2018-19

<u>AGASTEESWARAM</u>		
Sl. No.	Type of Soil	Places in District
1	2	3
1	TypicUdipoammenta	Kanyakumari, Agasteeswaram, Thamaraiikulam, Dharmapuram, Azhagappapuram, Kottaram, Mathusoothanapuram
2	TypicHapludalfs	Kanyakumari, Thamaraiikulam, Kulasekarapuram, , Marungoor, Theroor, Eraviputhoor, Suchindram, Parakkai, Thengamputhur, Vadaseri, Kottaram Azhagappapuram
3	TypicUnderthents	Kanniyakumari, Agastheeswaram, Kottaram
4	FluventicDystropepts	Thamaraiikulam, Kulasekarapuram, Theroor, Eraviputhoor, Suchindram, Parakkai, Thengamputhoor, Dharmapuram, Nagercoil, Neendakarai.B, Madusoothanapuram
5	TypicDyssttropepts	Marungoor, Azhappapuram, Kottaram, Vembanoor
6	UdicRdodudalfs	Ddharmapuram, Vadasery, Neendakarai.A, Neendakarai.B, Madusuthanapuram
7	UdicHapludalfs	Dharmapuram, Neendakarai.A, Neendakarai.B
8	AquicHapludalfs	Vadiveeswaram, Nagercoil, Vembanoor

KALKULAM

Sl. No.	Type Of Soil	Places in District
1	2	3
1	TypicDystropets	Kappiarari, Valvachagostam, Attoor, Thuckalay, Kalkulam, Kothanallur, Mecode, Aruvikarai, Thiruvattar, Ponnmanai, Aloor, Eraniel, Thalakulam, Kadiyapattanam, Manavalakurichi, Colachel Town, Colachel, Thiruvithamcode, Viyanoor, Velimalai, , Thumpodu, Churulacode, Villukuri, Kuruthencode, Lakshmipuram, Padmanabhapuram Town
2	AquicHapludalfo	Kappiarai, Valvachagostam, Thuckalai, Kalkulam, Kothanallor, Thirparappu, lloor, Eraniel, Thalakulam, Kadiapattinam, Manavalakuichi, Colachel Town, Colachel, Thiruvithamcode, Churulocode, Kurunthencode, Lakshmipuram, Padmanabhapuram Town,
3	UdicEhodudalfo	Attor, Mecode, Thiruvattar, Thirparappu, Ponmani, Kadiyapattinam, Manavalakurchi, Colachel Town, Colachel, Viyanoor, Churulode, Lakshmipuram,
4	UdicHapludalfe	Attoor, Thuckalay, Thiruvattur, Ponmani, Aloor, Kadiyapattinam, Velimalai, Thumpodu, Kurunthencode.
5	Lithic Udorthents	Mecode, kadiapattnam, Manavilakuruchi, Colachel Town, Colachel,
6	FluventicDystripepte	Lakshimipuram
7	TypicUdipsaments	Colachel Town, Colachel, Lekshmipuram

THOVALAI

Sl. No.	Type Of Soil	Places in District
1	2	3
1	Typic Dyatipspts	Thovalai, Chembagramanputhuoor, Thirupathisaram, Thazhakudy, Annanthapuram, Aralvaimozhi
2	Fluvantic Dystropepts	Thovalai, Chenbagaramanputhuoor, Thirupathisaram, Thazhakudi, Azhagiapandipuram, Ananthapuram
3	Typic Hapludalfs	Thovalai, Chenbagaramanputhur, Thirupathisaram, Thazhakudi, Boothapandy, Esanthymangalam, Chiramadam, Derisanamcopu, Arumanalloor, Erachakulam, Aralvaimozhi
4	Lithic Ustorthents	Chenbagaramanputhuoor, Boothapandy, Eesanthimangalam, Chiramadam, Derisanamcopu, Azhagiapandipuram, Erachakulam,
5	Paralithic Ustorthents	Esanthimangalam, Cheramadam, Derisanamcopu, Azhagiapandipuram, Erachakulam,
6	Hills and forest	Chiramadam,
7	Hills	Arumanalloor, Erachakulam,
8	Udic Hapludalfs	Thovalai, Derisanamcopu, Arumanalloor, Aralvaimozhi,
9	Typic Ustropets	Aralvoimozhi

VILAVANCODE		
Sl. No.	Type Of Soil	Places in District
1	2	3
1	TypicDystropepts	Kollancode, Ezhudesam,Painkulam,Arudesam, Methukummal, Kunnathoor, Nalloor, Pacodu, Vilavancode, Edaycode, Arumanai, Kalial, Keezhmidalam,Midalam,Palugal, Keelkulam, Killiyoor, Nattalam, Kulapuram,Anducode, Vellamcode, Mancode, Palloor.
2	UdihapludalFs	Kolemcode, Ezhudesam,Painkulam,Arudesam, Methukummal, Kunnathoor, Nalloor, Kezhmidalam, Killiyoor, Nattalam, Kulapuram, Vellamcode,
3	ParlithicUderthents	Kollemcode, Ezhudsam, Painkulam,Arudesam, Vilavamcode, Arumanai, Kulapuram,Anducode.
4	AuicHapludalFs	Methukumal, Kollemcode, Painkulam,Arudesam, Methukummal,Kunathoor, Nalloor, Pacode, Vilavamcode, Palukal, EdaicodeArumanai, Midalam, Keezhkulam, Killiyoor,Kulapuram, Anducode, Vellamcode,Mancode, Paluoor
5	UdichepludalFs	Nalloor, Vellamcode,
6	Lithic Udorthents	Nalloor, Vilavancode, Arumanai,Kalial, Anducode, Vellamcode, Mancode.
7	ParalithicDystropepts	Pacode, Palugal, Edaycode, Kaliyal, Anducode, Moncode,
8	Typic	Arumanai, Velamcode, Mangodu, Kaliyal
9	MallicDyestopents	Arumanai, Mangodu,Kalial

Source : Hand Book of Tamilnadu

3.2 LAND UTILISATION (Area in Hectares)

Year: 2018-19

Sl. No.	Classification	Agastee swaram	Rajakkaman galam	Thovalai	Kurunthan code	Thuckalay
1	2	3	4	5	6	7
1	Reserve Forest	795	-	20856	813	291
2	Barren and Uncultivable uses	535	463	1658	135	709
3	Land put to Non-Agricultural uses	4937	4644	5663	2563	3309
4	Cultivable Waste	3	-	142	50	2
5	Permanent Pastures and Other Grazing Land	99	-	2	-	-
6	Land Under Miscellaneous Tree Crops and Groves not included in Net Area Sown	48	99	105	68	14
7	Current Fallow	235	166	244	37	99
8	Other Fallow Land	722	527	495	176	87
9	Net Area Sown	6808	7674	7742	7361	9169
10	Total Geographical Area	14182	13573	36907	11203	13680
11	Gross Cropped Area	8782	8656	9932	8054	9223
12	Area sown more than once	1974	982	2190	692	55
13	Irrigated Area	7266	5472	6762	3484	2869

3.2. LAND UTILISATION (contd.)


(Area in Hectares)

Year: 2018-19

Sl.No	Classification	Thiruvattar	Munchirai	Melpuram	Killiyoor	District Total
1	2	3	4	5	6	7
1	Forest	19704	-	11696	-	54155
2	Barren and Uncultivable uses	241	33	91	136	4001
3	Land put to Non-Agricultural uses	2095	1421	3113	1740	29485
4	Cultivable Waste	26	12	28	-	263
5	Permanent Pastures and Other Grazing Land	-	-	-	-	101
6	Land Under Miscellaneous Tree Crops	22	28	36	66	486
7	Current Fallow	5	220	170	725	1901
8	Other Fallow Land	14	519	819	370	3729
9	Net Area Sown	12373	4968	11236	5748	73079
10	Total Geographical Area	34480	7201	27189	8785	167200
11	Gross Cropped Area	12373	4974	11269	5780	79043
12	Area sown more than once	-	6	33	32	5964
13	Irrigated Area	1567	703	1194	1629	30946

Source : 'G' Return Fasli 1428 (2018-19)

LAND UTILISATION



Comparison of cropped area of paddy for the last 7 years.

SI. NO	Crop	2012-13	2013-14	2014-15	2015-16	2016-17	2017-18	2018-19
1	Paddy (Kar)	5976	7023	6564	6472	6382	3204	5925
2	Paddy (samba)	6435	6596	6610	6485	5774	6310	5953
	Paddy (Kodai)	-	-	-	-	-	114	77
3	Total (Paddy)	12411	13619	13175	12957	12156	9628	11955


3.3. AREA AND PRODUCTION OF CROPS

Year: 2018-19

Sl.No.	Crops	Area (Hec)	Production in Tonnes	Average yield Rate Kg/hec.
1	2	3	4	5
	A.FOOD GRAINS:Cereals& Millets			
1	a) Paddy Kar	6382	24901	3902
	Paddy Samba	5774	23769	4117
	b) Pulses Blackgram	566	256	453
2	B.OIL SEEDS			
	Groundnut	30	58	2018
	Coconut	23988	2100 (in lakh nuts)	8754(nuts)
3	C.FRUITs & VEGETABLES			
	Banana	6306	132648	21038
	Mango	1297	4225	3256
	Jack	582	1142	1964
	Cashew	1082	448	414
	Tapioca	1403	44520	31726
	Tamarind	917	1784	1945
	Pine apple	57	2090	36514

Source: Season and crop report of Tamilnadu (2016-17)

Area under principal crops



3.4. AGRICULTURAL IMPLEMENTS AND MACHINERY

YEAR: 2018-19

Sl.No.	ITEM	Year 2004 (In number)
1	2	3
	MANUALY OPERATED IMPLEMENTS	
	a. Seed cum fertilizer drill	-
	b. Interculture equipment	11
	c. Rice planter	3
	d. Thresher	130
2	ANIMAL OPERATED IMPLEMENTS	
	a. Winnower	23
	b. Wooden plough	878
	c. Steel plough	72
	d. Cultivator	26
	e. Disk Harrow	48
	f. Seed fertilizer drill	2
	g. Leveller	78
	h. Wet land puddler	86
	i. Sugarcane crush	1
	j. Cart	150
k. Ghanis	56	
3	PLANT PROTECTION EQUIPMENTS SPRAYERS/ DUSTERS OPERATED BY	
	a. Manual	75
	b. Power	24
	c. Tractor	-
	d. Manual	14
	e. Animal	-
4	IRRIGATION EQUIPMENTS (Water lifting devices)	
	a. Diesel Engine	87
	b. Electric pump	330
	c. Drip	6
	d. Sprinklet	4

5	TRACTOR AND OTHER POWER OPERATED IMPLEMENTS	
	a. Agricultural power tillers	7
	b. Agricultural tractors(wheeled)	85
	c. Crawler tractor	12
	d. Mould Board plough	12
	e. Cultivator	29
	f. Disc harrow	22
	g. Rotavator	-
	h. Seed fertilizer drill	1
	i. Planter	-
	j. Leveller	1
	k. Potato diggers	-
	l. Combine harvester tractor operated	2
	m. Combine harvester self propelled	-
	n. Trailers	24
	o. Power operated paddy thresher	35
	p. Power operated wheat thresher	-
	q. Power operated Multi crops	-
	r. Maize sheller	1
s. Sugarcane crusher	-	
t. Reapers	1	
u. Rice planter	-	
6	EQUIPMENTS FOR LIVESTOCK AND POULTRY	
	a. Incubators/ Breeders	2
	b. Milking machine	3
	c. Hay harvesting machine(Straw reaper)	10
	d. Hay harvesting machine(Forage harvester)	8
	e. Stationary baler	-
	f. Chaff cutter(Manually)	33
	g. Chaff cutter(Animal operated)	-
	h. Chaff cutter(Power operated)	-
7	HORTICULTURE TOOLS	
	a. Hand tools	14436
	b. Power operated tools	-

Source : 17th quinquennial Livestock Census

3.5.NUMBER AND AREA OF OPERATIONAL LAND HOLDINGS

Year: 2018-19

Size Class of Holdings (Hectares)	Number of operational Holdings					Area operated(Hectares)				
	S.C.	S.T.	OTHERS	INSTITUTIONAL	TOTAL	S.C.	S.T.	OTHERS	INSTITUTIONAL	TOTAL
1	2	3	4	5	6	7	8	9	10	11
Below 0.5	2313	37	419708	3246	425304	282.744	3.54	48724.927	528.596	49539.807
0.5- 1.0	97	1	15494	421	16013	69.473	0.51	10555.351	285.625	10910.959
Marginal	2410	38	435202	3667	441317	352.217	4.05	59280.278	814.221	60450.766
1.0-2.0	48	0	4712	228	4988	65.343		6306.668	310.098	6682.109
Small	48	0	4712	228	4988	65.343		6306.668	310.098	6682.109
2.0 -3.0	3	0	1212	109	1324	7.335		2861.966	264.33	3133.631
3.0-4.0	0	0	444	43	487	0		1520.02	149.867	1669.887
Semi-Medium	3	0	1656	152	1811	7.335	0	4381.986	414.197	4803.518
4.0-5.0	2	0	236	26	264	8.82		1033.776	118.255	1160.851
5.0 -7.5	0	0	234	33	267	0		1371.087	203.445	1574.532
7.5-10.0	0	0	116	15	131	0		975.696	131.51	1107.206
Medium	2	0	586	74	662	8.82	0	3380.559	453.21	3842.589
10.0-20.0	0		100	15	115			1257.067	205.545	1462.612
20.0 and above	0		48	22	70			1690.813	2771.285	4462.098
Large	0		148	37	185	0	0	2947.88	2976.83	5924.71
All Sizes	2463	38	442304	4158	448963	433.715	4.05	76297.371	4968.556	81703.692

Source : Agricultural Census 2015-2016

3.6.CONSUMPTION OF CHEMICAL FERTILISERS AND PESTICIDES

Year: 2018-19

Fertilisers (in '000' Tonne)				Pesticides		Urea ('000' Tonne)
Nitrogeneous	Phosphatic	Pottassic	Total	Dust	Liquid	
(N)	(P2 O5)	(K2 O)	(NPK)	(M.T)	(Lit.)	
1	2	3	4	5	6	7
15.117	4.909	5.450	25.476	27.92 5	9230	14.435

Source : J.D. Agriculture, Nagercoil

3.7. REGULATED MARKETS

Year: 2018 - 19

Sl. No	Regulated Markets	No. of Sub Regulated Markets	Quantity arrivals ('in M.T.') (Product wise)		Receipts (Rs.in Lakhs) (Product wise)	
			3		4	
1	2	3	4	5	6	7
1	Regulated Market, Vadasery, 612 Trivandrum Road, Nagercoil	-	1.Coconut	6854.16	Coconut	8.34
2	Regulated Market, Rajakkamanglam Eathamozhi& Post		2. Tamarind	21.81	Tamarind	0.21
3	Regulated Market, PeriyapalliSalai, ThingalNager, Neyoor Post		3. Tapioca	43.44	Tapioca	0.42
4	Regulated Market, Marthandam, Gnaramvilai, PacodePst		4. Paddy	3709.99	Paddy	5.91
5	Regulated Market, Kaliakkavilai, Kozhivilai Junction, Kulapuram Post		5. Rubber	7930.32	Rubber	110.17
6	Regulated Market, Oothukuzhivilai, Kulasekharam& Post		6. Cashew nut	1746.87	Cashew nut	93.66
			7. Ground nut	1.75	Ground nut	0.01
Total				20308.34		218.72

Source:Secretary (G), Kanyakumari Market Committee, Nagercoil.

3.8 CROP INSURANCE SCHEME

Year : 2018-19

Sl. No	NOTIFIED CROPS	NO OF FARMERS	Premium & collected (in lakhs)	No of Beneficiaries received 2017-18	Compensation during amount sanctioned in lakhs
1	Banana	866	20.5979	30	0.579
2	Tapioca	15	0.118	-	-
3	Paddy	2404	11.207	966	115

Source : JD, Agriculture, Nagercoil
DD, Horticulture, Nagercoil

3.9 SERICULTURE

YEAR-2018-19

Sl.No.	Name of the block	Area under Mulberry (in Acre)	Production of Cocoons (Kg)	Value in Rupees
1	2	3	4	5
1	Agastheeswaram	15.0	4350.000	1696500.00
2	Rajakkamangalam	14.0	3500.000	1400000.00
3	Kurunthencode	2.0	500.000	185000.00
4	Thiruvattar	16.0	4320.000	1620000.00
5	Thakalay	1.0	270.000	102600.00
6	Thovalai	32.0	9600.000	4032000.00
Total		80.0	22540.000	9036100.00

Source : Assistant Director of Sericulture, Konam, Nagercoil

IRRIGATION



4. IRRIGATION

4.1 SOURCES OF WATER SUPPLY -BLOCKWISE

Year: 2018-19

Sl.No	Name of the Block	Canals		Wells used for irrigation purpose only Dug open	Tube Wells	Wells used for Domestic Purpose only	Reservoirs	Tanks (Nos.)
		Number	Length (Km)					
1	2	3	4	5	6	7	8	9
1	Agasteeswaram	17	28	579	492	2044	0	134
2	Rajakamangalam	19	35	381	1143	3076	0	113
3	Thovalai	6	97	283	81	1384	1	272
4	Kurunthancode	1	132	508	36	3244	0	592
5	Thuckalay	3	92	51	3	3367	0	329
6	Thiruvattar	3	35	21	-	2205	2	296
7	Killiyoor	0	58	184	43	3097	0	361
8	Munchirai	2	35	90	32	3138	-	203
9	Melpuram	2	28	6	3	6163	2	323
Total		53	540	2103	1833	27718	5	2623

Source : G Return Fasli 1428 (2018-19)

4.2. ACTUAL AREA IRRIGATED BY SOURCE

(Area in Hecteres)

Year: 2018-19

Source	Number	Area Irrigated	
		Net	Gross
1	2	3	4
<u>I. Surface Water:</u>			
1. Canals			
i. Government Canals	53	7841	9337
ii. Private Canals	-	-	-
2. Tanks			
i. Large	41	1230	1671
ii. Small	2582	9034	12578
3. Flow Irrigation			
i. Major and Medium	-	-	-
ii. Minor	-	-	-
4. Lift Irrigation			
i. Major and Medium	-	-	-
ii. Minor	-	-	-
5. Ponds			
i. Lift Irrigation	-	-	-
ii. Minor	-	-	-
6. Other sources			
i. Lift Irrigation	-	-	-
ii. Flow Irrigation	-	-	-
<u>II. Ground Water</u>			
i. Public	-	-	-
ii. Private Tube wells	1833	3746	4055
iii. Dug wells	2103	3236	3306
others			

Source : G Return Fasli 1428 (2018-19)

4.3 AREA IRRIGATED BY CROPS

Year: 2018-19

Sl.No.	Crop	Area(in Hect.)	Irrigated Area
1	2	3	4
1	Paddy	11955	11955
	Other Cereals	6	-
2	Pulses	215	27
	Spices and condiments		
	1. Areca nut	274	51
	2. Cardamom	16	-
	3. Chillies	-	-
	4. Ginger	2	1
	5. Pepper	293	2
	6. Nut meg	84	-
	7. Cloves and cinnamon	780	-
	8. Curry leaves	4	1
	9. Tamarind	868	-
4	Sugar Crops	882	-
5	Fruits and vegetables	8172	4419
6	Fibre Crops	-	-
	Food oil crops		
	a)Ground nut	29	12
	b) Gingely	-	-
	c) Coconut	24574	11785
	Non food oil crops		
	a) Neem	8	-
	b) Punnai	55	-
	Medicinal crops		
	a) Coffee	56	-
	b) Tea	214	-
	c) Betal wine	10	1
	d) Cocoa	120	19
	e) Vanilla	1	-
	f)Thulasi	5	-
10	Manure crops	1974	-
11	Flowers	110	108
12	Grove varieties	244	8
	Other varieties		
	a) Rubber	28061	2552
	b)Mulberry	7	5
	c) Elavan/ Ulagu	21	-
	d)Others	3	-
	TOTAL	79043	30946

Source : G Return Fasli 1428 (2018-19)

4.4 DETAILS OF DAMS, TANKS, WELLS AND BORE WELLS

Year: 2018-19

Sl.No.	Name of the Block	Dams					Tanks			
		Catchment area	Water spread area	Height	Capacity (Million Cubic feet)	Length of canals	Water spread area	Capacity	Height	Length of canals
1	2	3	4	5	6	7	8	9	10	11
1	Peachipparai	207.2	141.17	48	4350	-	-	-	-	-
2	Perunchanni	160.2	48.65	77	2890	-	-	-	-	-
3	Chittar I	22.01	2.93	18	393	-	-	-	-	-
4	Chittar II	26.15	4.14	18	600	-	-	-	-	-
5	Poigai	7.37	78.03	42.7	104.85	-	-	-	-	-
6	Mampazhathurai yaru			54.12	44.54	-	-	-	-	-
7	Agasteeswaram Block	-	-	-	-	28	-	-	-	-
8	Rajakamangalam	-	-	-	-	35	-	-	-	-
9	Thovalai	-	-	-	-	97	-	-	-	-
10	Kurunthancode	-	-	-	-	132	-	-	-	-
11	Thuckalay	-	-	-	-	92	-	-	-	-
12	Thiruvattar	-	-	-	-	35	-	-	-	-
13	Munchirai	-	-	-	-	35	-	-	-	-
14	Killiyoor	-	-	-	-	58	-	-	-	-
15	Melpuram	-	-	-	-	28	-	-	-	-

Source : G Return Fasli 1428 (2018-19)

ANIMALHUSBANDARY



5.ANIMALHUSBANDARY

5.1 Livestock Population

Year: 2018-19

SL. No.	Classification	Numbers
1	Cattle (Cow and Buffolo)	73510
2	Goat	114252
3	Sheep	
4	Poultry	934575
Total		1122337

Source : JD, Animal Husbandary

5.2 VETERINARY INSTITUTIONS AND ANIMALS TREATED

Year: 2018-19

Source
Animal
Husbandary

Sl.No.	Name of the District.	Veterinary Institutions					Sub-centers	Other Units		Animals treated	Castration performed
		Poly-clinic	Hospitals	Dispensaries Pet Clinic)	Clinician Centers	Animal disease investigation unit		Mobile units			
1	Kanniya kumari	-	2	49	1	15	Nil	2	690827	1329	

: JD,

5.3. NUMBER OF VETERINARY HOSPITALS

Year: 2018-19

SL. NO.	Name of the District	Number of	
		Government Hospitals	Private Hospitals
1	Kanniyakumari	3	7

Source : JD, Animal Husbandary

5.4 DAIRY DEVELOPMENT

Year: 2018-19

Name of the District	Name and address of milk societies	Item	Quantity of milk Supplied per day	Value of milk Supplied (In Rs.) Lac
(1)	(2)	(3)	(4)	(5)
Kanniyakumari	Y. 152. Mylady	Milk	810	0.2106
	Y. 153 Kulasekarapuram	Milk	110	0.0286
	TYD.93 Agastheeswaram	Milk	1530	0.3978
	3960. Aralvaimozhi	Milk	5290	1.3754
	Y.39 Navalkadu	Milk	65	0.0169
	TYD.337 Arumanallur	Milk	325	0.0845
	VRD 277. Peyod	Milk	418	0.10868
	Y.207. Peruvalam	Milk	90	0.0234
	VRD 431 Pallivilai	Milk	750	0.195
	TYD 226 South Thamaraiikulam	Milk	2450	0.637
	TYD 308 Suchindram	Milk	800	0.208
	3268 Marungoor	Milk	650	0.169
	Y. 155 Thoivalai	Milk	630	0.1638
	Y. 34 Derisanamcope	Milk	1320	0.3432
	Y. 168 Erachakulam	Milk	175	0.0455
	Y.278 Arasarkonam	Milk	1030	0.2678
	VRS 77. Periyasamy Pandiyan	Milk	1320	0.3432
	Y.56 Azhappapuram	Milk	365	0.0949
	KYD 2 Lakshnipuram	Milk	130	0.0338
	KYD 37. Ayyavaikundar	Milk	110	0.0286
Y. 22 Vellamadam	Milk	948	0.24648	

5.4 DAIRY DEVELOPMENT Cont.....

Year: 2018-19

Name of the District	Name and address of milk societies	Item	Quantity of milk Supplied per day	Value of milk Supplied (In Rs.) Lac
(1)	(2)	(3)	(4)	(5)
Kanniyakumari	TYD 190. Thiruppathisaram	Milk	150	0.039
	Y.81 Thazhakudi	Milk	910	0.2366
	VRD 446. Monikettipottal	Milk	4440	1.1544
	Y.102. Perunselvavilai	Milk	1420	0.3692
	KYD. 89 Melakrishnapudur	Milk	135	0.0351
	Y9. North Thamaraiakula	Milk	270	0.0702
	TYD. 59 Nallur	Milk	310	0.0806
	TYD 138. Andarkulam	Milk	150	0.039
	KYD 23 Rajavoor Women	Milk	125	0.0325
	TYD 92, Kattupudur	Milk	120	0.0312
	KYD. 14 Rathinapuram Thidal	Milk	290	0.0754
	KYD1 Senbagaramanputhur	Milk	475	0.1235
	Y, 154 Putheri	Milk	80	0.0208
	VRD. 480 South Soorangudi	Milk	175	0.0455
	VRD 76 Puthalam	Milk	670	0.1742
	Y 249, Kattathurai	Milk	570	0.1482
	Y 124. Mulagumoodu	Milk	3700	0.962
	TYD 87. Thiruvithancode	Milk	1210	0.3146
	Y 36 Neyyoor Mekankarai	Milk	475	0.1235
	Y 276 Manavalakurchi	Milk	1085	0.2821
	TYD 155 Karuparai	Milk	710	0.1846
	VRD 81. St. Palavilai	Milk	360	0.0936
	TYD 83 Kadayal	Milk	180	0.0468
	TYD 160. Muzhichal	Milk	0	0
	KYD 80 Kuzhichal	Milk	60	0.0156
	VRD 62 Kotturkonam	Milk	390	0.1014
	VRD 118 Appicode	Milk	4850	1.261
	TYD 171 Karungal	Milk	110	0.0286
	TYD 232 Thuckalay	Milk	350	0.091
	VRD 101 Attur Harizan	Milk	50	0.013
VRD 86 Palliyadi	Milk	35	0.0091	
VRD 172 Kaliyakavilai	Milk	0	0	
	Total		43171	11.22446

Source : DR, Dairy Development, Nagercoil

5.5 POULTRY DEVELOPMENT

Year : 2018-19

SL. NO	Name of the Place	Broiler (No's)	Layer (No's)
1	Moolachenvilai	45000	NIL
2	Nalloor	1350	
3	Nagercoil	30000	
	Total	76350	

SL. NO.	Species	Poultry Production		No.of birds as on 31.3.2019
		Egg Production (No's)	Meat Production (kg.)	
1	Broiler	Nil	873952	1218702

Source : JD, Animal Husbandary

5.6 FISHERIES DEVELOPMENT AND PRODUCTION (P)

Year: 2018-19

Name and Address of Fishing centers	Inland Fish Catch (Tonne)	Marine Fish Catch (Tonne)	Number of Fisherman engaged
Arockiapram to Neerodi (42 centres)	-	52048.5	35398
All Reservoirs and Tanks	7981	-	9822

Source: AD Fisheries



6. BANKING AND INSURANCE

6.1 Commercial Banks

Year: 2018-19

Items	Deposits (in Rs.)	Advances (in Rs.)	Credit Deposit Ratio (in %)
Consolidated report of Banks in Kanniyakumari Dt Including RRB and co-op.Banks	14320.19 Crores	14493.18 Crores	101.21%

Sl.No.	Name of the Bank	Deposits (in crores)	Advances (in crores)	CDR (in %)
(1)	(2)	(3)	(4)	(5)
1	State Bank of India	4097.56	2719.72	66.37
2	Allahabad Bank	31.21	22.51	72.12
3	Andhra Bank	32.59	29.33	90.00
4	Bank of Baroda	88.58	111.21	125.55
5	Bank of India	38.59	55.71	144.36
6	Bank of Maharashtra	26.32	18.82	71.50
7	Canara Bank	1703.45	1758.21	103.21
8	Central Bank of India	222.58	268.29	120.54
9	CORPORATION BANK	72.58	152.33	209.88
10	DENA BANK	12.02	10.89	90.60
11	IDBI Bank Ltd.	63.56	98.61	155.14
12	Indian Bank	793.56	1344.21	169.39
13	Indian Overseas Bank	2117.21	1922.12	90.79
14	Oriental Bank of Commerce	23.21	23.71	102.15
15	Punjab National Bank	88.23	107.09	121.38
16	Syndicate Bank	366.21	524.12	143.12
17	UCO Bank	32.42	19.91	61.41
18	Union Bank of India	225.77	201.12	89.08
19	UNITED BANK OF INDIA	5.92	10.02	169.26
20	Vijaya Bank	66.14	123.21	186.29
21	Axis Bank Ltd.	210.15	114.12	54.30
22	Catholic Syrian Bank Ltd.	39.23	52.21	133.09
23	City Union Bank Ltd.	131.89	153.98	116.75
24	Dhanalakshmi Bank Ltd.	79	39.42	49.93
25	Federal bank	303.95	398.58	131.13
26	HDFC BANK LTD.	165.72	514.19	310.28
27	ICICI Bank Ltd.	249.12	221.63	88.97
28	KARNATAKA BANK LTD	18.54	29.13	157.12
29	Karur Vysya Bank Ltd.	105.75	99.72	94.30
30	Lakshmi Vilas Bank Ltd.	37.15	27.91	75.13
31	SOUTH INDIAN BANK	161.12	266.45	165.37
32	TamilNadu Mercantile Bank	1512.02	1481.12	97.96
33	Pandiyan Grama Bank	282.52	690.61	244.45
34	KDCC	724.23	682.12	94.19
35	TAICO BANK	85.62	55.02	64.26
36	TIIC	106.52	145.83	136.90
	TOTAL	14320.19	14493.18	101.21

Source : Lead Bank IOB

6.2 INSURANCE SCHEME

Year: 2018-19

Name of the Insurance	No. of Branches	Policies Issued	Sum Assured (Crores)	No. of Beneficiaries	Amount paid as compensation (Lac)
(1)	(2)	(3)	(4)	(5)	(6)
LIC of India (Thuckalay)	1	11431	319.73	261	446.09
LIC (Kuzhithurai)	1	9108	267.94	320	392.79
LIC Branch - II	1	7976	238.64	7976	391.033
LIC Branch - I	1	5349	164.00	269	342
The Oriental Insurance (Nagercoil)	5	32864	9.81	1210	6.78
PLI	267	1025	46.50	1025	-
RPLI	267	2643	61.88	2643	-
National Insurance	1	18600	-	1350	737.87
United India Insurance	4	98533	-	108386	1772

Source : Concerned Insurance Companies

7.1 CO-OPERATIVE SOCIETIES

Year: 2018-19

Sl.No	Type of society	No. of Societies	Membership	Share Capital (in lakhs)	Working Capital (in lakhs)	Loan (Rs.in Lakhs)			No. of Employees
						Advanced	Out standing	Overdue	
1	D.C.Co-Bank	1	516	4147.91	100490.00	56952.00	57265.00	2133.00	126
2	PAC.BANK	115	427000	8567.00	102016.00	80986.00	77098.00	2564.00	1216
3	Urban BANK	1	12660	52.45	2749.50	2736.99	970.22	45.91	2
4	Co op wholesale stores	--	--	--	--	--	--	--	--
5	Dist.Co op Union	1	672	10.00	--	--	--	--	2
6	Institute of Co op Management	1	--	--	--	--	--	--	1
7	Co op Printing Press	1	516	10.12	27.03	--	--	--	19
8	Co op Hospital	--	--	--	--	--	--	--	--
9	Farmers Service Co op Societies	--	--	--	--	--	--	--	--
10	Co op Pri. Agrl .Rural Dev .Bank	5	24117	178.39	3293.91	3271.54	2986.54	419.46	20
11	Non Agl .Cre. Societies	1	527	8.20	75.00	37.35	44.47	2.65	6
12	Employes C.Th. & Credit Societies	40	28174	4219.13	27441.82	10125.98	27808.73	310.78	87
13	Urban Co oop .Soci	3	11235	168.59	4192.52	4331.85	3146.34	118.80	6
14	Co -op Milk Societies	--	--	--	--	--	--	--	--
15	Co -op Marketing Societies	3	18105	21.51	236.60	150.33	118.23	10.54	75
16	Primary Co-op Stores	112	10645	13.10	26.34	--	--	--	26
17	Students Co-op Store	10	1433	0.54	--	--	--	--	--
18	Spl type of Societies	4	2377	0.60	4.54	--	--	--	7

Source : Joint Registrar of Co-operative Societies, Nagercoil.



***CIVIL
SUPPLIES***



8. CIVIL SUPPLIES

8.1 Fair Price Shops

Year: 2018-19

Sl.No.	Name of the District	No. of Shops									
		T.N.C.S.C Ltd.		Co-Operative		Women FPS/Others		others		Total	
		Full Time	Part Time	Full Time	Part Time	Full Time	Part Time	Full Time	Part Time	Full Time	Part Time
	Kanniyakumari	102	36	447	114	24	0	37	9	610	159

8.2 QUANTUM OF ESSENTIAL COMMODITIES DISTRIBUTED AND THEIR RETAIL PRICES

Year: 2018-19

Sl.No	Name of the Commodity	Issue Price per (Kg.)	Scale of Supply
1	2	3	4
1	Rice	Priceless Rice	1 Unit -12kg per card 1 ½ unit -14kg 2 unit -16 kg 2½ unit -18 kg 3 to 4 unit - 20 Kg. Above 4 unit - 5 Kg.
2	Wheat	Priceless wheat	District Head Quarters - 10Kg / Card Other areas - 5 Kg / card
3	Sugar	(Rs.13.50 AAY cards) Rs. 25 for General	1 unit 500 gms Maximum 2 kgs per card (Additional 3Kgs for Sugar card holders)
4	Kerosene	Rs.14.00 / litre	<u>1.Family Card without Gas Cylinders</u> 10 Litres - District Head Quarters 6 Litres - Municipality 5 Litres - Town panchyat 3 Litres - Village panchyat <u>2.Family Card with one Cylinder</u> 3 Litres per Card <u>3.Family Card with two Cylinder - Nil</u>
5	Toor Dhall	Rs. 30/-	1 Kg per card
6	Palm Oil	Rs.25 / litre	1 packet / card

Source: District Supply Office, Nagercoil.

8.3 NO.OF RATION CARDS

Year: 2018-19

Sl.No.	Details	No. of Ration Cards
1	2	3
1	Rice	465118
2	AAY	62295
3	Sugar option cards	5096
4	None cards	177
5	Police and Forest cards	1800
6	OAP	3212
7	ANP	76
District Total		537774

Source: District Supply Office, Nagercoil.

8.4 QUANTITY SUPPLIED

Year: 2018-19

Sl.No	Items	Quantity Supplied (Allottment and supplies)	
		3	4
1	Rice (Tonne)	8199.742	8089.744
2	Sugar (Tonne)	766.064	735.206
3	T.Dhall (Tonne)	526.102	365.750
4	Kerosene (Kilo Litre)	498.104	479.657
5	Wheat (Tonne)	558.179	553.110
6	Palm oil (Kilo Litre)	401622	389165

Source: District Supply Office, Nagercoil.

8.5 NO. OF L.P.G. CONNECTIONS

Year : 2018 - 19

Sl.No.	Name of the Agencies	Government L.P.G. Connections		Private L.P.G. Connections	
		Single	Double	Single	Double
1	2	3	4	5	6
1	Sri Murugan Gas services, Krishnankoil, Nagercoil	3673	16906	-	-
2	Sakthi Gas Agencies Vadasery	14432	16697	-	-
3	Yes. Yes .Yen Gas agency, Kanyakumari & Suchindrum	906	193	-	-
4	Chitra Gas Agency Nagercoil	950	430	-	-
5	Vivekha gas agency, Nagercoil	12435	13948	-	-
6	Anand gas agency	2352	834	3566	11559
7	JSR Gas Links Colachel	23687	10190	-	-
8	Jay Gas Agency Marthandam	13764	14003	-	-

Source: Concerned Gas Agencies.

8.6 NO. OF PERSONS WAITING FOR L.P.G. CONNECTIONS

Year: 2018 -19

Sl.No	Name of the Blocks/Municipalities	Government L.P.G. Connections		Private L.P.G. Connections	
		Single	Double	Single	Double
1	2	3	4	5	6
1	Sri Murugan Gas services, Krishnankoil, Nagercoil	Nil	Nil	Nil	Nil
2	Sakthi Gas Agencies Vadasery	Nil	Nil	Nil	Nil
3	Yes. Yes .Yen Gas agency, Kanyakumari & Suchindrum	Nil	Nil	Nil	Nil
4	Chitra Gas Agency Nagercoil	Nil	Nil	Nil	Nil
5	Vivekha gas agency Nagercoil-1	Nil	Nil	Nil	Nil
6	Anand gas agency	Nil	Nil	Nil	Nil
7	JRS Gas Links Colachel	Nil	Nil	Nil	Nil
8	Jay Gas Agency Marthandam	Nil	Nil	Nil	Nil

Source: Concerned Gas Agencies.



Communication



9. COMMUNICATION

9.1 POST OFFICES DOING POSTAL BUSINESS ONLY

Year: 2018 -19

Sl. No.	Name of the Blocks/Municipalities	Post Office doing Postal business Only(Nos.)
1	2	3
Blocks		
1	Agasteeswaram	33
2	Rajakkkamangalam	26
3	Kurunthancode	27
4	Thovalai	22
5	Killiyoor	25
6	Thuckalay	30
7	Melpuram	35
8	Munchirai	20
9	Thiruvattar	22
Municipalities		
10	Nagercoil	15
11	Colachel	2
12	Padbanabhapuram	4
13	Kuzhithurai	6
District Total		267

Source : Senior Superintendent of Head Post Office, Nagercoil

9.2 POST OFFICE DOING POST AND TELEGRAPHIC BUSINESS

Year: 2018- 19

Sl. No.	Name of the Blocks/Municipalities	Post Office doing postal & Telegraphic Branches (Nos.)
1	2	3
Blocks		
1	Agastheeswaram	-
2	Rajakkamangalam	-
3	Kurunthancode	-
4	Thovalai	-
5	Killiyoor	-
6	Thuckalay	-
7	Melpuram	-
8	Munchirai	-
9	Thiruvattar	-
Municipalities		
10	Nagercoil	-
11	Colachel	-
12	Padmanabhapuram	-
13	Kuzhithurai	-
Total		-

Source: Senior Superintendent Head Post Office, Nagercoil.

9.3 TELEGRAPH OFFICE

Year: 2018- 19

	Name of Municipalities	No. of Telegraph Office	No. of customer Service Centres
1	2	3	
1	Nagercoil	Nil	9
2	Padmanabhapuram		
3	Colachel		
4	Kuzhthurai		
	District Total		

Source:Senior Superintendent Head Post Office, Nagercoil.

9.4 NO.OF TELEPHONE EXCHANGES, CAPACITY AND NO. IN USE

Year: 2017 - 18

Sl.No.	Item	Numbers
1	2	3
1	Number of Telephone Exchanges	44
2	Number of Equipped Capacity	88348
3	Number of Direct Exchange	44
4	Number of Junction Lines	4710
5	Number of Telephones in use	57358

9.5. NO. OF PUBLIC CALL OFFICES ATTACHED TO EACH EXCHANGE**YEAR: 2018-19**


Sl.No	Name of the Exchange	NO. OF PUBLIC CALL EXCHANGE		
		With ISD/STD	Without ISD/STD	Total
1	ARAMBOLY	3	11	14
2	ALLOOR	1	9	10
3	ARUMANI	1	3	4
4	AZHAGAPPAPURAM	1	7	8
5	BHOOTHAPANDI	1	10	11
6	COLACHEL	3	12	15
7	CHERUVALLOOR	1	9	10
8	EATHAMOHZY	3	32	35
9	ERAVIPUTHOOR	0	5	5
10	KADAYALUMOODU	0	3	3
11	KALIACKAVILAI	6	16	22
12	KARINGAL	1	16	17
13	KATTATHURAI	2	5	7
14	KEERIPARAI	1	1	2
15	KOLLENCODE	4	6	10
16	KOTTAR	3	10	13
17	KULASEKARAM	1	20	21
18	KUZHITHURAI	6	31	37
19	LOWER KODAYAR	0	1	1
20	MANAKKAVILAI	0	8	8
21	MARTHANDAM	9	28	37
22	MOOVATTUKONAM	0	6	6
23	MUTTOM	4	28	32
24	NAGERCOIL CDOT	0	68	68
25	NAGERCOIL DLC	1	2	3
26	NAGERCOIL EWSD	16	36	52
27	NAMBALI KOLLENCODE	6	13	19
28	NEYYOOR	5	43	48
29	OLD KANNIYAKUMARI	8	6	14
30	PAZHATHOTTAM KANYAKUMARI	1	11	12
31	PAINKULAM	3	10	13
32	PATHUKANI	0	1	1
33	RAMANPUTHOOR	4	15	19
34	RAMAPURAM	3	5	8
35	SUNDAVILAI KARINGAL	3	7	10
36	SWAMYTHOPPU	1	8	9
37	THADIKKARANKONAM	0	5	5
38	THENGAMPUTHOOR	1	9	10
39	THENGAPATTANAM	2	2	4
40	THIRUVATTAR	3	21	24
41	THIRUVITHANCODE	2	3	5
42	THUCKALAY	3	33	36
43	VILLUKURY	0	3	3
44	VADASERY RSV	2	34	36
	TOTAL	115	612	727

**9.6 NO.OF PERSONS WAITING FOR
PHONE CONNECTION**

YEAR: 2018-19

Sl.No	Name of the Exchange	No. of Persons waiting for phone connection
1	ARAMBOLY	0
2	ALLOOR	0
3	ARUMANI	0
4	AZHAGAPPAPURAM	1
5	BHOORYHAPANDI	0
6	COLACHEL	1
7	CHERUVALLOOR	0
8	EATHAMOHZY	0
9	ERAVIPUTHOOR	0
10	KADAYALUMOODU	1
11	KALIAKKAVILAI	1
12	KARUNGAL	1
13	KATTATHURAI	5
14	KEERIPARAI	0
15	KOLLENCODE	4
16	KOTTAR	0
17	KULASEKARAM	1
18	KUZHITHURAI	0
19	LOWER KODAYAR	0
20	MANAKKAVILAI	1
21	MARTHANDAM	9
22	MOOVATTUKONAM	0
23	MUTTOM	1
24	NAGERCOIL CDOT	5
25	NAGERCOIL DLC	3
26	NAGERCOIL EWSD	7
27	NAMBALI KOLLENCODE	1
28	NEYYOOR	0
29	OLD KANNIYAKUMARI	0
30	PAZHATHOTTAM KANYAKUMARI	0
31	PAINKULAM	0
32	PATHUKANI	0
33	RAMANPUTHOOR	0
34	RAMAPURAM	0
35	SUNDAVILAI KARINGAL	0
36	SWAMYTHOPPU	0
37	THADIKKARANKONAM	0
38	THENGAMPUTHOOR	1
39	THENGAPATTANAM	2
40	THIRUVATTAR	1
41	THIRUVITHANCODE	0
42	THUCKALAY	0
43	VILLUKURY	0
44	VADASERY RSV	1
Total		47

ELECTRICITY



10. ELECTRICITY

10.1 No. of Power Stations

Year : 2018-19

Sl. No.	Name of the Power Stations	Year of Operation	Installed Capacity (M.W.)	Generation (M.U.)	Station Consumption (M.U)	Net unit sent out (M.U)
1	2	3	4	5	6	7
1	HydroKodayar Power House-I	1970	60 MW	144.127	0.85465	143.27235
2	Hydro Power house - II	1971	40 MW	49.9605	0.160477	49.800013

Source : S.E. Electricity Board, Nagercoil

10.2 QUANTUM OF POWER PURCHASED

Year: 2018-19

Power purchased sectors name	Power Purchased in M.U		
	Name of Circle		
	CEDC/ Central	CEDC/ North	CEDC /West
H.T. Services	Nil		

Source : S.E. Electricity Board, Nagercoil

10.3 Power Consumption Sector wise

YEAR: 2018-19

Sl.No	Sectors	Consumption (M.U)	% of the Consumption
1	2	3	4
1	Industries	130.601	12.40
2	Agriculture & Huts	-	-
3	Domestic	644.991	61.29
4	Commercial & Ty.Sy	163.836	15.56
5	Public lighting and Public Works	77.410	7.35
6	Railway Traction	13.681	1.30
7	Sales to other States	-	-
8	Miscellaneous (Including H.T)	22.151	2.10
Total		1052.67	100%

Source: Supt.Er. Kanyakumari Electricity Distribution circle, Parvathipuram.

10.4 Peak Demand and Energy Output

Year : 2018 - 19

Power Demand	Details
1	2
Maximum demand of Kanyakumari Circle	273 MVA

Source: Supt.Er. Kanyakumari Electricity Distribution circle, Parvathipuram.

10.5 Revenue from Electric Schemes and cost per unit

Year: 2018-19

Sectors	Cost per unit in Rs.	Income in Rs.in '000'
H.T. Tariff		
Tariff 1A	8.38	551910
Tariff 1B	8.65	118375
Tariff IIA	7.13	79366
Tariff IIB	9.81	14547
Tariff III	9.22	166093
L.A. Tariff		
Tariff 1A	1.75	1128170
Tariff IIA	7.75	513345
Tariff IIB	7.75	82928
Tariff IIC	6.70	52077
Tariff IIIA	5.20	13339
Tariff IIIB	7.49	484048
Tariff V	9.50	1351158
Tariff IV	-	-
Total		4555356

10.6 Transmission and Distribution of Electricity

Year: 2018-19

Sl.No.	Item	Unit (M)	Achievement
1	2	3	4
1	Transmission	-	-
2	Distribution	1052.67	100%

Source: Supt.Er. Kanyakumari Electricity Distribution circle, Parvathipuram.


10.7 Capacity of Transformers

Year:2018 - 19

		Capacity MVA
1	2	3
1	Nagercoil 110/33-11KV S.S	74.00
2	Thucklay 110/11 KV S.S	32.00
3	Kuzhithurai 110/11 KV S.S	32.00
4	Pechiparai 110/11 KV S.S	14.00
5	Munchirai 110/11 KV S.S	32.00
6	Veeyanoor 110/11 KV S.S	20.00
7	Kanyakumari 110/11 KV S.S	32.00
8	Meenakshipuram 110/11 KV S.S	26.00
9	S.R.Pudur 110/11 KV S.S	10.00
10	Thenganputhoor 110/11 KV S.S	20.00
11	Chemponvilai 110/11 KV S.S	26.00
12	Cheramangalam 110/11 KV S.S	10.00
13	Marthandam 110/11 KV S.S	20.00
14	Vallankumaranvilai 33/11 KV S.S	16.00
15	Thadikarankonam 33/11 KV S.S	08.00
16	Asaripallam 33/11 KV S.S	16.00
17	Vadaseri 33/11 KV S.S	08.00
18	Karungal 110/11 KV S.S	10.00
19	Nadaikavu 110/11 KV S.S	10.00

Source: Supt.Er. Kanyakumari Electricity Distribution circle, Parvathipuram.

Education



11. EDUCATION

11.1 UNIVERSITIES, STUDENTS AND TEACHERS AND COURSES OFFERED

Year : 2018-19

SL. NO.	Name of the University / No. of Institutions	Students			Teaching Faculty	No. of the courses offered
		Boys	Girls	Total		
1	Noorul Islam University	1903	960	2863	277	B.E,B.Tech,BBA,M.E, M.Tech,MBA,M.Sc

11.2 COLLEGES FOR GENERAL EDUCATION, STUDENTS AND TEACHING FACULTY

Sl. No.	Name of Institution	Students			Teachers
		Boys	Girls	Total	
(1)	(2)	(4)	(5)	(6)	(7)
I Government Colleges					
1	Government Arts and Science College, Nagercoil.	175	446	621	29
	TOTAL	175	446	621	29
II Aided Colleges					
1	Arignar Anna College, Aralvaimozhi	221	1006	1227	59
2	Holy Cross College, Nagercoil.	-	2490	2490	151
3	Lekshmipuram College of Arts and Science, Neyyoor.	705	1412	2117	125
4	Nesamony Memorial Christian College, Marthandam.	1247	2434	3681	86
5	Pioneer Kumaraswamy College, Nagercoil.	106	586	692	38
6	Scott Christian College, Nagercoil.	1272	2002	3274	180
7	Sree Ayyappa College for Women, Chunkankadai.	-	1417	1440	86
8	Sree Devi Kumari Women's College, Kuzhithurai.	-	1686	1417	56
9	St. Hindu College, Nagercoil.	410	1090	2097	116
10	St.Jude's College, Thoothoor.	360	1202	1450	50
11	Vivekananda College, Agastheeswaram.	365	2095	1567	101
12	Women's Christian College, Nagercoil.	-		2095	129
Total		4686	17420	23547	1177

11.2 COLLEGES FOR GENERAL EDUCATION, STUDENTS AND TEACHING FACULTY
(continued)

Year : 2018-19

Sl. No.	Name of Institution	No. of Institution	Students			Teachers
			Boys	Girls	Total	
III	Self Finance Colleges					
1	Annai Velankanni College, Tholaiyavattam, Karungal.	1	420	1192	1612	84
2	Malankara Catholic College, Kaliakkavilai.	1	725	1276	2001	124
3	Muslim Arts College, Tiruvithancode.	1	614	4363	4977	172
4	Nanjil Catholic College of Arts and Science, Kaliakkavilai.	1	227	541	768	85
5	Noorul Islam Arts and Science College, Kumarakoil, Villukuri.	1	857	766	1623	123
6	Sivanthi Adithanar College, Pillayarapuram, Nagercoil.	1	220	586	806	61
7	St. Jerome's College of Arts & Science, Ananthanadurgudi, Kanyakumari Dist.	1	385	737	1122	54
8	St. John's College of Arts and Science, Ammandivilai.	1	234	872	1106	47
9	Udaya Arts and Science College, Ammandivilai	1	299	563	862	94
10	V.T.M. College of Arts and Science, Arumanai.	1	80	200	280	33
11	Ruben College of Arts and Science, Thadikarankonam	1	55	159	214	30
12	St. Teresa Arts and Science College, Mangalakuntu	1	-	373	373	23
13	Infant Jesus College of Arts and Science for Women, Mulagumoodu.	1	-	667	667	37
14	St. Alponsa College of Arts and Science, Soosaipuram, Karungal.	1	157	630	787	48
Total		14	4273	12925	17198	1015
Constituent College						
1	Manonmaniam Sundaranar University Constituent College, Government Primary Campus, Main road, Kanniyakumari	1	153	783	936	46

11.3 COLLEGES FOR PROFESSIONAL EDUCATION, STUDENTS AND TEACHERS

Year: 2018-19

Sl. No.	Name of Institution	No. of Institutions	Students			Teachers
			Boys	Girls	Total	
MEDICAL COLLEGES						
1	Kanyakumari Government Medical College, Asaripallam	1	222	284	506	194
2	SreeMookambika Institute of Medical Science College	1	215	374	589	108
Total		2	437	658	1095	302
DENTAL COLLEGES						
1	SreeMookambika Institute of Dental Science College	1	64	290	354	52
HOMEOPATHY COLLEGES						
1	Sarada Krishna Homeopathic Medical College, Kulasekaram	1	114	495	609	59
2	White Memorial Homeopathy College, Attoor	1	81	317	398	38
3	Mariya Homeopathic Medical College and Hospital	1	56	143	199	24
Total		3	251	955	1206	121
PHARMACY COLLEGE						
1	NadarMahajanaSangam College of Pharmacy	1	21	220	241	15
AYURVEDHA COLLEGES						
1	Government Ayurvedic College, Nagercoil	1	59	228	287	29
2	Mariya Ayurveda Medical Hospital	1	60	164	224	43
Total		2	119	392	511	72
SIDDHA COLLEGES						
1	ATSVS Sidda Medical College, Munchirai	1	52	206	258	31
2	Mariya Siddha Medical College	1	66	172	238	52
Total		2	118	378	496	83
NURSING COLLEGES						
1	Christian College of Nursing, Neyyoor	1	1	219	220	28
2	St. Xavier'S Catholic College of Nursing	1	26	379	405	38
3	SreeMookambika College of Nursing, Padarnilam	1	0	392	392	24
4	Grace College of Nursing	1	65	184	249	14
5	Thasaih College of Nursing	1	52	226	278	28
6	Annammal College of Nursing, (B.Sc) Kuzhithurai	1	30	167	197	
7	Globel College of Nursing, Nattalam	1	71	223	294	24
8	White Memorial College of Nursing, Attoor	1				
9	P.S. College of Nursing, Thalikulam	1	33	165	198	21
10	CET College of Nursing, Thidal	1	26	136	162	11
11	CSI College of Nursing	1	0	60	60	8
12	Dr. Kumaraswamy Health Centre College of Nursing	1	0	175	175	21
13	Dr. Jeyasekharan Medical Trust College of Nursing	4	126	173	299	49
14	Annammal School of Nursing, (M.Sc) Kuzhithurai	1	0	54	54	25
15	Grace School of Nursing	1	13	47	60	6
16	White Memorial School of Nursing, Attoor	1	63	169	232	34
17	SreeMookambikaSchool of Nursing, Padarnilam	1	0	49	49	68
18	The Salvation army Catherine Booth Hospital School of Nursing, Vadasery	1	3	53	56	8
19	Dr. Kumarasamy Health Centre School of Nursing, Kottaram	1	0	61	61	8
20	William's School of Nursing	1	0	22	22	7

21	School of Nursing, Kanniyakumai	1	0	60	60	8
22	Cross School of Nursing, Azhagipandipuram	1	0	40	40	4
23	Rajapalayam Nurses Training Institute, Colachel	1	0	45	45	6
24	Christian College of Physiotherapy, Colachel	1	73	109	182	14
Total		27	582	3208	3790	454

11.3 COLLEGES FOR PROFESSIONAL EDUCATION, STUDENTS AND TEACHERS (Cont...)

ENGINEERING COLLEGES

Year : 2018-19

Sl. No.	Name of Institution	No. of Institution	Students			Teachers
			Boys	Girls	Total	
1	AnnaiVelankanni College of Engineering	1	334	212	546	74
2	Amirta College of Engineering and Technology,	1	387	182	569	89
3	Arunachala College of Engineering for women, Ammandivilai	1	0	1571	1571	120
4	Bethlahem Institute of Engineering, Karungal	1	908	373	1281	136
5	C.S.I. Institute of Technology, Thovalai	1	566	343	909	157
6	DMI Engineering College,	1	700	432	1132	85
7	Immanuel Arasar J.J Engineering College,	1	164	66	230	46
8	James College of Engineering, Navalcadu	1	479	243	722	98
9	Jayamatha Engineering College, Aralvaimozhi.	1	76	11	87	73
10	Kalaivanar N.S.K. College of Engineering, Therekalputhoor.	1	205	72	277	79
11	Lord Jeganath College of Engineering, Ramanathichanputhoor	1	299	196	495	129
12	Lourdes Mount College of Engineering, Nattalam	1	229	86	315	48
13	Loyola Institute of Technology & Science, Thovalai	1	785	563	1348	123
14	MET Engineering College, Chenbagaramanputhoor	1	385	149	534	74
15	Mar Ephraem College Of Engineering and Technology, Marthandam	1	1142	290	1432	115
16	Mariya College of Engineering and Technology	1	846	242	1088	140
17	Marthandam College of Engineering and Technology, Kuttakuzhi	1	546	180	726	73
18	Narayanaguru College of Engineering, Manjalumoodu	1	389	202	591	111

11.3 COLLEGES FOR PROFESSIONAL EDUCATION, STUDENTS AND TEACHERS
ENGINEERING COLLEGES.

Year : 2018-19

19	Ponjesly College of Engineering, Nagercoil	1	1296	715	2011	142
20	Rajas International Institute of Technology for Women, Nagercoil	1	0	387	387	59
21	Rohini College of Engineering	1	1539	742	2281	105
22	Satyam College of Engineering and Technology,	1	471	235	706	82
23	Sigma College of Architecture	1	196	111	307	23
24	Sivaji College of Engineering College	1	255	125	380	55
25	St. Xavier's College of Engineering, Chunkankadai	1	1172	1041	2213	160
26	Stella Mary's College of Engineering	1	526	296	822	64
27	Udaya School of Engineering ,Vellamodi	1	588	497	1085	182
28	Vins Christian College of Engineering , Vins Nagar, Chunkankadai-629807	1	735	200	935	130
29	Vins Christian Womens College of Engineering , Vins Nagar, Chunkankadai	1	0	341	341	67
30	University College of Engineering, Konam	1	846	910	1756	74
Total		30	16064	11013	27077	2913

Source: Principal, Concerned Institutions

**11.4 COLLEGES FOR OTHER PROFESSIONAL EDUCATION, STUDENTS
AND TEACHERS**

Year: 2018-19

Sl.No.	Name of Institutions	No. of Institutions	Students			Teachers
			Boys	Girls	Total	
		3	4	5	6	
1	Morning Star Polytechnic, Chunkankadai	1	821	27	848	49
2	Sree Krishna Polytechnic, Kalliancaud	1	724	39	763	59
3	Nooral Islam Polytechnic, Punkarai, Thickanamcode.	1	788	15	803	54
4	Sun Institute of Technology, Erachakulam.	1	652	290	942	64
5	Moderator Gnanadasan Polytechnic, Nagercoil	1	617	13	630	43
6	Kalaiivanar N.S.K Polytechnic, ChenbagaramanPudur	1	555	36	591	45
7	NMS Kamaraj Polytechnic, Pazhavilai.	1	1123	49	1172	43
8	Govt.Polytechnic Konam, Nagercoil	1	1386	125	1511	23
9	Udaya Polytechnic College, Vellamodi	1	616	74	690	31
10	Udaya Institute of Tecnology	1	424	14	438	24
11	P.S.N Institute of Technology, Ramanathichanpudur.	1	940	121	1061	52
12	Cape Polytechnic College, Aralvaimozhi	1	705	102	807	43
13	Amritha Polytechnic College, Erachakulam (Old Name : Sun Polytechnic College)	1	386	42	428	27
14	Sun Institute of Polytechnic, Erachakulam .	1	149	2	151	9
15	BWDA Polytechnic College, Kappiyarai, Vendalicode, Ponmanai	1	525	53	578	40
16	Union Christian Polytechnic College, Kutticode	1	963	125	1088	46
17	Surya Polytechnic College, Ammandivilai	1	452	52	504	35
18	St. John's Industrial Training Centre, Marthandam	1	120	0	120	16
19	Vivekananda Polytechnic College, Agastheeswaram	1	605	74	679	64
20	SreeVaikundar Polytechnic College	1	322	24	346	27
21	Mariya Polytechnic College, Thottavaram	1	685	84	769	94
Total		21	13558	1361	14919	888

Source: Principal, Concerned Institutions

11.5 SCHOOLS FOR GENERAL EDUCATION, STUDENTS AND TEACHERS

Year: 2018 - 19

Sl. No	Name of the Institutions	No. of the Institutions	Students		
			Boys	Girls	Total
1	2	3	4	5	6
1	Higher Secondary Schools				
	Government	58	13623	12371	25994
	Aided	82	24860	32405	57265
	Others	121	55208	49597	104805
	Total	261	93691	94373	188064
2	High Schools				
	Government	76	4541	4107	8648
	Aided	51	4014	4495	8509
	Others	85	17101	14758	31859
	Total	212	25656	23360	49016
3	Middle Schools				
	Government	96	3752	3522	7274
	Aided	41	1729	1619	3348
	Others	64	6916	5927	12843
	Total	201	12397	11068	23465
4	Primary Schools				
	Government	285	9639	9607	19296
	Aided	116	4832	6249	11081
	Others	11	241	185	426
	Total	412	14712	16041	30753
5	Nursery & Primary schools				
	Government	0	0	0	0
	Aided	0	0	0	0
	Others	145	6977	6841	13818
	Total	145	6977	6841	1318
District Total		1231	153433	151683	305166

11.5 SCHOOLS FOR GENERAL EDUCATION, STUDENTS AND TEACHERS (cont..)

Sl.No		Category	Number
1	Government Schools	HM	461
		PG Teachers	469
		BT Teachers	1000
		SGT	1033
		Others	323
		Total	3286
2	Government Aided Schools	HM	290
		PG Teachers	689
		BT Teachers	1900
		SGT	867
		Total	3746

Source: 1. Chief Educational Officer, Nagercoil
2. District Elementary Educational Officer, Nagercoil

11.6. COLLEGES FOR GENERAL EDUCATION, STUDENTS AND TEACHERS

Year: 2018-19

Sl. No	Name of Institution	No. of Institution	Students			Teachers
			Boys	Girls	Total	
(1)	(2)	(3)	(4)	(5)	(6)	(7)
I	Aided College of Education					
1	NVKSD College of Education, Attoor	1	17	174	191	13
II	Self Finance College of Education					
1	All Saints College of Education, Kanyakumari	1	2	50	52	10
2	Anna Vinayagar College of Education, Kanyakumari	1	4	196	200	12
3	Bethany Navajeevan College of Education, Kanyakumari	1	3	118	121	9
4	Bethlehem College of Education, Karungal.	1	3	410	413	19
5	Bishop Agniswamy College of Education, Muttom.	1	9	186	195	24
6	Christian College of Education, Sinclair Street, Marthandam.	1	4	179	183	12
7	Good Shepherd College of Education, Holy Cross College Road, Nagercoil.	1	0	75	75	8
8	Grace College Of Education, Padanthalumoodu.	1	4	96	100	13
9	Holy Trinity College of College of Education, Melpalai, Edaicode.	1	4	95	99	12
10	Immanuel Arasar College of Education, Immanuel Arasar Nagar, Nattalam, Marthandam.	1	103	393	496	41
11	James College of Education, Mananvilai, Kappiyarai Post, Karungal,	1	27	130	157	24
12	Kottalamoodu Arulmigu Bhadreshwari Devasthanam College of Education, Painkulam.	1	1	146	147	13
13	M.E.T. College of Education, 13/142 B, Mogals Garden, Poigai Dam Road, Chenbagaramanputhur	1	4	117	121	26
14	Mar Chrysostom College of Education, Malankara Avenue, Kirathoor post.	1	8	185	193	11
15	Muslim College of Education, Thiruvithancode	1	14	135	149	35

11.6. Colleges for General Education, Students and Teachers (cont...)
Year:2018-19

Sl. No.	Name of Institution	No. of Institution	Students			Teachers
			Boys	Girls	Total	
(1)	(2)	(3)	(4)	(5)	(6)	(7)
16	Nadar Mahajana Sangam Kamaraj College of Education, Kanyakumari.	1	7	141	148	15
17	Ponjesly College of Educaion, Alamparai, Vettoornimadam.	1	1	58	59	8
18	R.P.A College of Education,R.P Nager,Mamoottukadai, Viricode P.O.	1	5	159	164	16
19	Ruben College of Education, 4-70D & G, Thadikkarankonam.	1	22	124	146	21
20	Siddhartha College of Teacher Education, Manjalumoodu (Post), Kuzhithurai.	1	8	130	138	13
21	St. Joseph College of Education, Appicode, Tholayavattam P.O.,	1	5	194	199	18
22	St. Stephen College of Education, Kollemcode, Kanyakumari	1	7	92	99	13
23	Sun College of Education, Erachakulam	1	6	90	96	11
24	Udaya college of Education, Udaya Nager, Ammandivilai Post	1	10	185	195	15
25	Vivekananda College of Education, Agastheeswaram Village & Post	1	3	186	189	16
26	White Memorial College of Education, Attoor, Veeyannoor. P.O.	1	9	167	176	18
27	S.T. Hindu College of Education, Nagercoil, Kanyakumari District-	1	1	95	96	8
28	Bapuji Memorial College of Education, Manavalakurichy & Post.	1	4	194	198	16
29	Pope John Paul II College of Education, Mulagumoodu.	1	0	196	196	14
30	Bethesda College of Education, Bethelpuram.	1	0	131	131	14
31	T.N.N. Memorial College of Teachers Edn.	1	9	91	100	8
32	Lord Jegannath College of Education, Ramanathichan puthoor, Marungoor.	1	11	80	91	8
Total		32	298	4824	5122	501

11.6. Colleges for General Education, Students and Teachers (cont...)
Year: 2018-19

Sl. No.	Name of Institution	No. of Institution	Students			Teachers
			Boys	Girls	Total	
	Teacher Training Institute					
1	DIET, Theroor	1	2	14	16	16
2	Grace TTI, Padanthalumoodu	1	5	18	23	5
3	D.V.D TTI, Kottar	1	1	20	21	4
4	MET TTI, Shenbagaramanputhoor	1	0	18	18	11
5	Immanuel Arasar TTI	1	0	2	2	3
6	Infant Jesus TTI, Mulagumoodu	1	0	15	15	3
7	Martyr Devasagayam TTI, Unnamalakadai	1	0	13	13	4
Total		7	8	100	108	46
<u>Physical Education College</u>						
1	Christian College of Physical Education, Nagercoil.	1	28	29	57	4

11.7 SCHOOLS FOR SPECIAL EDUCATION, STUDENTS AND TEACHERS

Year: 2018-19

1	2	No. of the Institution	Students			Teachers
			Boys	Girls	Total	
1	C.S.I School for Mentally Retard	1	22	18	40	4
2	C.S.I High School for the Deaf, Kottaram	1	32	22	54	11
3	BishopGnanadasonAirvullam, Kotticode-Zoinhill	1	33	14	47	6
4	AnbuIllam High School for Deaf, Veturnimadam	1	33	17	50	14
5	Anugraha Trust for the Handicapped, Maravankudioruppu, Nagercoil	1	18	10	28	7
6	Santhi Nilayam School for the Differently Abled, Paruthivilai, Erumbukadu Post	1	126	49	175	24
7	Home School for the MR , Kulithurai	1	22	19	41	10
8	St.Charles Home and School for the Mentally Challenged, Pambanvilai, Ananthanadarkudi Post	1	-	46	46	4
9	JothiNilayam School for the Mentally Challenged, Palapallam	1	52	30	82	13
10	AseerVidyalaya School for the Mentally Challenged, Thettiyode. Kaliyakkavilai	1	35	24	59	9
11	Karunalayam Special School for the Mentally Challenged, Kalluvilai	1	30	27	57	6
12	NambikkaiAlayam(Residential and Day School for the Mentally Challenged) Kazhuvanthittai	1	38	25	63	7
13	Avila Special School , Kanyakumari	1	24	9	33	4
14	Assisi Vidyalaya(School for the Mentally Challenged),Thettiyode	1	32	24	56	7
15	St. Mariel Differently abled High School, KarunaiIllam, Nithiravilai	1	11	10	21	5
16	Oral School for the Deaf, Nagercoil.	1	33	41	74	13
17	Anbu Human Trust Special School forMR ,Mekkamandapam.	1	16	10	26	4
18	Don Guanella, Thenthamaraikulam	1	28	16	44	6
19	Oasis Parents welfare Trust	1	26	8	34	5
20	Rejoice School for Auetism and Developmentally delayed.	1	31	8	39	6
21	Nanjil oasis special school	1	17	18	35	5
Total		21	659	445	1104	170

Source: District Differently abled Welfare Office, Nagercoil

11.8 INSTITUTIONAL EDUCATION, FOR OTHER PROFESSIONAL STUDENTS AND TEACHERS

Year: 2018-19

Sl. No	Name of the Institution	No. of Institutions	Students			Teachers
			Boys	Girls	Total	
1	2	3	4	5	6	7
1	Government I.T.I, Konam	1	497	25	522	19
2	Government I.T.I, Nagercoil (women)	1	0	85	85	8
3	Anna Vinayagar ITI, Ganapathipuram	1	71	1	72	9
4	Bits Information Technology Xavier Building, PWD road, Nagercoil	1	32	7	39	8
5	CSI ITI, Kaliyakkavilai	1	97	0	97	15
6	C.M.S I.T.I, Azhagiyaipandiyapuram	1	51	0	51	11
7	CSI, M.M.T.C. ITI, Nagercoil	1	88	2	90	10
8	Friends ITI, Mathicode, Thickenamcode	1	166	1	167	13
9	Institute of Industrial Trining Institute, Munchirai	1	52	0	52	13
10	J.E. Private ITI, Thuckalay	1	75	1	76	13
11	Jeeva Private ITI, Chenbagaramanpudur	1	59	1	60	7
12	Matha Private ITI,	1	53	0	53	14
13	Nirmala Institute of Technology, Manalikai	1	223	0	223	18
14	St. Lawrence Private ITI, Nagercoil	1	66	0	66	6
15	TNSTC ITI, Nagercoil	1	26	0	26	5
	Total	15	1556	123	1679	169

Source : Principal, Concerned Institutions

11.9 Computer Training Centres

Year:2018-19

Sl. No	Name of Block and Municipality	No. of Computer Training Centres
1	2	3
1	Nagercoil Municipality	76
2	Kuzhithurai Municipality	26
3	Padmanabapuram Municipality	21
4	Colachel Municipality	15
5	Kurunthancode Block	16
6	Thuckalay Block	17
7	Thiruvattur Block	13
8	Agasteeswaram Block	22
9	Rajakkamangalam Block	19
10	Killiyoor Block	9
11	Munchirai Block	4
12	Thovalai Block	8
13	Melpuram	6

11.10 HOSTELS AND INMATES BY COMMUNITY

Year: 2018-19

No. of Hostels											
Scheduled Caste			Scheduled Tribe			Most Backward Class and Denotified Communities			Backward Class		
Boys	Girls	Total	Boys	Girls	Total	Boys	Girls	Total	Boys	Girls	Total
5	7	12	4	2	6	-	-	-	3	9	12

Table 11.10 Concluded

Year: 2018-19

No. of Inmates											
Scheduled Caste			Scheduled Tribe			Most Backward Class and Denotified Communities			Backward Class		
Boys	Girls	Total	Boys	Girls	Total	Boys	Girls	Total	Boys	Girls	Total
208	170	378	140	138	278	3	-	3	65	49	114
38	109	147	-	-	-	17	42	59	64	277	341

Source: 1. District of Adi-Dravidar and Tribal Welfare Officer, Nagercoil.
2. District of Backward Classes Officer, Nagercoil.

11.11 SCHOLARSHIPS TO STUDENTS BY COMMUNITY

Year: 2018-19

Scheduled Caste/Scheduled Tribe				Denotified Communities/Most Backward Classes		Backward Classes	
No. of Beneficiaries		Amount (in '000')		No. of Beneficiaries	Amount (in '000')	No. of Beneficiaries	Amount (in '000')
SC	ST	SC	ST				
1690	249	1603.277	236.233	2733	10111	16331	54670

Source: 1. District of Adi-Dravidar and Tribal Welfare Officer, Nagercoil.
2. District of Backward Classes Officer, Nagercoil.



12.1 FISHERIES DEVELOPMENT

Year:2018-19

1.Area		
a	Total Coastal Line of the District	71.5 Km
b	i. Total Inland Fresh Water spread Area	6364(Hectares)
	ii. Estuaries and Brackish Water Area	380(Hectares)
c	Marine Fishing Villages	42

12.2. Fish Production

Sl.no	Item	Quantity (in tones)	Value (in Lac.)
FISH PRODUCTION (MARINE)			
1	Marine, Fishes, Including Prawns and cattle fish	52048.5	1902.33
FISH PRODUCTION (INLAND)			
1	Inland, Fishes, including Prawns and cattle fish	7981	-

Source: Assistant Director of Fisheries, Nagercoil

12.3. INFRASTRUCTURE IN PRIVATE SECTORYear:2018-19

a		Freezing Plants	1
b		Ice plants, Cold storages, walk in coolers	31
c		Sea food manufacturing, Units in private sector	1
Fisheries Training centre:			
	i.	Marine	1
	ii	Inland	NIL
e		Fishing Vessels Mechanized	1316
f		Active marine Fishermen	35398
g		Inland fishes folk	19254 (2010 census)
h		Acti Inland Fishermen	9822
4.	a	Export (ChennaiPort) Fish and Fish Production: Quantity (Tonne) Value (Rs.in crores)	-

Soruce : AD Fisheries, Nagercoil

12.4 ESTIMATED MARINE FISH PRODUCTION / INLAND FISH PRODUCTION

Year: 2018-19

Sl.no	Type	Quantity (in tones)	Value (in Lac.)
FISH PRODUCTION (MARINE)			1902.33
1	Sharks	1142	
2	Skates	477	
3	Sardines	3380	
4	Perches	8541	
5	Sciaenids	157	
6	Prawns	7651	
7	Cuttle Fish	5180	
8	Other marine fishes	33207.5	
	Total	59735.5	
FISH PRODUCTION (INLAND)			-
1	Catla	187.40	
2	Rohu	174.20	
3	Mirgal	185.90	
4	Common carp	106.00	
5	Tilapia	6153.00	
6	Murrels	174.00	
7	Prawn	-	
8	Cuttle Fish	-	
9	Others	1020.50	
	Total	7981.00	

12.5 NO. OF FAMILIES ENGAGED IN FISHING

Year: 2018-19

SL. NO.	Name of the District	No. of Families engaged
1	Kanniyakumari	28643

Source: Assistant Director of Fisheries, Nagercoil

HANDLOOM



13. HANDLOOM

13.1 NO.OF FOCAL CENTRES AND LOCATION DETAILS

Year:2018 -19

	Name of the Block	Name and Location of the Focal Centres
1	2	3
1	Thovalai	Thiruppathisaram,Thovalai
2	Agastheeswaram	Marungoor, Therekalputhur
3	Rajakkamangalam	Putheri,Thengaputhur
4	Thuckalay	Aathivilai, Chadayamangalam, Maruthurkurichi, Thickenamcode, Nulliviali
5	Thiruvattar	Kumarankudi
6	Kurunthancode, Thingalnager	Kurunthencode, Vellichanthai, Eraniel, Thingal Nager, Thalakulam, Manavalakurichi
7	Melpuram	Puliyooralai, Vilavancode, Maruthancode
8	Killiyoor	Midalam, Mullanginavilai, Nattalam, Paloor, Vencode, Vizhunthayambalam, Arasakulam, Kalladai, Potteti, Keezhkulam
9	Munchirai	Mangcadu, Nadaikavu, Vavarai, Painkulam, Amsi, Thengapattanum,Thottavaram
10	Colachel Municipality	Colachel, Erumbili
11	Nagercoil Municipality	Vadasery, Krishnankoil, Vettornimadam

Source: Asst. Director, Handloom, Nagercoil.

13.2 NO. OF SOCIETIES & VARIETY WISE PRODUCTION

Year 2018 - 19

No.of .Societies	Cotton		Silk		Mixture of Art silk & Cotton		Polycotton	
	Length in Meter	Value (Rs.in'000')	Length in Meter	Value (Rs.in'000')	Length in Meter	Value (Rs.in'000')	Length in Meter	Value (Rs.in'000')
1	2	3	4	5	8	9	10	11
36	1731000	100749	-	-	-	-	1987000	82028

Source: Asst. Director, Handloom, Nagercoil.

13.3 NO. OF POWERLOOMS & EMPLOYEES WORKING

No. of Power Looms	No. of Employees working
1	2
39	15

13.4 NO. OF FAMILIES ENGAGED

Year: 2018-19

SINo	Name of the District/Municipalities	No. of the families engaged in	
		Handlooms	Power looms
1	Thuckalay	1042	1
2	Killiyoor	1570	1
3	Kurunthencode	438	2
4	Munchirai	492	-
5	Thovalai	179	-
6	Rajakkamangalam	15	-
7	Thiruvattar	37	
8	Colachel Municipality	246	-
9	Nagercoil Municipality	2346	11
	Total	6365	15

HANDICRAFTS



14. HANDICRAFTS

14.1 NAME & ADDRESS OF HANDICRAFTS

Year: 2018-19

Sl.No.	Name of the Block / Municipalities	Name of the Handicraft
1	2	3
1	Agasteeswaram	Natural Fiber like a) Banana Fibre b) Water Hyacinth c) Sisal fiber, d) Reed mat, e) Talipot fiber, f) Palm Leaf, g) Sea shell, wood carving, Hand Embroidery, Coconut shell/Husk, Stone curving, Screw Pine
2	Rajakkamagalam	Sea shell craft, Kora grass, Footmat
3	Thovalai	Wood carving, Flower garlands, Kora Grass Mat Weaving, Music Instrument, Leather Puppet making
4	Kurunthancode	Embroidery, Fibre and Palm leaf.
5	Thuckalay	Lace and Hand embroidery and Wood craft. Banana Fiber, Terracotta / Pottery
6	Thiruvattar	Natural fibre, Hand Embroidery, Stone Curving
7	Melpuram	Palm leaf, Natural Fibre, Wood curving
8	Munchirai	Hand Embroidery, Jute Craft
9	Killiyoor	Hand Embroidery, Palm leaf, Coconut shell
10	Nagercoil Municipality	Temple Jewellery, wood craft, Bronze icons, Bell metal, Pottery Stucco work, Lace and Hand Embroidery, Motif, Lacquerware
11	Padmanabhapuram Municipality	Hand Embroidery, woodcraft, Palm leaf, Banana Fibre
12	Colachel Municipality	Coconut shell craft, Embroidery, Natural Fibre, Palm leaf.
13	Kuzhithurai Municipality	Pottery, Palm Leaf, Embroidery, Natural Fibre, Hand Embroidery.

Source : Asst. Director of Handicrafts, Nagercoil

14.2 ARTICLES AVAILABLE IN HANDICRAFTS

Year: 2018-19

Sl.No.	Name of the Handicrafts	Articles available in the Handicrafts
1	2	3
1	Natural fibre	Bags, Table mats, Lamp shades. Basket, Coaster Folders, Dolls, Wall Hangings, Pen holders, Flowers bouquet
2	Sea shell	Door curtains, Mirrors, Show Pieces, Flower Vase, Birds and Animal Figures etc
3	Pillow Lace and Hand Embroidery	Sarees, Dress materials, Sofa cover, Bed cover, Cushion cover, Pillow cover, Hand kerchief, Jewellery box, Pouch etc.
4	Palm leaf	Caps, Toys, coasters, Spoons, Jars, Bags, boxes, Trays, Mats, baskets, coasters, Spoons, Jars, etc.
5	Coconut Shell	Jewellery, Jewel box, fancy items, flower vases etc.
6	Temple Jewelry	Dance Ornaments, Temple Jewells, Bharathanatyam Jewellery etc
7	Pottery	Flower pots, Utensiles, Figures, Fancy and decorative items.
8	Reed Mat	Mat Painting, Mat weaving, file making etc
9	Terracotta	Birds, Animals, Chimes, Decorative / Utility items
10	Stone Carving	Idols of deities, door, decorative items
11	Imitation Jewellery	Bangles, Ear rings, Necklace, Chain
12	Fur Dolls / Toys	Play toys, Fancy lady bags, Purse.

Source : Asst. Director of Handicrafts, Ngl

14.3 VALUE OF ARTICLES PRODUCED

Year: 2018-19

SL. NO.	Name of the Handicraft	No. of units	No of Craft Persons engaged	Sold Production Capacity (in Rs. Lakhs)
1	2	3	4	5
1	Natural fibre	1560	5200	22.00
2	Stone carving	150	600	890.00
3	Imitation Jewellery	300	700	70.00
4	Sea shell	2000	4300	106.00
5	Hand Embroidery	1800	4800	200.00
6	Palm leaf	500	1100	15.00
7	Coconut shell / hooka	90	100	3.00
8	Temple Jewellery	500	730	550
9	Pottery / Terracotta	620	1500	7.80
10	Wood craft	370	800	108.00
11	Reed Mat	60	150	18.00
12	Bronze castings	6	20	8.50
	Total	7956	19820	2178.30

Source: Assistant Director of Handicraft

14.4 NO. OF FAMILIES ENGAGED IN HANDICRAFTS

Year: 2018-19

SL. NO.	Name of the Corporation	No. of the Handicrafts	No. of the persons engaged
1	Nagercoil Municipality	460	2050
2	Colachel Municipality	240	1600
3	Kuzhithurai Municipality	415	1300
4	Padmanabapuram Municipality	400	1080
5	Agastheeswaram	3800	9100
6	Thovalai	360	960
7	Thuckalay	700	1430
8	Thiruvattar	1000	2300
	Total	7375	19820

Source: Assistant Director of Handicraft

PUBLIC HEALTH



15. HEALTH & FAMILY WELFARE

15.1 HOSPITALS, DISPENSARIES BED STRENGTH, DOCTORS AND NURSES

Year: 2018 -19

Classification	Modern Medicine	Indian Medicine					Homeopathy	Grand Total
		Ayur Vedic	Siddha	Unani	Ayurvedic Siddha Unani Combined	Total		
1	2	3	4	5	6	7	8	9
1. Hospitals	9	1	8	-	-	9	1	19
2. Dispensaries	2	-	-	-	-	-	-	2
3. Primary Health Centers	39	5	27	-	-	32	2	73
4. Urban PHC	8	-	-	-	-	-	-	8
5. ESI	9	-	-	-	-	-	-	9
4. Health Sub Centers	267	-	-	-	-	-	-	267
6. Bed Strength	1916	-	7	-	-	7	-	1923
7. No. Of Doctors	390	6	31	-	-	37	3	430
8. Number of Nurses	565	-	-	-	-	-	-	565

Source: 1. Deputy Director of Health Services, Nagercoil.

2. Joint Director of Health Services, Nagercoil.

3. District Medical Officer(Siddha) Nagercoil.

4. Dean, Medical College Hospital, Aasaripallam

5. District Medical Hospital (Ayurvedham)

15.2 NO.OF ALLIED PATHOLOGICAL UNITS AVAILABLE

Year: 2018-19

Sl.No.	Name of the Hospital	No. of Pathological Units
1	2	3
1	Thovalai, G.H., Bhoothapandy	NIL
2	Thuckalai, G.H., Padmanabhapuram	NIL
3	Kurunthencode, G.H., Colachel	NIL
4	Thiruvattar, G.H., Kulasekaram	NIL
5	Killiyoor, G.H., Kuzhithurai	NIL
6	Melpuram, G.H., Arumanai	NIL
7	Govt. Medical college hospital	1

**Source: Joint Director of Health Services, Nagercoil
Dean, Asaripallam**

15.3 DISEASE WISE PATIENTS TREATED

Year : 2018-19

Sl. No.	Name of Disease	No. of patients treated
		Modren Madicine
1	DIABETIS	61066
2	HYPER TENSION	94467
3	STROKE	463
4	ACUTE HEART DISEASE	826
5	EPILEPSY	4788
6	POISONING	24
7	DOG BITE	1760
8	SNAKE BITE	9
9	CELLUITIS	209
10	GASTRITIS	2652
11	VOMITTING	377
12	FILARIAL LEG	45
13	MIGRAINE	706
14	MYALGIA	5121
15	AGE	471
16	ADD	345
17	VIRAL FEVER	6935
18	LRI	2034
19	GIDDINESS	327
20	HT	11370
21	DM	13555
22	VERTIGO	58
23	CHESTPAIN	29
24	URI	3322
25	OA	8458
26	BA	2963
27	UTI	4873
28	PID	158
29	DUB	42
30	OLIGOHYDROMINKOS	77
31	HYPEREMESIS	59
32	PRELSCS	89
33	ANC	
34	ANEMIA	97
35	APD	161
36	COPD	782
37	DM/ANC	8
38	BRONCHITIS	222
39	EPILEPSY	
40	RENALCALCULI	160

DISEASE WISE PATIENTS TREATED (CONT...)

Year: 2018 -19

Sl. No.	Name of Disease	No. of patients treated
		Indian Medicine
41	PUO	64
42	PHARYNGITIS	26
43	HIV	5
44	ECZEMA	62
45	TB	570
46	RTI	46
47	UNKNOWN BITE	63
48	AN	301
49	PNEUMONIA	37
50	INJURIES	72
51	FRACTURE	16
52	DENTAL CARIES	4096
53	PERIODONTITIS	3215
54	GINGIVITIS	4527
55	CONJUCTIVITIES (BACT)	456
56	VIRAL CONJUCTIVITIS	56
57	CATARACT	78
58	SUBCONJUCTIVAL HEMORRAGE	56
59	SQUINT	6
60	LACRYMAL ADENITIS	39
61	STYE	52
62	HORD.INTERNUM	69
63	CHALAZION	46
64	ALLERGIC CONJUCTIVITIS	159
65	DEPRESSION	89
66	QACUTE PSCHYCOSIS	16
67	BI POLAR DISORDER	14
68	SCIZOPHRENIA	79
69	ALCOHOL DRUG ABUSE	80
70	MENTAL RETARDATION	35
71	NEUROSIS	97
72	SUICIDE RELATED DISEASE	7
73	ULCER FOOT	378

**Source: 1.Deputy Director of Health Services, Nagercoil.
2.Joint Director of Health Services, Nagercoil.
3. Dean, Medical College Hospital, Nagercoil.**

**DISEASE WISE PATIENTS TREATED IN GOVERNMENT MEDICAL
COLLEGE, ASARIPALLAM (CONT....)**

Year: 2018 – 19

SL.NO	SPECIALITY	OP	IP
1	CANCER	1896	818
2	PSYCHIATRIC DISEASES	19323	617
3	TB	15962	662
4	HEART DISEASES	58747	1732
5	DIABETIC AND ALLIED	36481	2161
6	NEUROLOGY RELATED	26512	1639
7	MEDICINE & ALLIED	257172	11110
8	SURGERY & ALLIED	151368	10327
9	ORTHOPAEDIC & ALLIED	64570	1946
10	OBSTE. &GYNAE.	29762	9676
11	PAEDIATRICS	27283	2498
12	EYE	27683	2652
13	ENT RELATED DISEASES	23959	1164
14	SKIN DISEASES	52794	985
15	PHYSIOTHERAPY	17533	0
	Total	811045	47987

15.4 DISTRIBUTION OF MEDICAL PERSONNEL

Year: 2018 -19

No.of. Doctors	No.of. Nurses	No.of. Technical persons	Mat.Assts.	Others(s pecify)
1	2	3		4
430	565	408	5	38

15.5 PROGRESS OF FAMILY WELFARE PROGRAMMES

Year: 2018-19

SL. NO.	Name of the Blocks & Municipalities	Sterilization		IUD		O.P Users		C.C Users	
		Target	Achievement	Target	Achievement	Target	Achievement	Target	Achievement
1	Agastheeswaram	733	697	1015	497	450	86	700	50
2	Munchirai	907	851	1203	356	550	152	800	165
3	Thovalai	465	648	713	444	428	72	680	140
4	Melpuram	728	612	1171	221	428	74	680	94
5	Killiyoor	719	636	1068	208	444	74	680	130
6	Thuckalay	769	832	1153	488	461	27	740	40
7	Thiruvattar	681	800	1065	394	452	34	740	80
8	Kurunthencode	864	540	1262	260	496	62	770	90
9	Rajakkamangalam	663	540	785	438	404	90	680	110
10	Nagercoil	926	1080	1125	904	707	150	1040	350
11	Padmanabapuram	96	82	130	36	60	20	64	30
12	Colachel	150	57	165	32	60	10	64	30
13	Kuzhithurai	99	68	139	24	60	15	62	50
Total		7800	7443	11000	4302	5000	866	7700	1359

Source: Deputy Director of Health Services, Nagercoil

16. HOUSING

16.1 PLAN SANCTIONED, BUILDING COMPLETED UNDER PRIVATE SECTOR

Year : 2018-19

Sl.No.	Name of the Town Panchayat/Municipalities/Corporations	Room Unit Size	Private Sector
1	2	3	4
1	Nagercoil Municipality	-	377
2	Padmanabhapuram Municipality	-	90
3	Kuzhithurai Municipality	-	38
4	Colachel Municipality	-	90
5	Town Panchayats (7)	-	1073

Source: Deputy Director of Statistics, .Nagercoil

16.2 PLANS SANCTIONED, BUILDING COMPLETED UNDER PUBLIC SECTOR

Year: 2018-19

Sl.No.	Name of the Panchayat Union / Municipality	Room Unit size	Public Sector
1	2	3	4
1	Agasteeswaram	-	39
2	Rajakkamangalam	-	62
3	Thovalai	-	14
4	Kurunthancode	-	12
5	Thuckalay	-	22
6	Thiruvattar	-	17
7	Killiyoor	-	10
8	Munchirai	-	16
9	Melpuram	-	13
10	Nagercoil Municipality	-	14
11	Colachel Municipality	-	1
12	Padmanabhapuram Municipality	-	2
13	Kuzhithurai Municipality	-	

Source: Deputy Director of Statistics, .Nagercoil

**16.3 AMOUNT INVESTED IN HOUSING
AND BUILDING ACTIVITY UNDER PUBLIC
SECTOR**

Year: 2018-19

ResidentialRs.in 'Lakhs'	Percentage to total	Non- Residential Rs.in 'Lakhs'	Percentage to total	Total Rs. in 'Lakhs
1	2	3	4	5
2599.37	60	1726.06	40	4325.43

Source: Deputy Director of Statistics, .Nagercoil

**16.4 CONSTRUCTION ACTIVITY OF TAMIL NADU
HOUSING BOARD**

Year: 2018-19

Name of the Block	Name of the Scheme	Numbe r
1	2	3
1	Nil	-

**16.5 CONSTRUCTION ACTIVITY OF TAMIL
NADU SLUM CLEARANCE BOARD**

Item	Name of the Block	Achievement
1	2	3
Number of Tenements sanctioned for construction	-	-
Number of Tenements constructed	-	-
Amount sanctioned (Rs.in lakhs)	-	-
Amount spent (Rs.in lakhs)	-	-
Number of tenements occupied	-	-
Rent received (Rs.in lakhs)	-	-

**16.6 CONSTRUCTION ACTIVITY OF TAMIL NADU POLICE HOUSING
CORPORATION LIMITED**

Year: 2018-19

Sl.No.	Name of the Scheme	Number
Nil.		

16.7 BUILDING CONSTRUCTION COST INDEX IN URBAN CENTRES
(1999-00=100)

Year: 2018-19

Sl. No.	District Urban Center	Building Index Building materials	Construction cost for building Labour	Other Charges	Building cost Index
1	Nagercoil	357.09	546.49	420.35	432.93

Source: Department of Economics and Statistics, Chennai

16.8 LABOUR CHARGES OF CONSTRUCTION WORKERS

Year: 2018-19

Charges of Male Construction Workers	Charges of Female Construction Workers	Unskilled labour	
		Male	Female
Rs.675	Rs.575	Rs.550	Rs.360

Source: Deputy Director of Statistics, Nagercoil

17. INDUSTRIES

17.1 RESULTS OF ANNUAL SURVEY OF INDUSTRIES

Year:2018-19

Sl. No	Characteristics	Units	Quantity	Results for all Industries
	1	2	3	4
1	Factories	Nos.	661	Profit.
2	Workers	Nos.	26242	-
3	Employees	Nos.	29217	-
	CAPITAL STRUCTURE			
	a.Fixed Capital	Rs. In" 000"	30771	-
	b.Working Capital	Rs. In" 000"	16152	-
4	c.Physical working Capital	Rs. In" 000"	19927	-
	d.Invested Capital	Rs. In" 000"	50698	-
	e. Productive capital	Rs. In" 000"	46923	-
5	Wages	Rs. In" 000"	16298	-
6	Emoluments	Rs. In" 000"	18720	-
7	Input	Rs. In" 000"	107348	-
8	Output	Rs. In" 000''	161131	-
9	Depreciation	Rs. In" 000"	3221	-
10	Value Added	Rs. In" 000"	50562	-
11	Net Income	Rs. In" 000"	46909	-

**17.2 ESTIMATES OF OUTPUT AND VALUE ADDED BY MANUFACTURE
BASED ON ANNUAL SURVEY OF INDUSTRIES**

Index code No.	Description of the Industry	All Employees	Value of output Rs. In lakhs	Value added
1	2	3	4	5
10	Manufacture of food products	22622	40374	21604
13	Manufacture of textiles	2219	40097	8239
16	Manufacture of wood and products of wood and cork, except furniture	160	1449	209
17	Manufacture of paper and paper products	37	225	37
18	Printing and reproduction of recorded media	291	5809	2464
20	Manufacture of chemicals and chemical products	87	719	166
22	Manufacture of rubber and plastic products	2081	40768	15167
23	Manufacture of other non-metallic mineral products	561	4076	691
25	Manufacture of fabricated metal products, except machinery and equipment	255	1985	645
27	Manufacture of electrical equipment	336	4073	905
45	Wholesale and retail trade and repair of motor vehicles and motorcycles	568	21557	436
Total		29217	161131	50562

Source: Annual Survey of Industries 2012-2013

17.3 INDUSTRIAL PRODUCTION

Year:2018-19

Index code No.	Industry Description	No. of factories	Invested Capital in lakhs
10	Manufacture of food products	463	9617
13	Manufacture of textiles	56	14562
16	Manufacture of wood and products of wood and cork, except furniture	11	834
17	Manufacture of paper and paper products	-	-
18	Printing and reproduction of recorded media	15	1063
20	Manufacture of chemicals and chemical products	8	246
22	Manufacture of rubber and plastic products	27	11794
23	Manufacture of other non-metallic mineral products	18	2367
25	Manufacture of fabricated metal products, except machinery and equipment	10	1363
26	Manufacture of electrical equipment	15	2451
27	Wholesale and retail trade and repair of motor vehicles and motorcycles	32	6273
Total		661	50698

Source: Annual Survey of Industries 2012-2013

17.4 PRODUCTION AND VALUE OF MAJOR MINERALS

Year: 2018-19

Name of the Mineral	Quantity (Tonne)	Value (Rs.in '000')
2	3	4
Raw and (Garnet and associated minerals)	614500	20055134

Source:Asst. Director of Geology and Mining, Nagercoil

17.5 PRODUCTION OF HANDLOOM CLOTH

Year: 2018-19

SL. NO.	Variety of Cloth	Production (Mts)	Value (Rs. in)
1	Dhothy	1333000	86804
2	FDS Dhothy	1987000	82028
3	Towel	165000	6048
4	Bedsheet	27000	2019
5	Other (Uniform)	206000	5878
	Total	3718000	182777

Source: Asst. Director of Handloom, Nagercoil.

17.6 Micro, Small,Medium Enterprises

Year: 2018-19

SL.NO	Industry Group Description (asper NIC 2008)	Division as per NIC 2008	No.of Units	Investment (Plant & Machinery) (in lakhs)	Employment
1	Agriculture, forestry and fishing	01 to 03	92	665	421
2	Mining and quarrying	05 to 09	57	751	417
3	Mfg. of food products and beverages	10 to 11	718	7412	4042
4	Mfg. of tobacco products	12	0	0	0
5	Mfg. of textiles	13	379	2440	1483
6	Mfg. of wearing apparel	14	288	845	953
7	Mfg. of leather and related products	15	49	203	141
8	Mfg. of wood and products of wood	16	177	1370	826
9	Mfg. of paper paper products	17	39	377	141
10	printing reproduction of recorded media	18	62	977	216
11	Mfg. of coke petroleum products	19	6	35	47
12	Mfg. of chemicals, chemical products	20	64	625	262
13	Mfg. of pharmaceuticals medicinal chemical	21	21	198	90
14	Mfg. of rubber, plastic products	22	103	4801	1319
15	Mfg. of other nonmetallic products	23	204	1961	1143
16	Mfg. of basic metals	24	60	376	222
17	Mfg. of fabricated metal products	25	156	730	564
18	Mfg. of computer electronic optical products	26	43	362	118

SL.NO	Industry Group Description (asper NIC 2008)	Division as per NIC 2008	No.of Units	Investment (Plant & Machinery) (in lakhs)	Employment
19	Mfg. of electrical equipment	27	49	466	306
20	Mfg. of machinery, equipment N.E.C	28	27	1212	267
21	Mfg. of motor vehicles trailers	29	41	330	152
22	Mfg. of other transport equipment	30	31	265	196
23	Mfg. of furniture	31	274	1753	1109
24	Other manufacturing	32	242	3406	1129
25	Repair, installation of machinery and equipment	33	144	839	816
26	Electricity gas steam supply	35	13	176	67
27	Water supply, sewerage, Waste management	36 to 39	36	226	114
28	Construction of buildings	41 to 43	193	1678	1619
29	Wholesale, retail trade repair of motor vehicles	45 to 47	0	0	0
30	Transportation and storage	19 to 53	127	1024	480
31	Accomodation and food service activities	55 & 56	423	5062	2385
32	Information and communication	58 to 63	340	2279	1441
33	Financial and insurance activities	64 to 66	95	593	277
34	Real estate activities	68	17	289	200

SL.NO	Industry Group Description (asper NIC 2008)	Division as per NIC 2008	No.of Units	Investment (Plant & Machinery) (in lakhs)	Employment
34	Real estate activities	68	17	289	200
35	Professional, scientific and technical activities	69 to 75	342	2371	1435
36	Administration and support services	77 to 82	319	2113	1614
37	Public administration, compulsory social	84	15	155	103
38	Education	85	84	451	367
39	Human health activities, Social work activities	86 to 88	106	1034	466
40	Arts, entertainment recreation	90 to 93	91	546	
41	Other service activities	94 to 96	408	2621	1246
42	Activities households as employs; undifferentiated	97 to 98	0	0	0
43	Activities of extraterritorial organizations and bodies	99	0	0	0
	TOTAL		5935	53017	28554

Source: General Manager, Dist. Industrial Centre, Nagercoil-4

17.7 KHADI AND VILLAGE INDUSTRIES

Year: 2018- 19

Sl.No	Industry	Production (Rs. In lakhs)	Sales (Rupees in lakhs)	Employments	Earnings (Rs. In lakhs)
I. Khadi					
1	Khadi production	32.77	39.93	30	2.60
2	Other production	14.91	-	76	2.78
3	Khadi sales	47.68	67.68	-	
II. Village Industries					
1	Soap Industry	5.70	164.40	4	45.60
2	Leather Industry	15.93	15.93	2	0.75
3	Honey packing	160.54	160.54	4	30.58
4	Village Industries	-	-	-	0.23
5	Co-op Societies	182.17	341.52	24	75.80

17.8 NO. OF PRINTING PRESSES

Year: 2018-19

SL. NO.	Name of the District / Municipality	Number
1	Agastheeswaram	7
2	Killiyoor	4
3	Kurunthencode	3
4	Melpuram	2
5	Munchirai	1
6	Rajakkamangalam	2
7	Thiruvattar	2
8	Thovalai	1
9	Thuckalay	3
10	Nagercoil Municipality	6
11	Padmanabapuram Municipality	2
12	Kuzhithurai Municipality	3
13	Colachel Municipality	2

17.9 NO. OF PHOTOCOPY (XEROX) CENTRES

Year: 2018-19

SL. NO.	Name of the District / Municipality	No. of Xerox Centers
1	Agastheeswaram	4
2	Killiyoor	3
3	Kurunthencode	2
4	Melpuram	1
5	Munchirai	1
6	Rajakkamangalam	4
7	Thiruvattar	1
8	Thovalai	1
9	Thuckalay	3
10	Nagercoil Municipality	15
11	Padmanabapuram Municipality	7
12	Kuzhithurai Municipality	5
13	Colachel Municipality	5

Source: General Manager, Dist. Industrial Centre, Nagercoil-4.

18. FACTORIES

18.1 REGISTERED AND WORKING FACTORIES

Year: 2018-19

Sl.No.	Item	Numbers
1	2	3
1	Factories on the Register at the beginning of the year	835
2	Factories added during the year	3
3	Factories removed during the year	0
4	Factories on the register at the end of the year	838
5	Number of working factories	488
6	Number of workers	23150
7	Number not working (Default) Factory	350

Source: Inspector of Factories, Thirunelveli (2013-14)

18.2 EMPLOYMENT IN WORKING FACTORIES

Year:2018-19

Sl.No.	Private Sector	No. of Factories	Numbers of workers
	Item		
1	2	3	4
1	Processing of Fish	3	150
2	Processing of Milk	4	258
3	Floor Milling	1	75
4	Rice Milling	3	51
5	Processing of Tea	1	18
6	Processing of Edible nuts	283	16118
7	Grinding of Spices	3	67
8	Spinning of Cotton Fiber	1	68
9	Manufacturing of other floor covering	1	61
10	Manufacturing of Nets	71	2623

18.2 EMPLOYMENT IN WORKING FACTORIES(Contd..)

Year : 2018 - 19

Sl.No.	Private Sector	No. of Factories	Numbers OF WORKERS
	Item		
11	Manufacturing of Garments	0	0
12	Saw Mill	5	65
13	Manufacturing of Veneer Sheets	9	150
14	Manufacturing of Papers	0	0
15	Manufacturing of Papers Boards	2	51
16	Manufacturing of Cartons	0	0
17	News Paper	0	0
18	Manufacturing of Drugs	0	0
19	Manufacturing of Soaps	3	52
20	Manufacturing of Salts	3	68
21	Retreading of Tyres	2	22
22	Rubber Products	22	1561
23	Manufacturing of Poly Bags	0	0
24	Manufacturing of Bricks	3	53
25	Manufacturing of Building Materials	0	0
26	Manufacturing of Rubber wood & Chemical Plant	3	45
27	Manufacturing of Fabricated Structural Products	0	0
28	Manufacturing of Fabrication Stamping	0	0
29	Manufacturing of Stabilizer	0	0
30	Manufacturing of Other Electronic Components	8	153
31	Manufacturing of Coir & Brushes	1	30
32	Manufacturing of generator for Electricity	2	51
33	Maintenance of repair Of Motor vehicles	54	1360
	Total	488	23150

Source: Deputy Director of Industrial safety and health -II, Tirunelveli-7

18.3 UNIONS: INDUSTRIAL DISPUTES BY STRIKES AND LOCKOUTS AND GHERAOS

Year: 2018 -19

Sl.No.	Items	Numbers
1	2	3
1	Arasu Rubber Corporation 17.05.2018 - 25.05.2019 (Total 9 days)	1

Source: 1. Assistant Commissioner of Labour, (Conciliation) Nagercoil
2. Deputy Commissioner of Labourers, Tirunelveli..

19. LOCAL BODIES

19.1 MUNICIPAL BODIES AREA AND POPULATION BY GRADES

Year 2018-19

Sl.No	Classification of Municipal Bodies	Number	Area (Sq.Km.)	Population (In '000')
1	2	3	4	5
1	Corporations	1	24.27	225
2	Special Grade	Nil	Nil	Nil
3	Selection Grade	Nil	Nil	Nil
4	First Grade	Nil	Nil	Nil
5	Second Grade	3	16.8	66
6	Third Grade	Nil	Nil	Nil
7	Township Committee	Nil	Nil	Nil

Source: Population Census - 2011

19.2 MUNICIPAL BODIES BY TALUKS

Year:2018-19

Sl. No.	Taluk	Corporations	Grade of Municipal Councils					Township Committees	Total
			Special Selection	First	Second	Third			
1	2	3	4	5	6	7	8	9	10
1	Agasteeswaram	1	-	-	-	-	-	-	1
2	Thovalai	-	-	-	-	-	-	-	-
3	Kalkulam	-	-	-	2	-	-	-	2
4	Vilavancode	-	-	-	-	1	-	-	1
5	Killiyoor	-	-	-	-	-	-	-	-
6	Thiruvattar	-	-	-	-	-	-	-	-
	Total	1	-	-	-	3	-	-	4

19.3 PANCHAYAT UNIONS/VILLAGE PANCHAYATS/TOWN PANCHAYAT

Year: 2018-19

Sl. No.	Development Districts	Panchayat Union	Village Panchayats	Town Panchayats
1	3	4	5	6
1	Kanyakumari	9	95	55

19.4 REVENUE DIVISIONS, TALUKS, FIRKAS AND REVENUE VILLAGES

Year: 2018-19

Sl. No.	Revenue Divisions	Revenue Taluks	Revenue Firkas	Revenue Villages
1	2	3	4	5
1	2	6	18	188

19.5 TAX COLLECTED BY CORPORATION MUNICIPALITY, PANCHAYAT UNION, TOWN PANCHAYAT VILLAGE PANCHAYAT

(in lakhs)

Year: 2018-19

Item	Corporation	Municipality	Panchayat union	Town panchayat in lakhs	Village Panchayat
1	2	3	4	5	6
Property	2658.87	731.46	639.65	1234.19	853.19
Professional				322.85	
Non-tax				554.15	
Total				2685.24	

Source:1. A.D Panchayat & Municipalities

2. A.D Town Panchayats, Nagercoil.

3. All Panchayat Unions

20. LABOUR AND EMPLOYMENT

20.1 NO. OF PERSONS REGISTERED DURING THE YEAR AND TOTAL NO. OF PERSONS WAITING UPTO THE END OF THE YEAR AS PER LIVE REGISTER

Year: 2018-19

Sl. No.	Type of Employment Exchange	No. of Persons registered during the year 01.04.18 - 31.03.19	Total No. of persons waiting upto the end the year 31.03.2014
1	2	3	4
1	District Employment Office, Nagercoil	30605	225758

Source: Assistant Director ,District Employment Office, Nagercoil

20.2 NO. OF PLACEMENTS DURING THE YEAR

Year: 2018-19

Sl.No.	Type of Employment Exchanges	Placements From 1.4.2018- 31.3.2019
1	2	3
1	District Employment Office Nagercoil	120

Source: District Employment Office, Nagercoil

LEGAL SERVICE



21. LEGAL SERVICES
21.1 JUDICIAL DIVISION AND ORIGINAL JURISDICTION

Year: 2018 -19

Sl. No.	Item	Number
1	2	3
1	Principal District Court and District Session Court	5
2	Chief Judicial Magistrate Court	1

Source: District Session Judge, Nagercoil

21.2 RESULTS OF CIVIL AND REVENUE CASES IN THE COURTS OF ORIGINAL JURISDICTION CIVIL SUITS REGULAR

Year: 2018-19

Item	Number
Original Suit	2376

Source : District Session Judge, Nagercoil

21.3 RESULTS OF CIVIL AND REVENUE CASES IN THE COURTS OF ORIGINAL JURISDICTION CIVIL SUITS REGULAR **Year: 2018-19**

Item	Number
Original suit	2376

Court of Small Causes, Year: 2018-19

Item	Number
Nil	Nil

S.C Court of Small Causes, Year: 2018-19

Item	Number
Nil	Nil

21.4 RESULTS OF CIVIL AND REVENUE CASES IN THE COURTS OF ORIGINAL JURISDICTION CIVIL SUITS / CRIMINAL REGULAR

Year: 2018-19

Pending from the Last Year	Instituted during the year	Total for disposal	Disposed of	Pending during the year
Civil -14890	8477	23367	8603	14764
Criminal - 16314	10271	26585	11276	15309

21.5. NATURE OF FREE LEGAL AVAILABLE AND NO. OF BENEFICIARIES, NO. OF CASES DISPOSED OFF IN LOK ADALAT DURING THE YEAR

Year: 2018-19

Nature of free legal available	No. of Beneficiaries	No. of cases disposed off in LokAdalat
Legal & non legal	NIL	NIL

Source : **District Session Judge, Nagercoil**



21.6 NO. OF ADVOCATES PRACTICING IN COURTS

Year: 2018-19

Sl.No.	Name of the Court	No. of Advocates Practicing
1	Bar Association, Nagercoil	995
2	Bar Association, Boothapandi	62
3	Bar Association, Padmanabhapuram	270
4	Bar Association, Eraniel	109
5	Bar Association, Kuzhithurai	430
	Total	1866

Source: **District Session Judge, Nagercoil**

LIBRARY



22.1. List of Head and Branch Libraries in the district all the details of Members, Books available and Readers.

Year: 2018-19

Place/Name of the Head/Branch	Members (Nos.)	No. of Books available	Number of Readers
District Central Library, Nagercoil	1	110862	53752
Branch Library	21	476566	427459
Village Library	109	859237	1109374
Part time Library	4	0	21642
Total	135	1446665	1612227

Source : District Library Office, Nagercoil

22.1 No of Periodicals available (cont..)

	District Central Library	Branch Library	Village Library	Part time Library	Total
Daily	22	17	14	2	55
Weekly	14	11	10	-	35
Bi Monthly	6	5	5	-	16
Monthly	104	101	93	-	298
Quarterly	2	2	-	-	4

22.2. Number of Libraries housed in Government Building/Rental Building.

Year: 2018-19

Libraries in Government Building (in Nos.)	Rent free (in nos)	Libraries in Rental Building in (Nos.)
45	90	Nil

Source: District Head Library Office, Nagercoil.

22.3 Number of Reading Rooms

Year: 2018-19

Sl.No.	Name of the Block / Municipality	Name and Place of Libraries	Number of Reading Room
1	District Central Library, Nagercoil Municipality	District Central Library, Vadasery, Nagercoil	1
Branch Library.			
1	Thovalai Block	Branch Library, Aralvoimozhi	1
2	Agasteeswaram Block	Branch Library, Agasteeswaram	1
3	Agasteeswaram Block	Branch Library, Azhagappapuram	1
4	Agasteeswaram Block	Branch Library, Anjugramam	1
5	Agasteeswaram Block	Branch Library, Suchindram	1
6	Kurunthancode Block	Branch Library, Kallukuttam	1
7	Kurunthancode Block	Branch Library, Karankadu	1
8	Kurunthancode Block	Branch Library, Manavalakurichi	1
9	Kurunthancode Block	Branch Library, Manday Market	1
10	Kurunthancode Block	Branch Library, Ammandivilai	1
11	Kurunthancode Block	Branch Library, Kovillan vilai	1
12	Killiyoor Block	Branch Library, Killiyoor	1
13	Killiyoor Block	Branch Library, Midalakadu	1
14	Thuckalay Block	Branch Library, Padmanabhapuram	1
15	Melpuram Block	Branch Library, Edaicode	1
16	Melpuram Block	Branch Library, Arumani	1
17	Munchirai Block	Branch Library, Villathurai	1
18	Munchirai Block	Branch Library, Painkulam	1
19	Munchirai Block	Branch Library, Kuzhithurai	1
20	Thiruvattar Block	Branch Library, Thirunanthikarai	1
21	Colachel Municipality	Branch Library, Colachel	1
Village Library			
	Agasteeswaram Block		
1	"	Village Library, Arumugapuram	1
2	"	" Myladi Puthoor	1
3	"	" Kanyakumari	1
4	"	" Kottaram	1
5	"	" Kovalam	1
6	"	" Pottalkulam	1
7	"	" Parappuvilai	1

8	"	" Swamythoppu	1
9	"	" Saravanatheri	1
10	"	" Nainaaputhoor	1
11	"	" Sukuparitherivilai	1
12	"	" Parappuvilai	1
13	"	" Chinna muttom	1
14	"	Therku - "Baghavathipuram	1
15	"	" ThenThamarai	1
16	"	Kulam " Pooviyoor	1
17	"	"Chanthaiyadi	1
18	"	" Vavathurai	1

22.3 Number of Reading Rooms(Contd...)

Sl.No.	Name of the Block	Name and Place of Libraries	Number of Reading Room
1	2	3	4
19	Kurunthancode Block	Village Library, Aalanchi	1
20	"	" Kadiapattinam	1
21	"	" Konnakuzhivilai	1
22	"	" Kodimunai	1
23	"	" Kurunthencode	1
24	"	" Kurumbanai	1
25	"	" kunnankadu	1
26	"	" Mela Kattimancode	1
27	"	" Mallancode	1
28	"	" Nettancode	1
29	"	" Peyankuzhi	1
30	"	" Konankadu	1
31	"	" Punnaivilai	1
32	"	" Sahayanagar	1
33	"	" Saral	1
34	"	" Srikrishnapuram	1
35	"	" Vanniyakudi	1
36	"	" Veerani	1
37	"	" Villukuri	1
38	"	" Mottavilai	1
39	"	" Paduvakarai	1
40	Rajakkamangalam Block	Village library ,Alathankarai	1
41	"	" Ethamozhi	1
42	"	" Ganapathipuram	1
43	"	" Orumavilai	1
44	"	" Chadayal puthoor	1

45	"	"	Kiramam	1
46	"	"	Keela Puthalam	1
47	"	"	Madathattuvilai	1
48	"	"	Manakudi	1
49	"	"	Maravankudiruppu	1
50	"	"	Melatharavilai	1

22.3 Number of Reading Rooms(Contd...)

Sl.No.	Name of the Block	Name and Place of Libraries	Number of Reading Room
1	2	3	4
51	"	" Pallam	1
52	"	" Puthanthurai	1
53	"	" Puthalam	1
54	"	" Thengamputhoor	1
55	"	" Vellichandai	1
56	Thuckalay Block	Village Library ,Muthalakurichi	1
57	"	" Mullachan Vilai	1
58	"	" Thiruvithamcode	1
59	"	" Thikkanangkode	1
60	"	" Thodukulam	1
61	"	" Vayakkarai	1
62	"	" Semparuthivilai	1
63	"	" Vellicode	1
64	Killiyoor Block	Village Library ,Appicode	1
65	"	" Edavilagam	1
66	"	" Elavuvilai	1
67	"	" Enayamputhenthurai	1
68	"	" Karungal	1
69	"	" Karavilai	1
70	"	" Kazhapparai	1
71	"	" Mathapuram	1
72	"	" Midalam	1
73	"	" Mullankinavilai	1

74	"	" Nalloor	1
75	"	" Paloor	1
76	"	" Parambuvilai	1
77	"	" Pothiyavilai	1
78	"	" Puttetti	1
79	"	" Thozhicode	1
80	"	" Vencode	1
81	"	"	1
82	"	Vizhunthayampalam " Thottathuvilai	1

22.3 Number of Reading Rooms(Contd...)

Sl.No.	Name of the Block	Name and Place of Libraries	Number of Reading Room
83	Munchirai Block	Village Library ,Madacheri	1
84	"	" Marayapuram	1
85	"	" Panavilai	1
86	"	" Vaavarai	1
87	Thiruvattar Block	Village Library, Attoor	1
88	"	" Kulaseharam	1
89	"	" Ponmanai	1
90	"	" Payanam	1
91	Melpuram Block	Village Library,Malaicode	1
92	"	" Manchalumudu	1
93	"	" Parakkuntu	1
94	"	" Pacode	1
95	"	" Palugal	1
96	"	" Thiruttuvapuram	1
97	"	" Unnamalaikadai	1
98	Thovalai Block	Village Library Ananthapadmanabapuram	1
99	"	Chenbagaramanputhoor	1
100	"	Thovalai	1
101	"	Veeranarayanamangalam	1
102	"	Samathuvapuram	1
103	Nagercoil Municipality	Village Library, Kalainagar	1
104	"	" Melaperuvilai	1
105	"	" Peruvilai	1
106	"	" Municipality Park, Nagercoil	1
107	"	Sarakkalvilai	1

108	"	Christober Nager	1
109	"	Puthukudiyiruppu	1
Part time Library			
1	Agastheeswaram Block	Kamarajmanimandapam	1
2	Munchirai Block	Samathuvapuram Kalinkarajapuram	1
3	Kurunthencode Block	Reethapuram	1
4	Rajakkamangalam	Pozhikkarai	1

Source: District Library Office, Nagercoil

23. MINING AND QUARRYING

23.1 No. of Mining and Quarrying units in the District

Year: 2018-19

Sl.No	Name of the mineral	Number of	
		Mining	Quarrying
1	Raw sand (Garnet and associated mineral)	9	0
2	Rough stone	Nil	43
3	Granite	Nil	3
4	Earth / Gravel	Nil	1

Source :

23.2. Classification – wise production during the year

Year: 2018-19

Sl.No	Name of the Minerals	Production (in tons)	Value (in Rs)
1	Raw sand (Garnet and associated mineral)	614500 tons	20055134
2	Rough stone	1285131 (CBM)	76125065
3	Garnite	Nil	Nil
4	Gravel / Earth	1374105 (CBM)	36103650

Source: A.D. Mines

24. MANUFACTURING SECTOR

24.1 Number of food and allied manufacturing units in the District

YEAR : 2018-19

Name of the Taluk	Description of the Industry	No of Factory	All Empl oyees	Value of Outpu t Rs in lakhs	Value adde d
1	2	3	4	5	6
Agastheeswaram,	Cashew	14	455	-	-
	Milk product	2	22	-	-
	Salt making	5	168	-	-
	Water Processing	3	156	-	-
Kalkulam	Cashew	80	4100	-	-
	Snacks making	1	16	-	-
	Tea	1	18	-	-
	Aerated drinks	1	21	-	-
	Milk product	2	180		
Thovalai,	Cashew	6	160	-	-
	Milk product	1	33	-	-
Vilavancode,	Cashew	183	11403	-	-
	Milk product	2	73	-	-
Total		301	16805		

Source: Deputy Director of Industrial safety and health -II

Tirunelveli-7

**24.2 Number of non-food manufacturing units in the
District(Cont...)**

Year: 2018-19

Name of the Taluk	Description of the Industry	No. of Factories	Employess	Value of Output (Rs in Lakhs)	Value added
Agasthees warm	Automobile workshop	19	661	-	-
	Blue metal	1	20	-	-
	Coir products	3	186	-	-
	Carrugated boards	1	24	-	-
	Cotton Spinning	1	68	-	-
	Engineering works	2	22	-	-
	Fishnet making	25	1050	-	-
	Garnet manufacturing	1	25	-	-
	Lube oils	1	18	-	-
	Mono filaments making	1	11	-	-
	Pharmo making	2	36	-	-
	Plastic moulded goods	1	30	-	-
	Printing	9	195	-	-
	Rubber products	12	1145	-	-
	Tile making	1	37	-	-
Tire retreaing	1	12	-	-	

**24.2 Number of non-food manufacturing units in
the District(Cont...)Year: 2018-19**

Name of the Taluk	Description of the Industry	No. of Factorie s	Employes s	Value of Output (Rs in Lakhs)	Value added
Kalkulam	Automobile workshop	4	98	-	-
	Cement product	2	30	-	-
	Electronic product	7	153	-	-
	Engineering works	1	12	-	-
	Fishnet mono fiber product	2	35	-	-
	Filamen making	8	99	-	-
	Gloves packing (surgical)	2	116	-	-
	Match making	2	17	-	-
	Plastic optical frames	1	27	-	-
	Power generation	2	51	-	-
	Printing	3	54	-	-
	Processing of metals	2	36	-	-
	Readymix concrete	1	11	-	-
	Rubber products	5	206	-	-
	Soap making	2	33	-	-
	Steel products	1	28	-	-
Tile making	2	79	-	-	

24.2 Number of non-food manufacturing units in the District(Cont...) Year: 2018-19

Name of the Taluk	Description of the Industry	No. of Factorie s	Employes s	Value of Output (Rs in Lakhs)	Value added
Vilavan code	Aluminium containers	5	201	-	-
	Concrete poles	1	42	-	-
	Containers	1	13	-	-
	Engineering works	2	54	-	-
	Fiber products	2	93	-	-
	Fishnet making	2	29	-	-
	Floor mats	1	61	-	-
	Granite processing	2	74	-	-
	Hollow bricks	2	22	-	-
	Match making	1	22	-	-
	Paper board	1	17	-	-
	Printing	2	67	-	-
	Rubber products	3	108	-	-
	Saw mill	2	57	-	-
	Soap making	1	19	-	-
	Veneers making	1	10	-	-
Total		187	6345		

24.2 Number of non-food manufacturing units in the District(Cont...) Year: 2018-19

Year: 2018- 19

Name of the Taluk	Description of the Industry	No of factory	All Employees	Value of output Rs in lakhs	Value added
Thovalai	Automobile workshop	1	10	-	-
	Bricks making	3	53	-	-
	Cement packing	1	15	-	-
	Concrete mix	1	11	-	-
	Electro plating	1	15	-	-
	Engineering works	4	79	-	-
	Fishnet making	3	60	-	-
	Industrial oxygen	1	15	-	-
	Kitchen equipment	3	86	-	-
	Paper board	1	24	-	-
	Pharma making	1	35	-	-
	Plastic utilities	1	37	-	-
	Plywood making	2	80	-	-
	Rubber products	2	80	-	-
	Spinning	1	150	-	-
	Tile making	1	36	-	-
	Tyre retreading	1	10	-	-
	Wind farm	1	10	-	-
	Current transformer and potential transformer	1	25	-	-

Source: Deputy Director of Industries Safety and Health II - Tirunelveli-7.

25. MEDICAL SERVICES

25.1 No. of Medical colleges in the Dist. With Students and Teachers

Year : 2018-19

Sl.No	Name of the Institution	Students			Teachers
		Boys	Girls	Total	
1	2	3	4	5	6
1	Govt. Medical college, (Allopathy) Asaripallam	222	284	506	194
2	Sree Mookambika Institute of Medical Science College	215	374	589	108
II	Dental College				
3	Sree Mookambika Institute of Dental Science College, Kulasekaram	64	290	354	52
III	Homeopathy				
4	Sarada Krishna Homeopathic Medical College, Kulasekaram	114	495	609	59
5	White Memorial Homeopathy College, Attoor	81	317	398	38
6	Mariya Homeopathic Medical College, Munchirai	43	123	166	
IV	Siddha				
7	ATSVS Sidda Medical College, Munchirai	52	206	258	31
8	Maria Diddha Medical College and Hospital, Attoor	42	110	152	
V	Ayurveda				
9	Government Ayurvedic College, Nagercoil	35	169	204	31
10	Mariya Ayurveda Medical College and Hospital, Attoor	42	124	166	
VI	Yoga and Naturopathy				
11	Sree Ramakrishna Yoga and Naturopathy College, Kulasekaram	88	282	370	

25.2 Number of college of Pharmacy with students and Teachers

Year : 2018-19

Sl.No	Name of the Institution	Students			Teachers
		Boys	Girls	Total	
1	2	3	4	5	6
1	Nadar Mahajana Sangam College of Pharmacy, Mathur	21	220	241	15

25.3 No.of Medicals stores in the District (Category-wise)

Year:2018- 19

Sl.No.	Item	Number of Medical Stores
1	2	3
1	Indian Medicine	27
2	English Medicine	975

Source7890-: Asst.Director of. Drugs, Control of Tirunelveli Zone

25.4 No. of Veterinary Colleges with Students and Teachers

Year: 2018-19

Sl.No.	Name of the Institution	Students			Teachers
		Boys	Girls	Total	
1	2	3	4	5	6
Nil					

26. MOTOR VEHICLES

26.1 No. of Motor Vehicles (Category-wise) on road Up to the end of the year Year:2018-19

Stage Carriage		Auto Rickshaw	Ordinary Taxi	Motor Cab	Maxi cab
Public	Private				
820	103	9421	-	1351	822

Omni Buses	Private Service Vehicle and others	School Bus	Ambulance	Fire Fighter	Light Commercial Vehicle	Articulated Vehicle	
						State Permit	National Permit
118	71	1670	198	0	3789	4231	612

Lorry		Tractor/Trailer	Total Commercial Vehicles
State Permit	National Permit		
9151	2082	6	3445

Non Commercial Vehicles

Motor Cycles & Scooters	Moped	Tri-Cycle Auto	Motor Car	Jeep
395507	22568	-	56071	-

Station Wagon	Tractor	Three Wheeler	Four Wheeler	Road Rollers	Others	Total Non-Commercial Vehicles
-	938	176	-	3	1523	476786

Table 26.1 Cont...

Total Commercial Vehicles	Total Non-commercial Vehicles	Gand Total (Commercial + Non Commercial)
34445	476786	599231

26.2 No of Motor Vehicle (Category wise) Registered during the year 2018-19

Sl.No	Category	During the year
1	Commercial Vehicle	3568
2	Non Commercial Vehicle	50890
	Total	54458

26.3. NO. OF PERSONS ISSUED WITH DRIVING LICENCE

Sl.No.	Category	No.of Driving Licence issued
1	2	3
1	New	33044
2	Renewal	21994

Source :RTO Nagercoil & Marthandam

27. NON-CONVENTIONAL ENERGY GENERATION

27.1 NO. OF SOLAR ENERGY GENERATING UNITS IN THE DISTRICT WITH PRODUCTION DATA

Year: 2018-19

SL. NO.	Name and place of solar energy system exist	Instalrled capacity in KW	Generate (HL-WSL)
1	Indra Jenkins Asha Hospital, Thuckalay	9.75	8.8
2	B. Kingsly, Ramanputhoor	2	1.8
3	S. Therasammal Ramanputhoor	5	4.5
4	John Jacob Singh Ponnian, Marthandam	2	1.8
5	Arul Singh, Kurusady	2	1.8
6	Bommy W/o. Rajesh, Marthandam	3	2.7
7	M. Subramonia Pillai, Nagercoil	1	0.9
8	Selvaraj, Reethapuram	1	0.9
9	Gnana Vidhya Mandhir CBSE School	30	27
10	Amma Part, Muttom	1.5	1.4
11	Ananthan, Eathamozhi	3	2.7
12	Syed Meeran Arif, Elankadai	3	2.7
13	Ajisha Fathima Ibrahim, Kottar	3	2.7
14	Sahul Hameed, Thuckalay	3	2.7
15	S. Alex, Oalapallam	4	3.6
16	Gopala Krishnan Potti, Colachel	2	1.8
	Total	75.25	67.8

Source : Assistant Engineer, TEDA, DRDA, Nagercoil

27.2 NO. OF WIND MILLS GENERATING UNITS WITH PRODUCTION DATA

Year: 2018-19

SL. NO.	Name and Place of Wind Mills Generation exist	Install Capacity(in Mega Units)	Generation(in Mega Units)
1	Wind mills at Muppandal area and Kanyakumari area(239 Nos)	118.165 MW	454.43 M.U

Soruce : SE, KKEDC, TNEB, Nagercoil

POLICE AND PRISON



28. POLICE AND PRISONS

28.1 POLICE FORCE

Sl.No.	Name of the city	Year	No. of Police Station	All women police station	Out Posts	Actual Police Strength
1	2	3	4	5	6	7
1	Kanniyakumar i District	2018-19	33	04	02	2052

Road Accident Particulars for Kanniyakumai District During the year 2018-19

Sl.No	Total number of Accident	No of persons injured	No of persons killed
1	1446	1416	236

Source : Superintendent of Police, Nagercoil

28.2 COGNIZABLE OFFENCES UNDER INDIAN PENAL CODE

Year : 2018-19

SL. NO.	IPC Cases	Number of Cases Reported	
		2018	2019
	Total cognizable crime under IPC	3870	4820

Source : Superintendent of Police, Nagercoil

28.3 PRISONS AND CONVICTS

Year: 2018-19

Sl.No.	Classification of Prisons	Number
1	2	3
1	Central Prisons	-
2	State Prison for Women	-
3	Sub-Jails	2
4	Special Sub-Jails	-
5	Open Air Prison	-
6	Fifth Garden (Salem)	-
7	Borstal School	-
8	District Jail,Nagercoil	1

(Table28.3 contd)

Classification of convicts

Sl.No	Length of Sentences	Male	Female	Total
1	2	3	4	5
1	Below one year	-	-	-
2	Above one year and not exceeding two years	-	-	-
3	Above two years and not exceeding five years	-	-	-
4	Exceeding five years and not exceeding ten years	-	-	-
5	Exceeding ten years	-	-	-
6	Life Sentence	-	-	-
7	Sentence to death	-	-	-
Total		-	-	-

Source: Superintendent of District Jail, Nagercoil

28.4 NO. OF CASES REGISTERED UNDER P.C.R.

Year 2018-19

SLNo	Name of the Stations	No. of Cases Registered under P.C.R.	Central POA Act
1	2	3	
1	P.C.R Unit Nagercoil	-	-
2	Local Police Station	-	21

Source: Supt. of Police, Nagercoil.

28.5 NO. OF CASES REGISTERED AGAINST WOMEN

Year: 2018-19

Sl. No.	Nature of Crime	No. of Cases	
		01.04.2018 to 31.12.2018	01.01.2019 to 31.03.2019
1	Rape	6	1
2	Molestation	15	7
3	Cruelty by husband	4	1
4	Kidnapping womens & Girls	30	4
5	POCSO Act	54	17
6	TN women Harassment	326	80
7	Dowry Prohibition Act	52	15
	Total	487	125

Source: Supt.Of Police, Nagercoil.

29.1 PUBLIC HEALTH AND MEDICAL SERVICES RENDERED BY ORGANISATIONS AND INDIVIDUAL

Year:2018-19

Sl.No.	Items	Numbers
1	2	3
1	Hospitals (including T.B. Hospital)	-
2	Dispensaries	-
3	Primary Health centre	39
4	Urban Primary Health Centre	8
5	Nursing Home	-
6	Maternity & Child Welfare Clinic	-
7	Allopathy	47
8	Ayurvedic	5
9	Siddha	-
10	Homeopathy	2
11	Unani	27

Source: Dy. Director of Health Services , Nagercoil.

29.2 NO. OF PRIMARY HEALTH CENTRES WITH SUB-CENTRES

Year:2018-19

Sl.No.	Name of the Block/ Municipality	No. of Primary Health Centers	Urban PHC	No. of Sub- Centers
1	2	3	4	5
1	Thovalai	5	-	20
2	Agasteeswaram	4	-	27
3	Rajakamangalam	3	-	26
4	Kurunthancode	4	1	34
5	Killiyoor	4	1	29
6	Munchirai	5	-	35
7	Melpuram	5	1	33
8	Thiruvattar	5	-	31
9	Thuckalay	4	1	32
10	Nagercoil	-	5	-
	TOTAL	39	8	267

30. PRINTING AND PUBLICATION

30.1 NO. OF NEWS PAPERS, WEEKLY MAGAZINES, MONTHLY MAGAZINES ETC., PUBLISHED Year: 2018-19

NUMBER OF NEWSPAPERS (Language & Periodicity - wise)									
Languages	Dailies	Tri/Bi-weeklies	Weeklies	Fort-nightlies	Monthlies	Quarterlies	Others	Annuals	Total
Tamil	6	-	1	-	1	-	-	-	8
English	-	-	-	-	-	-	-	-	-

Source: Krishna Book and Paper Store, Nagercoil

30.2 NO. OF PUBLISHERS IN THE DISTRICT OTHER THAN NEWS PAPERS AND MAGAZINES

Year: 2018-19

Sl.No.	Name of the Block / Municipality	No. of Publishers
1	2	3
1	Nagercoil Municipality	12
2	Padmanabhapuram Municipality	2
3	Thovalai Block	1
4	Rajakkamangalam Block	1
	Total	16

Source : Kalachuvadu Publications

30.3 NO. OF PRINTING PRESSES IN THE DISTRICT

Year: 2018-19

Sl.No.	Name of the District	No. of the Printing Press filed UAM during the year	Type of the Press (Letter Press/Off set/Litho/Colour Graphics)
1	2	3	4
1	Kanyakumari	38	Printing

Source: G.M.District Industrial Centres, Nagercoil-4.

PRICE INDICES

31.1 WHOLESALE PRICE INDEX NUMBERS OF TAMIL NADU 2018-19 (BASE YEAR 1970-71=100)

MONTH	PRIMARY ARTICLES	FOOD ARTICLES	NON-FOOD ARTICLES	MINERALS	FUEL POWER LIGHT	MANUFACTURING PRODUCTS	ALL COMMODITIES
APRIL'18	3802.72	4673.01	2422.94	2561.4	4011.13	2594.20	3275.09
MAY'18	3808.87	4679.73	2428.36	2562.39	4109.87	2597.60	3283.04
JUNE'18	3815.15	4690.38	2427.71	2562.39	4113.49	2600.72	3287.84
JULY'18	3817.50	4692.13	2431.15	2562.39	4111.48	2604.16	3290.52
AUG'18	3819.05	4693.00	2434.37	2550.55	4124.72	2608.78	3293.80
SEPTEMBER'18	3822.60	4692.27	2442.21	2619.92	4232.55	2615.63	3302.20
(BASE YEAR 2011-12=100)							
OCTOBER'18	153.98	156.74	140.24	172.58	126.38	123.10	130.54
NOVEMBER'18	157.13	157.27	159.38	172.58	122.96	123.38	130.89
DECEMBER'18	161.07	159.65	173.32	172.58	105.75	123.74	129.31
JANUARY'19	167.37	164.26	190.23	172.58	102.41	123.69	130.18
FEBURARY'19	158.11	160.18	149.81	172.19	110.08	124.62	129.87
MARCH'19	152.64	154.25	146.18	172.19	113.78	124.92	129.41

Source: Department of Economics & Statistics, Chennai-6.

**31.1 ANNUAL AVERAGE WHOLESALE PRICE INDEX NUMBERS FOR
TAMILNADU**

Base Year : 1970-71 = 100							Base Year : 2011-12 = 100
ITEM	2012-13	2013-14	2014- 15	2015-16	2016- 17	2017- 18	2018-19
	1	2	3	4	5	6	1
PRIMARY ARTICLES	2560.89	2572.20	2911.16	3118.56	3422.96	3761.30	155.48
FUEL,POWER,LIGHT	2783.61	2798.52	2816.09	2858.35	3235.39	3869.57	114.15
MANUFACTURED PRODUCTS	1844.08	1964.37	2095.09	2273.17	2376.14	2535.46	122.71
ALL COMMODITIES	2251.31	2421.66	2547.17	2736.04	2953.94	3222.86	128.73

Source: Department of Economics & Statistics, Chennai-6.

31.2A. CONSUMER PRICE INDEX NUMBERS FOR INDUSTRIAL WORKERS 2018-19

MONTH	CHENNAI .	TIRUCHI .	MADURAI .	COIMBA -TORE .	COONNOOR .	SALEM .	CUDDA-LORE ..	NAGER-COIL ..	VELLORE ..	TUTICORIN ..
APRIL'18	267	284	277	273	293	274	154	162	150	155
MAY'18	267	284	279	274	295	278	156	164	151	158
JUNE'18	268	289	281	279	298	281	155	165	152	160
JULY'18	269	290	283	277	315	284	157	165	152	159
AUG'18	272	293	282	276	314	283	155	162	152	159
SEPTEMBER'18	271	293	281	275	314	282	155	161	151	156
OCTOBER'18	269	295	281	280	314	283	155	163	152	159
NOVEMBER'18	275	293	287	281	316	283	156	165	153	158
DECEMBER'18	274	290	287	280	315	289	158	165	153	157
JANUARY'19	279	298	291	286	325	292	160	166	155	159
FEBURARY'19	278	296	292	282	325	287	161	164	154	154
MARCH'19	276	293	294	282	325	287	162	164	155	153
AVERAGE	272	292	285	279	312	284	157	164	153	157

*Base Year (2001=100)

** Base year 2011=100

• Source : Director General of Labour Bureau, Shimla

•• Source: Department of Economics & Statistics, Chennai-6.

**31.2B TIME SERIES DATA OF CONSUMER PRICE INDEX NUMBER FOR
INDUSTRIAL WORKERS - CENTRAL SERIES**

(BASE:2001=100)

YEAR	CHENNAI	TIRUCHIRAPALLI	MADURAI	COIMBATORE	COONNOOR	SALEM	ALL INDIA
2006-07	119	119	117	121	117	116	125
2007-08	126	128	123	129	125	124	133
2008-09	139	146	137	140	136	139	145
2009-10	153	160	152	156	154	154	163
2010-11	163	178	165	168	171	166	180
2011-12	176	187	177	178	186	176	195
2012-13	202	216	203	200	209	197	215
2013-14	221	235	222	219	227	220	236
2014-15	234	259	245	235	246	239	251
2015-16	253	262	264	245	265	260	265
2016-17	254	267	265	252	273	267	276
2017-18	264	288	280	268	285	272	284
2018-19	272	292	285	279	312	284	300

Source : Director General of Labour Bureau, Shimla

ANNUAL AVERAGE OF CONSUMER PRICE INDEX NUMBERS FOR INDUSTRIAL WORKERS - CENTRAL SERIES (Conti...)							
Base Year : 2001 = 100							
YEAR	CHENNAI	TIRUCHIRAPALLI	MADURAI	COIMBATORE	COONNOOR	SALEM	ALL INDIA
2013	218	232	218	217	224	216	232
2014	230	253	239	231	241	233	247
2015	248	261	259	243	261	254	261
2016	255	266	265	250	272	268	274
2017	261	285	277	265	281	270	281
2018	269	289	281	275	304	280	295

Source : Director General of Labour Bureau, Shimla

**31.2(C) TIME SERIES DATA OF CONSUMER PRICE INDEX NUMBER
FOR INDUSTRIAL WORKERS - STATE SERIES**

YEAR	CUDDALORE	NAGERCOIL	CUDDALORE	NAGERCOIL
	Old Series - Base Year 1982= 100		New Series - Base Year 2011=100**	
2006-07	521	515		
2007-08	555	552		
2008-09	638	624		
2009-10	728	677		
2010-11	814	783		
2011-12	898	877		
2012-13	1008	973		
2013-14	1126	1059		
2014-15			135*	138*
2015-16			137	139
2016-17			140	145
2017-18			150	158
2018-19			157	164

* 2015 Calender Year Average

** Base Year Shifting w.e.f 01/2015

Source: Department of Economics & Statistics, Chennai-6.

**ANNUAL AVERAGE OF CONSUMER PRICE INDEX NUMBERS FOR
INDUSTRIAL WORKERS - STATE SERIES (Conti...)**

Base Year : 2011 = 100

YEAR	CUDDALORE	NAGERCOIL	VELLORE	TUTICORIN
2015	135	138	135	139
2016	139	142	140	140
2017	147	155	147	150
2018	155	163	151	156

Source: Department of Economics & Statistics, Chennai-6.

31.3 CONSUMER PRICE INDEX NUMBERS FOR SELECTED ESSENTIAL ITEMS IN RURAL TAMIL NADU 2018-19

Base Year : 2012=100

YEAR	FOOD AND BEVARAGES	PAN, TOBACCO AND INTOXICANTS	FUEL & LIGHT	CLOTHING & FOOTWEAR	OTHERS	COMPOSITE INDEX
1	2	3	4	5	6	7
APRIL'18	143.4	161.0	132.0	150.1	135.8	141.3
MAY'18	144.4	162.8	131.6	151.4	136.7	142.3
JUNE'18	145.8	161.7	131.1	152.4	137.2	143.2
JULY'18	147.0	161.5	133.0	153.2	137.3	144.0
AUG'18	146.3	161.3	134.6	153.4	137.8	143.9
SEPTEMBER'18	143.3	160.5	136.1	152.4	139.0	142.7
OCTOBER'18	142.8	162.4	140.1	150.3	143.1	143.9
NOVEMBER'18	143.5	166.3	142.8	150.4	143.5	144.7
DECEMBER'18	144.3	164.9	139.6	150.6	143.7	144.9
JANUARY'19	144.8	164.9	135.7	149.7	143.6	144.9
FEBURARY'19	145	165.7	135	150	143.8	145
MARCH'19	144.9	166.4	137.2	150.6	144.2	145.3
AVERAGE	144.9	165.7	136.0	150.1	143.9	145.1

Source : Ministry of Statistics & Program Implementation, Government of India

**ANNUAL AVERAGE OF CONSUMER PRICE INDEX NUMBERS FOR RURAL –
TAMILNADU (Conti...)**

Base Year : 2012=100

YEAR	FOOD AND BEVARAGES	PAN , TOBACCO AND INTOXICANTS	FUEL & LIGHT	CLOTHING & FOOTWEAR	OTHERS	COMPOSITE INDEX
1	2	3	4	5	6	7
2013	114.2	109.2	106.3	112.02	105.53	110.69
2014	121.24	116.17	110.62	123.06	110.83	117.24
2015	129.53	130.72	115.06	131.26	114.19	123.95
2016	136.86	141.58	116.39	138.53	118.63	130.13
2017	143.09	150.75	123.37	145.23	124	136.27
2018	144.61	161.56	134.57	150.85	137.35	142.69

Source : Ministry of Statistics & Program Implementation, Government of India

**31.4. CONSUMER PRICE INDEX NUMBERS FOR SELECTED ESSENTIAL ITEMS IN URBAN TAMIL NADU
2018-19**

Base Year : 2012=100

YEAR	FOOD AND BEVARAGES	PAN , TOBACCO AND INTOXICANTS	FUEL & LIGHT	CLOTHING & FOOTWEAR	OTHERS	COMPOSITE INDEX
1	2	3	4	5	6	7
APRIL'18	139.3	161.1	125.6	130.6	131.4	139.0
MAY'18	140.3	161.3	125.5	131.1	132.0	139.8
JUNE'18	141.6	161.5	129.0	131.3	132.6	140.6
JULY'18	142.2	162.0	133.1	131.7	133.2	141.2
AUG'18	142.0	158.8	135.6	132.4	133.6	141.3
SEPTEMBER'18	140.1	162.9	138.0	133.3	134.8	141.2
OCTOBER'18	140.5	163.2	140.7	134.4	134.8	142.1
NOVEMBER'18	141.9	163.3	144.5	135.2	134.8	143.1
DECEMBER'18	141.8	163.4	136.3	135.7	134.0	142.5
JANUARY'19	141.7	163.9	128.6	136	134.2	142.3
FEBURARY'19	141.1	164.3	126.3	136.1	134.8	142.1
MARCH'19	142.6	164.6	129.3	136.5	135.4	143
AVERAGE	141.8	164.3	128.1	136.2	134.8	142.5

Source : Ministry of Statistics & Program Implementation, Government of India

**ANNUAL AVERAGE OF CONSUMER PRICE INDEX NUMBERS FOR URBAN – TAMILNADU
(Conti...)**

Base Year : 2012=100

YEAR	FOOD AND BEVARAGES	PAN , TOBACCO AND INTOXICANTS	FUEL& LIGHT	CLOTHING & FOOTWEAR	OTHERS	COMPOSITE INDEX
1	2	3	4	5	6	7
2013	115.46	110.88	105.53	108.36	106.18	110.13
2014	122.1	118.75	106.34	113.97	112.61	117.53
2015	131.19	139.68	112	118.5	116.55	124.51
2016	136.68	146.33	107.23	122.74	120.5	129.68
2017	141.18	153.41	119.38	126.58	124.68	135.36
2018	140.78	161.48	133.34	132.07	132.43	140.43

Source : Ministry of Statistics & Program Implementation, Government of India

**31.5 ALL INDIA & TAMIL NADU
CONSUMER PRICE INDEX NUMBERS FOR
INDUSTRIAL WORKERS
(Base Year 2001=100)**

<i>Period</i>	<i>All India</i>	<i>Tamil Nadu*</i>
2006	123	117
2007	131	124
2008	142	136
2009	157	151
2010	176	166
2011	192	177
2012	209	198
2013	232	221
2014	247	238
2015	261	254
2016	274	263
2017	281	273
2018	295	283

Source: Directorate of Labour Bureau, Shimla

**Average of centres(Chennai,Tiruchirapalli, Madurai, Coimbatore, Coonoor & Salem) in TamilNadu*

31.6. CONSUMER PRICE INDEX NUMBERS FOR SELECTED ESSENTIAL ITEMS IN RURAL & URBAN COMBINED TAMIL NADU 2018-19

Base Year : 2012=100

YEAR	FOOD AND BEVARAGES	PAN, TOBACCO AND INTOXICANTS	FUEL& LIGHT	CLOTHING & FOOTWEAR	OTHERS	COMPOSITE INDEX
1	2	3	4	5	6	7
APRIL'18	141.3	161.0	128.6	139.8	133.3	139.9
MAY'18	142.3	162.3	128.4	140.7	134.0	140.8
JUNE'18	143.7	161.6	130.0	141.3	134.5	141.7
JULY'18	144.6	161.7	133.1	141.9	134.9	142.3
AUG'18	144.1	160.4	135.1	142.3	135.4	142.4
SEPTEMBER'18	141.7	161.4	137.1	142.3	136.6	141.8
OCTOBER'18	141.6	162.7	140.4	141.9	138.3	142.8
NOVEMBER'18	142.7	165.2	143.7	142.4	138.5	143.8
DECEMBER'18	143.0	164.4	137.9	142.7	138.1	143.5
JANUARY'19	143.2	164.5	132	142.5	138.2	143.4
FEBURARY'19	143	165.2	130.4	142.7	138.6	143.3
MARCH'19	143.7	165.8	133	143.2	139.1	143.9
AVERAGE	143.3	165.2	131.8	142.8	138.6	143.5

Source : Ministry of Statistics & Program Implementation, Government of India

ANNUAL AVERAGE OF CONSUMER PRICE INDEX NUMBERS FOR URBAN & RURAL COMBINED- TAMILNADU (Conti...)

Base Year : 2012=100

YEAR	FOOD AND BEVARAGES	PAN, TOBACCO AND INTOXICANTS	FUEL& LIGHT	CLOTHING & FOOTWEAR	OTHERS	COMPOSITE INDEX
1	2	3	4	5	6	7
2013	114.85	109.81	105.91	110.09	105.9	110.36
2014	121.68	117.09	108.36	118.27	111.85	117.41
2015	130.38	133.93	113.44	124.53	115.56	124.28
2016	136.76	143.29	111.56	130.19	119.73	129.86
2017	142.1	151.71	121.27	135.39	124.38	135.76
2018	142.67	161.53	133.93	140.94	134.52	141.36

Source : Ministry of Statistics & Program Implementation, Government of India

32. QUALITY CONTROL

32.1 LIST OF INDUSTRIAL ESTABLISHMENT UNITS HAVING QUALITY CONTROL FACILITIES AND THE PRODUCTS SUBJECTED TO QUALITY CONTROL.

Year:2018-19

Sl.No.	List of Industries	Establishment Units having, Quality Control Facilities	Products subjected to Quality Control
1	2	3	4
NIL			

33. REGISTRATION

33.1 NO.OF REGISTRATION OFFICES IN THE DISTRICT

Year:2018-19

Sl.No.	Registration District	No. of Registration Office
1	2	3
1	Nagercoil Registration District	12
2	Marthandam Registration District	9
	Total	21

Source: District Registration Officer, Nagercoil & Marthandam.

33.2 REGISTRATION AND AGGREGATE VALUE OF PROPERTIES TRANSFERRED DURING THE YEAR

Year:2018-19

Sl.No.	No. of Registration (Moveable and Immovable) Name of the Municipality	Aggregate Value of Properties Transferred (Moveable and Immovable) In Crores
1	2	3
1	<u>Nagercoil Registration District</u> 1. Nagercoil - - 2397 (immovable) 2. Padmanabhapuram- 153 (immovable) 3. Colachel - 247 (immovable)	375.6757 15.65542 24.78581

2	Marthandam Registration District Kuzhithurai -208	18.34
	Total	434.45693

Source: District Registration Office, Nagercoil & Marthandam.

34. REPAIR AND SERVICE

34.1 AUTHORISED AUTOMOBILES REPAIR AND SERVICE STATIONS

Year:2018-19

Name of the District	Authorised Automobiles Repair and Service (in No's.)
1	2
Kanniyakumari District	43

Source: Inspector of Labourer, Nagercoil.

34.2 AUTHORISED ELECTRICAL AND ELECTRONIC GOODS REPAIR AND SERVICE UNITS

Year:2018-19

Name of the Block / Municipalities	Electrical and Electronic goods Repair and Service Units (in No's)
1	2
Kanyakumari District	119

Source: District Labour Inspector Office, Nagercoil

RESTAURANTS AND HOTELS



35. RESTAURANTS AND HOTELS

35.1 RESTAURANTS, CAFES & OTHER EATING AND DRINKING PLACES

Year :2018-19

Sl.No.	Items	Place
1	2	3
1	Restaurants	256
2	Other shops	505
3	Other Eating and Drinking Centers	689

Source :Deputy Inspector of Labourers, Nagercoil

35.2 DETAILS OF HOTELS

Year 2018 - 19

Sl.No	No. of the Hotels with lodging facilities	No. of the Hotels without lodging facilities
1	2	3
1	Hotal Tamil Nadu (TTDC Ltd) Kanniyakumari	Hotel Ganga, Nagercoil
2	Hotel Singar International, Kanniyakumari	Meenakshibhavan, Nagercoil
3	Hotel Madhini, Kanniyakumari	Ariya Bhavan, Nagercoil
4	Hotel Manickam, Kanniyakumari	Bagavathi canteen, Nagercoil
5	Lekshmi Lodge, Kanniyakumari	Hotel Saravana, Kanniyakumari
6	Hotel Sangam, Kanniyakumari	Hotel Azad, Nagercoil
7	New Hotel Cape Residency, Kanniyakumari	Hotel Prabu, Nagercoil
8	Hotel Siva Residency, Kanniyakumari	Hotel Chithra, Nagercoil
9	Hotel Dhuruva, Kanniyakumari	Parvathi fas food, Nagercoil
10	Hotel Bharani, Kanniyakumari	Peoples Hotel, Nagercoil
11	Thiruvani Tourist Home, Kanniyakumari	Hotel Gowri Sankar, Nagercoil
12	Hotel Ramsath, Nagercoil	Parvathi International, Nagercoil
13	Hotel Sagar, Kanniyakumari	Murugan café, Nagercoil
14	Sree Meenakshi Bhavan, Nagercoil	Hotel Ariya, Nagercoil
15	Hotel Parvathi International, Nagercoil	Hotel Archana, Kanniyakumari
16	Hotel Krishna inn, Nagercoil	Hotel Sankar, Kanniyakumari
17	Hotel Niranj, Nagercoil	Hotel Kendra, Kanniyakumari
18	Hotel Saranya, Kanniyakumari	Hotel Niranj, Nagercoil
19	Hotel Blue Residency, Nagercoil	Hotel Krishna inn, Nagercoil
20	Azad Lodge, Nagercoil	Hotel Bhuvana, Nagercoil
21	S.M. Lodge, Nagercoil	Hotal Taj Home, Thuckalai
22	Golden Lodge, Nagercoil	Lins Restarant
23	Pioneer Kumarasamy Lodge, Nagercoil	Hotel Umasankar, Thuckalay
24	Kerala Guest House, Kanniyakumari	Hotel Nandhana, Kanniyakumari
25	Hotel Divines International, Marthandam	Hotel Taj Home, Thuckalay
26	Hotel Lin Lodge, Thuckalay	Mano Restarant
27	Hotel Bhuvana, Nagercoil	Hotel Gowari Sankar, Sungankadai
28	Hotel Singar, Nagercoil	Hotel Viswa, Kanniyakumari
29	Palace Lodge, Thuckalay	
30	Hotel Sagana castle, Nagercoil	
31	Hotel Star, Marthandam	
32	Anand Lodge, Marthandam	
33	Hotel Ganga, Nagercoil	
34	Hotel Samuthira, Kanniyakumari	
35	Hotel Sparsa International, Kanniyakumari	
36	Hotel Melody Part, Kanniyakumari	
37	Hotel Part, Colachel	
38	Hotel Sun World, Kanniyakumari	

Source: Tourist Officer, Kanniyakumari

35.2 DETAILS OF HOTELS, Cont....

39	Hotel Seashore, Kanniyakumari	
40	Hotel Alanar, Kanniyakumari	
41	Hotel Nageswari Tourist Home, Kanniyakumari	
42	Hotel Vijayetha, Nagercoil	
43	Hotel Melathil Star, Panachamoodu	
44	Hotel Parvathi Residency, Nagercoil	
45	Hotel Harris Residency, Nagercoil	
46	Hotel Canon International, Nagercoil	
47	Hotel Thangam International, Kaliyakkavilai	
48	Hotel Trisea, Kanniyakumari	
49	Hotel Sea view, Kanniyakumari	
50	Hotel Udupi International, Nagercoil	
51	Hotel Sea sun, Kanniyakumari	
52	Hotel Amutham, Kanniyakumari	
53	Hotel Sun Park, Kanniyakumari	
54	Hotel Shripadham, Kanniyakumari	
55	Hotel Thabasiya, Kuzhithurai	
56	Hotel Pioneer Grand Palace, Nagercoil	
57	Hotel Annai Resort, Kanniyakumari	
58	Hotel Star World, Kanniyakumari	

Source : Tourist Office, Kanniyakumari

36. RECREATION AND CULTURAL SERVICES

36.1 LIST OF CINEMA THEATRES AND THEIR CAPACITIES

Year : 2018 -19

Sl.No.	Name of the Block/ Municipality	Name of the Cinema Theatres	Capacity
1	2	3	4
1	Nallore Town Panchayat	Anand Theatre	1009
2	Kuzhithurai Municipality	Lekshmi Theatre	604
3	Mancode Village Panchayat	Yamuna Theatre	374
4	Kalkulam Panchayat	Sree Rama Theatre	424
5	Nagercoil Corporation	Thangam Theatre	791
6	Nagercoil Corporation	Rajesh Theatre	715
7	Nagercoil Corporation	Sri Valli Theatre	745
8	Nagercoil Corporation	Pioneer Vasantham Palace Theatre	804
9	Nagercoil Corporation	Sri Karthigai Theatre	794
10	Nagercoil Corporation	Chakravarthy	311
11	Nagercoil Corporation	Sri Mini Chakravarthy	284

Source: Deputy Commissioner, Commercial Tax, Nagercoil

36.2 LIST OF CLUBS AND ASSOCIATIONS

Year:2018-19

Sl.No.	Registration District	No of the Clubs and Association
1	2	3
1	District Registration, Nagercoil	199
2	Marthandam	13
Total		212

Source: District Registration Officer, Nagercoil & Marthandam.

36.3 LIST OF MOTION PICTURE DISTRIBUTORS AND PROJECTION SERVICES

Year:2018-19

Sl.No.	Name of the Block / Municipality	Name of the Picture Distributors / Projection Services
1	2	3
	Nil-	-

37. SOCIAL WELFARE

37.1 PURATCHI THALAIVAR M.G.R. NUTRITIOUS MEALS PROGRAMME CENTRES

Year : 2018-19

No. of centers						
School sector		Local Body Sector		Social welfare ICDS	Sector ICDS	Total
Govt Schools	Aided schools	Panchayat Union	Municipal Bodies			
665	-	-	-	1401		1676

37.2 NO. OF BENEFICIARIES UNDER PURATCHI THALAIVAR M.G.R. NUTRITIOUS MEALS PROGRAMME

Year :2018-19

Sl.No.	Sector	Age Wise Beneficiaries				Total Nutritious Meal Centers
		1-5 years	6-8 years	9&10	Total	
1	Government/ Aided Schools	32874	21063	8076	62013	665
2	ICDS	6-36 months	37-60 months	Total Beneficiaries		Total ICDS
		43602	12266	55868		

Source : District Programme Officer, District Collectorate, PA to Collector (NMP)

37.3NUMBER OF BENEFICIARIES UNDER FREE SUPPLY OF TEXT BOOKS AND UNIFORMS

Year : 2017-18

Sl,No	NAME OF THE DISTRICT/MUNICIPALITY	Age group 6-14 (Standards I to VIII)				Total
		Uniforms		Text Books		
		Boys	Girls	Boys	Girls	
	Kanniyakumari District	35350	36301	39810	47475	158936

Source : CEO Office Nagercoil

37.4 NUMBER OF BENEFICIARIES UNDER SOCIAL SECURITY AND

PENSION SCHEMES

Year :2018-19

Taluk	IGNOAPS	IGNDPS	IGNWPS	DAPS	DWP	DDWP	UWP	CMUPT	OTHERS	Total
Agastheeswaram	5503	449	1390	1991	2760	696	325	360	108	13582
Thovalai	2762	164	728	623	1095	335	66	914	0	6687
Kalkulam	4606	235	2725	2146	1886	542	497	550	0	13187
Vilavancode	6393	494	1579	1162	2053	619	407	276	2	12985
Thiruvattar	2506	117	1401	954	988	326	253	442	0	6987
Killiyoor	5228	164	1036	1465	2160	448	358	906	21	11386
Total	26998	1623	8859	8341	10942	2966	1906	3048	131	64814

Source :

37.5 FREE HOUSES AND HOUSE SITES DISTRIBUTED TO COMMUNITIES

Year:2018-19

Name of the district	House distributed					
	S.C.	S.T.	B.C.	D.C.& MBC	Others	Total
	24	Nil	110	46	1	181

Source : DRO,Nagercoil

37.6 BENEFICIARIES UNDER WELFARE SCHEME

Year : 2018-19

s.no	Name of the schemes	No. of Beneficiaries year		Amount (in Lakhs)	
		Target	Achievem ent	Target	Achievem ent
1	Moovalur Ramamirtham Ammaiyar Ninaivu Tirumana Uthavi thittam	5399	5399	2154.5	2154.5
2	Dr. Muthulakshmi Reddi Ammaiyar Ninaivu Intercaste Marriage Assistance Scheme	-	-	-	-
3	Anjugam Ammaiyar Ninaivu Intercaste Marriage Assistance Scheme under Scheme	25	25	18.75	18.75
4	Marriage of girls below poverty line under Moovalur Ramamirthem ammaiyar Ninaivu Tirumana thittam under special component plan	-	-	-	-
5	EVR Maniammiyar Ninaivu Marriage Assistance for the marriage of Daughters of poor widows	24	24	9	9.0
6	Annai Tearsa Ninaivu Marriage Assistance for Orphan girls	4	4	1	1.0
7	Dr. Dhavmambal Ammaiyar ninaivu Encouraging window Remarriage	1	1	0.25	0.25
8	Chief ministeer's Girls Child Protection Scheme	-	-	-	-

Source: District Social welfare Office, Nagercoil.

38. CONSERVANCY SERVICES

38.1 No. of Conservancy Workers engaged in Conservancy, Garbage and Debris disposal and other particulars.

Year:2018-19

No. of Workers engaged in conservancy Work	No. of Garbage and Sewage disposal Dump site	No. of persons engaged other connected works related with conservancy
1703	11	415

Source:

38.2 NO. OF VEHICLES ENGAGED IN CONSERVANCY SERVICES

Year: 2018-19

Sl.No.	Name of the District	No. of Vehicles engaged in Sanitary Services.	
		3	4
		Lorry, Auto etc	Pushcart etc
1	Kanniyakumari	170	1416

39. SCIENCE AND RESEARCH SERVICE

39.1 INSTITUTIONS AND LABORATORIES ENGAGED IN RESEARCH WORK

Year : 2018-19

Name and address of Institutions and Laboratories	Type of Research Field
Nil	-

40. STORAGE FACILITIES

40.1 LIST OF AGRICULTURAL AND NON-AGRICULTURAL STORAGE GODOWNS

Year: 2018-19

Sl. No	Name and address of Agricultural Godowns	Name & address of Non-Agricultural Godowns Capacity in Mt.
1	Rural Godown R.M. Vadasery	1000
2	Paddy Godown R.M. Vadasery	1000
3	Paddy Godown, Therror	1000
4	Rural Godown R.M. Monday market	1000
5	Paddy Godown R.M. Monday market	1000
6	Godown R.M. Monday market	500
7	Godown R.M. Kulasekaram	2000

Source :

40.2 LIST OF COLD STORAGE AND GODOWNS

Year : 2018-19

SL. NO.	Name and address of the cold storage
1	25 M.T. cold storage at Regulated market Monday market
2	5 MT. Solar Cold storage at Uzhavar Santhai, Vadaseri

Source: Secretary(G), Kanyakumari Market Committee, Nagercoil.

41. TEXTILES

41.1 No. of Ginning, Spinning and Weaving mills

YEAR : 2018-19

Sl.No.	Name of the Block/Municipalities	No. of Ginning mills	No. of Spinning mills	No. of Weaving mills
1	2	3	4	5
1	Nagercoil Municipality	-	1	-
2	Thovalai Block	-	1	-

41.2 QUANTUM OF PRODUCTION DURING THE YEAR.

Year : 2017-18

Ginning Mills production	Spinning mills production Quantity in Kg	Weaving mills Production
1	2	3
Nil	Nagammal mills Cotton Yarn - 2455411.7 Kgs	Nil
Nil	Kanniyakumari Dist co-op. Spinning Mills Ltd, Aralvaimozhi - 16.822 lakhs kg	Nil

Soruce: Concerned mills

42. TRADE AND COMMERCE

42.1 NO. OF MAJOR AND MINOR TRADE AND COMMERCIAL ESTATE

YEAR : 2018-19

No. of major Trade	No. of minor Trade	No. of Commercial estate
1	2	3
366	1222	1

Source: Deputy Commissioner, Commercial taxes, Nagercoil.

TRANSPORT



43.TRANSPORT

43.1 LENGTH OF ROADS (IN KILOMETRES)

YEAR : 2017-18

Categories	Cement/ Concrete	Bitu minous	Water bound Macadam	Total	Un surfaced Road	Grand Total
1	2	3	4	5	6	7
National Highways NH47B+ 47	-	78.6	-	78.60	-	78.60
State Highways	-	228.167	-	228.167	-	228.167
Panchayat & Panchayat Union Road	209.80	1234.95	95.77		149.28	1689.78
Major District Road	-	266.300	-	266.300	-	266.300
District road others	1.800	719.777	-	721.577	-	721.577
Forest Road	36.88	-	-	-	-	36.88
Total	211.6	2564.674	95.77	2835.164	149.25	3021.294

Source:All Panchayat Unions& Municipalities, AD Town Panchayats, Ngl.,
DFO, Ngl. EE , State Highways Ngl., EE , National Highways Ngl.

43.2 ROAD ACCIDENTS

Year : 2018-19

Sl.No.	Name of the District	Total Number of Accidents	No. of persons injured	Number of persons killed
1	2	3	4	5
1	Kanyakumari district	1446	1416	236

Source: Supt. of Police Kanniyakumari.Dist. Nagercoil

43.3 REGISTERED MOTOR VEHICLES DURING THE YEAR 2018-19

Year : 2018-19

Commercial							
Stage carriage		Auto-rickshaw	Ordinary Taxi	Motor Cab	Maxi Cab	Omni Buses	Private Station Vehicle & others
Public	Private						
1	2	3	4	5	6	7	8
41	11	1187	-	181	68	1	7

Table 43.3 Contd.
Commercial

School Bus	Ambulance	Fire Fighter	Light Commercial Vehicle	Lorry		Articulated Vehicle		Tractor Trailer	Total
				State Permit	National	State Permit & National			
9	10	11	12	13	14	15	16	17	18
162	4	-	1012	615	190	89		-	3568

Table 43.3 Contd.

Non-Commercial Vehicles						
Motor Cycle & Scooter		Moped	Tri-Cycle Auto	Motor Car	Jeep	Station Wagon
19	20					
44413		805	-	5269	-	-

Table 43.3 Contd.

Non-Commercial Vehicles						
Tractor	Three wheeler	Four wheeler	Road Rollers	Others	Total	Grand Total
26	27	28	29	30	31	32
87	1	-	-	315	50890	54458

Source: RTO Nagercoil & Marthandam.

43.4 TRANSPORT CORPORATIONS

Year: 2018-19

Sl. No	Name of the Corporations	Year of Formation	Headquarter	District covered	No. of buses as on 31 st March
1	TNSTC (TN) LTD Nagercoil Region	Nov - 2010	Tirunelveli	Kanniyakumari Tirunelveli Toothukudy	816

43.5 SELECT INDICATORS ON OVERALL PERFORMANCE OF STATE TRANSPORT CORPORATIONS

Year : 2018-19

Source: Transport Department	ITEM	DETAILS FURNISHED FOR THE YEAR 2016-17
	Fleet Strength	816
	Kilometres operated per day (in lakhs)	3.11
	Number of passengers carried per day (in lakhs)	6.78
	Fleet Utilisation (percentage)	95.55
	Kilometre efficiency (percentage)	102.27
	Kilometre run per litre of diesel	
	a) City / Town	4.98
	b) Mofussil	5.07
	c) Overall	5.03
	Number of routes (as on day)	510
	Number of new routes introduced during the year	0
	New villages benefited during the year	0
	Benefited village population (in lakhs)	0
	Staff Strength	5165
	Number of new buses purchased (Chassis)	58

Source: TNSTC, Madurai Division III, Nagercoil

43.6 RAILWAY LINES AND STATIONS

Year: 2018-19

Item	Broad Gauge	Meter Gauge	Broad Gauge & Meter Gauge	Total
1	2	3	4	5
Route Length (in Km.)	78	-	-	78
Tract Length (in Km.)	78	-	-	78
Number of Railway Stations	11	-	-	11

Source: Station Master, Railway Station, Nagercoil.

43.7 PORT DEVELOPMENT

Year : 2018-19

Name of the Port	Vessels entered	Cargo handled
1	2	3
Major Ports:		
1. Chennai	-	-
2. Tuticorin	-	-
Intermediate Ports		
1. Cuddalore	-	-
2. Nagapattinam	-	-
Minor Ports		
1. Rameswaram	-	-
2. Pamban	-	-
3. Colachal	-	-
4. Kanniyakumari	Nil	Nil
5. Valinokkam	Nil	Nil

43.7 PORT DEVELOPMENT(Contd...)

Cargo Handled (Tonne)			Revenue (Rs. In lakhs)		
Loaded	Unloaded	Total	PAX	Cargo	Total
7	8	9	10	11	12
Nil					

43.8 AIR PORTS

Year: 2018-19








Sl.No.	Airport	Passengers (in '000')			
		Embarked	Disembarke d	Transit	Total
1	2	3	4	5	6
1	International Airport, Chennai	-	-	-	-
	a) International	-	-	-	-
	b) Domestic	-	-	-	-
2	Domestic Airport	-	-	-	-
	a) Chennai	-	-	-	-
	b) Coimbatore	-	-	-	-
	c) Madurai	-	-	-	-
	d) Tiruchirappalli	-	-	-	-

43.9 PRIVATE TRANSPORT OPERATION

Year: 2018-19

Sl.No.	Name of the Transport Operations
1	2
1	State Transport Corporation, Madurai Division III Ltd.,

TOURISM



44. TOURISM

44.1 PLACES OF TOURIST ATTRACTION

Year: 2018-19

Sl.No	Tourist Place	Distance from Kanniyakumari (in kms)
1	2	3
In Kanyakumari		
1	Arul Migu Bhagavathiamman Temple kanyakumari	0
2	Vivekananda Rock Memorial	0
3	Thiruvalluvar Statue	0
4	Gandhi Memorial	0
5	Guganata swamy Temple	0
6	View Tower	0
7	Kamaraj Memorial	0
8	Government Mesem	0
9	Kumari Hall Of History	0
10	Sun Rise at Bay of Bengal	0
11	Sun Set at Arabian Sea	0
12	Land's End of India and Confluence of three seas	0
13	St.Mary;s Church	0
Around Kanyakumari		
14	Vattakottai	6
15	St.Xavier churchat Kottar	8
16	Chothavilai Beach	12
17	Suchindram Kovil	13
18	Swamithoppu	13
19	Sanguthurai Beach	15
20	Thekuruchi Beach	15
21	Nagaraja Kovil	19
22	Mutton Beach	32
23	Udayagiri Fort	34
24	Peer Mohamed Dargah at Thuckalay	35
25	Padmanabapuram Palace	37
26	Kalikesam	38
27	Mandaikadu Bagavathi Amman Temple	42
28	Chitalar Jain Temple	45
29	Thengapattanam Beach	54
30	Mathoor Hanging Bridge	60
31	Petchiparai Dam	70
32	Thirparappu Falls	63
33	St.Xavier Church at kottar	19
34	Thiruvattar Temple	60
35	Perunchani Dam	70
36	Aruvikkarai Falls	47
37	Ulankkai Aruvi	35

44.2 LIST OF PLACES OF WORSHIP

Year: 2018-19

Sl.No.	Places of Worship
1	2
1	Arulmigu Bhagavathiamman Temple, Kanyakumari
2	Alankaramatha Holy Church, Kanyakumari
3	Guganatha Swamy Temple, Kanyakumari
4	Arulmigu Thanumalyar Temple, Suchindram
5	Arulmigu Nagaraja Temple, Nagercoil
6	Murugan Kuntram, Kanniyakumari
7	St.Mary's Church, Kanyakumari
8	St.Xaviour Church, Kottar.
9	Peer Mohamed Oliyullah Dharga, Thuckalay
10	Velimalai Murugan Temple, Kumarakoil
11	Arulmigu Bhagavathiamman Temple, Mandaicaudu
12	Arulmigu Jain Kovil, Cave Temple, Chitharal
13	Arulmigu Athikesava Temple Thiruvattur
14	Arulmigu Balamurugan Temple, Vellimalai
15	Arulmigu Boothalingasmy Temple, Boothapandy
16	Idaividda Sahayamatha Kovil, Sahayapuram
17	Iyya Vaikundasami Kovil, Swamithoppu.
18	Murugan Kovil, Marungoor.
19	Arul migu Madhadevar Temple, Thirparappu.
20	Arul migu Mahadevar Kovil, Ponmanai.
21	Arul migu Mahadevar Kovil, Pannipagam
22	Arulmigu Mahadevar Kovil, Thickurichi.

Table 44.2 (contd...)

Sl.No.	Places of Worship
1	2
23	Arulmigu Mahadevar Kovil, Thiruvaidaicodu.
24	Arulmigu Mahadevar Kovil, Melamcodu.
25	Arulmigu Mahadevar Kovil, Kalkulam
26	Arulmigu Mahadevar Kovil, Thiruvithamcodu
27	Thirunanthikara Cave Temple
28	Arulmigu Mahadevar Kovil, Thirupannicodu
29	Arulmigu Mahadevar Kovil, ThiruNattalam.
30	Arulmigu Mahadevar Kovil, Munchirai
31	Arulmigu Mahadevar Kovil, Thirunanthikarai
32	Arulmigu Iyappasami Kovil, Vettuveni.
33	Arulmigu Pathreswari Amman Kovil, Kollemcode
34	Arulmigu Pathreswari Amman Kovil, Koottalumudu.
35	Arulmigu Mathusoothanaperumal Kovil, Parakkai.
36	Muslim Mosque, Thiruvithamcode.
37	Arulmigu Thiruvalliarpathi Kovil, Thirupathisaram.
38	Arulmigu Sivan Kovil, Kalliankadu.
39	Arulmigu Awayar Amman Kovil, Sathavillai, Thazhakudy
40	Arulmigu Esakkiamman Thirukovil, Muppanthal.
41	Arulmigu Murugan Kovil, Thoivalai.

Source : Tourism Officer, Kanyakumari

44.3 LIST OF HOTELS AND RESTAURANTS

Year:2018-19

Sl.No	List of Hotels	List of Restaurants	
1	2	3	
1	Ananda Bhavan	1	Hotel Tamilnadu
2	Meenakshibhavan	2	Hotel Singar International
3	AriyaBhavan	3	Hotel Mathini
4	Bagavathi canteen	4	Hotel Monickam
5	Hotal Saravana	5	Lekshmi Lodge
6	Hotal Azad	6	Hotel Sangam
7	Hotal Prabu	7	New Hotel Cape Residency
8	Hotal chithra	8	Hotel Siva Residency
9	Parvathi fast food	9	Hotel Dhuruva
10	Peoples Hotel	10	Sankar Guest House
11	Gowri Sankar	11	Thiruveni Tourist Home
12	Parvathi International	12	Hotel Ramsath
13	Murugan café	13	Hotel Sagar
14	Hotal Ariya	14	Sree Meenakshi Bhavan
15	Hotel Archana, Kanyakumari	15	Hotel Parvathi International
16	Hotel Samuthira, Kanyakumaari	16	Hotel Rajam
17	Hotel Singar International, Kanyakumari	17	Hotel Niranj

44.3 LIST OF HOTELS AND RESTAURANTS (contd..).

Sl.No	List of Hotels	List of Restaurants	
1	2	3	
18	Hotel Monickam, Kanyakumari	18	Hotel Saranya
19	Hotel Cape Residency, Kanyakumari	19	Hotel Blue Residency
20	Hotel Sankar, Kanyakumari	20	Azad Lodge
21	Hotel Kendra, Kanyakumari	21	S.M.Lodge
22	Hotel Sangam, Kanyakumari	22	Golden Lodge
23	Hotel Thiruveni, Kanyakumari	23	Pioneer Kumarasamy Lodge
24	Hotel Niranj, Nagercoil	24	Kerala Quest House
25	Hotel Rajam, Nagercoil	25	Hotel Divines International, Marthandam
26	Hotel Bhuvana, Nagercoil	26	Hotel Lin Lodge, Marthaddam
27	Hotel Taj Home, Thuckalai.	27	Hotel Bhuvana, Nagercoil
28	Hotel Divines International, Marthandam	28	Hotel Singar, Nagercoil
29	Hotel Star, Marthandam.	29	Palace Lodge, Thuckalai.
		30	Hotel Taj Home, Thuckalai.
		31	Hotel Star, Marthandam.
		32	Anand Lodge, Marthandam.
		33	Hotel Ganga, Nagercoil.

Source : Tourism Officer, Kanyakumari

44.4 LIST OF TRAVEL AGENTS

Year: 2018-19

Sl.No.	List of Travel Agents
1	2
1	Assisi Travels, Nagercoil
2	Shyras Travels, Nagercoil
3	Niranyan Travels, Nagercoil
4	Anbukkarasi Travels, Nagercoil
5	Ayyappa Travels, Nagercoil
6	Majestic Travels, Nagercoil
7	Mangalam Travels, Nagercoil
8	Safeway Travels, Nagercoil
9	Krishna Travels, Nagercoil
10	Abirami Travels, Nagercoil
11	Atchaya Travels, Nagercoil
12	Chankya Travels, Nagercoil
13	S.R Travels, Nagercoil
14	V.K.S Travels, Thuckalay
15	Tiriveni Travels, Kanniyakumari
16	Mariya Travels, Kanniyakumari
17	Sun rise Travels, Kanniyakumari
18	Sri.Maruthi Tours & Travels, Kanniyakumari
19	Nataraj Tours & Travels, Kanniyakumari
20	Kanya Tours & Travels, Kanniyakumari
21	Sri.Balaji Travels, Kanniyakumari
22	Sastha Travels, Kanniyakumari
23	Janani Travels, Kanniyakumari
24	Hepsy Travels, Kanniyakumari
25	Nethaji Travels, Kanniyakumari
26	Kanya Travels, Kanniyakumari

Source: Dist. Collectorate, Nagercoil.

44.5 TRAIN AND AIR SERVICE TIMINGS

Year : 2018-19

Sl.No	Train name (no.) passing via Nagercoil Junction	Arrives	Depart s	Stop time	M	T	W	T	F	S
1	Punalur Passenger (56700)	4:20	4:30	10 min	Y	Y	Y	Y	Y	Y
2	Chennai Express (06748)	Starts	17:00		N	N	N	N	N	N
3	Nagercoil Express (16537)	14:00	Ends		N	N	N	Y	N	N
4	Bangalore Express (17236)	Starts	19:05		Y	Y	Y	Y	Y	Y
5	Chennai Express (06310)	Starts	19:40		N	N	N	N	N	N
6	Ms Guruvayur Express (16127)	21:25	21:35	10mi	Y	Y	Y	Y	Y	Y
7	Tirukkural Express (12641)	19:35	19:40	5 min	N	N	Y	N	Y	N
8	Madurai Passenger (56701)	22:30	22:40	10 mi	Y	Y	Y	Y	Y	Y
9	Kanyakumari express (16526)	14:25	14:30	5 min	Y	Y	Y	Y	Y	Y
10	Nagercoil Express (16335)	6:45	Ends		N	N	N	N	Y	N
11	Gurudev Express (12659)	Starts	14:40		N	N	N	N	N	N
12	NcjChennai Express (12690)	Starts	19:40		N	N	N	N	N	N
13	Kcg Ncj Special (06307)	21:15	Ends		N	N	Y	N	N	N
14	Puducherry Express (06862)	13:55	14:00	5 min	N	Y	N	N	N	N
15	Pdy Cape Express (06861)	8:10	8:15	5 min	Y	N	N	N	N	N
16	Mangalore Express (06304)	Starts	20:35		N	N	Y	N	N	N
17	Cape Rmm Express (12790)	22:15	22:20	5 min	N	Y	N	N	Y	N
18	Tvc Hyb Express (06305)	4:45	0:00	1155 min	N	N	N	N	N	Y
19	Chennai Express (06348)	0:00	16:30	990 min	N	N	Y	N	N	N
20	Chennai Express (12668)	Starts	17:05		N	N	N	N	Y	N
21	Cape Mumbai Express (16382)	7:10	7:15	5 min	Y	Y	Y	Y	Y	Y
22	Nagercoil Express (06309)	6:55	Ends		Y	N	N	N	N	N
23	Anantapuri Express (16723)	9.30	9.4010:15	10 min	Y	Y	Y	Y	Y	Y
24	Puducherry Express (16862)	13:50	13:55	5min	N	N	N	N	Y	N
25	Hyb Mas Superfast Special (06306)	0:00	21:05	1265 min	Y	N	N	N	N	N
26	Nagercoil Express (12689)	11:05	Ends		N	N	N	N	Y	N
27	Tvc Vlnk Express (06302)	0:00	14:00	840m	N	N	Y	N	N	N
28	Ernad Express (16606)	Starts	2:00		Y	Y	Y	Y	Y	Y
29	Kanyakumari xpress (12633)	5.30	5.35	5 min	Y	Y	Y	Y	Y	Y
30	Parasuram Express (16649)	20:50	Ends		Y	Y	Y	Y	Y	Y
31	Anantapuri Express (16724)	17:45	17:55	10	Y	Y	Y	Y	Y	Y

44.5 TRAIN AND AIR SERVICE TIMINGS (Contd...)

Sl. No	Train name (no.) passing via Nagercoil Junction	Arrives	Departs	Stop time	M	T	W	T	F	S	S
36	Ncj Pnbe Express (06354)	Starts	6:30		N	N	N	N	N	N	Y
37	Guv Chennai Express (16128)	5:15	5:25	10 min	Y	Y	Y	Y	Y	Y	Y
38	Chennai Express (06006)	Starts	13:30		N	N	N	N	Y	N	N
39	Cape Howrah Express (12666)	8:10	8:15	5 min	N	N	N	N	N	Y	N
40	Ms Ncj Premium (00611)	3:45	Ends		N	Y	N	N	N	N	N
41	Yesvantpur Express (06597)	Starts	13:30		N	N	Y	N	N	N	N
42	Ncj Ms Express (06352)	Starts	17:05		Y	N	N	N	N	N	N
43	Ypr Ncj Premium (02689)	9:20	Ends		N	Y	N	N	N	N	N
44	Ncj Ms Premium (00632)	Starts	17:05		N	N	N	Y	N	N	N
45	Nagarcoil Express (16339)	3:20	Ends		N	N	Y	Y	Y	N	Y
46	Kanyakumari Express (12634)	17:35	17:40	5 min	Y	Y	Y	Y	Y	Y	Y
47	Nagarcoil Express (16351)	4:15	Ends		N	Y	N	N	N	Y	N
48	Nagercoil Express (12667)	8:05	Ends		N	N	N	Y	N	N	N
49	Kanyakumari Express (12665)	10:55	11:00	5 min	Y	N	N	N	N	N	N
50	Kcg Ncj Express (16353)	21:10	Ends		N	N	Y	N	N	N	N
51	Ernad Express (16605)	23:15	Ends		Y	Y	Y	Y	Y	Y	Y
52	Nagercoil Express (06598)	14:30	Ends		N	N	N	N	N	Y	N
53	Pdy Cape Express (16861)	2:30	2:33	3 min	N	N	N	Y	N	N	N
54	Coimbatore Express (16609)	Starts	20:25		Y	Y	Y	Y	Y	Y	Y
55	Nagercoil Express (17235)	7:50	Ends		Y	Y	Y	Y	Y	Y	Y
56	Bangalore Express (16525)	10:45	10:50	5 min	Y	Y	Y	Y	Y	Y	Y
57	Ms Ncj Express (06351)	3:45	Ends		N	N	N	N	Y	N	N
58	Ncj Mumbai Express (16352)	Starts	5:00		N	N	N	Y	N	N	Y
59	Gandhidham Express (16336)	Starts	14:00		N	Y	N	N	N	N	N
60	Parasuram Express (16650)	Starts	4:05		Y	Y	Y	Y	Y	Y	Y
61	Yesvantpur Express (06599)	Starts	16:40		N	N	N	N	N	N	Y
62	Mumbai Express (16340)	Starts	6:30		Y	Y	Y	N	Y	N	N
63	Vivek Express (15906)	9:20	9:25	5 min	N	N	N	N	N	Y	N
64	Himsagar Express (16317)	14:30	14:35	5 min	N	N	N	N	Y	N	N
65	Dbrg Vivek Express (15905)	23:15	23:20	5 min	N	N	N	Y	N	N	N
66	Nagercoil Express (16610)	7:05	Ends		Y	Y	Y	Y	Y	Y	Y
67	Pnbe Ncj Special (06353)	17:30	Ends		N	N	N	N	Y	N	N
68	Kanyakumari Express (16381)	11:50	11:55	5 min	Y	Y	Y	Y	Y	Y	Y
69	Thirukkural Express (12642)	8:10	8:13	3 min	Y	N	N	N	N	Y	N
70	Cape Rmm Express (22622)	22:15	22:20	5 min	N	Y	N	N	Y	N	Y
71	Himsagar Express (16318)	20:40	20:50	10 min	Y	N	N	N	N	N	N
72	Kacheguda Express (16354)	Starts	8:10		N	Y	N	N	N	N	N
73	Rmm Cape Express (22621)	3:32	3:35	3 min	Y	N	N	Y	N	Y	N
74	Gurudev Express (12660)	22:00	Ends		N	N	Y	N	N	N	N

45.1 BIRTHS AND DEATHS REGISTERED

Year:2018-19

Sl.No.	Name of the Block / Municipality	Live Births Registered	Deaths Registered
1	2	3	4
1	Agasteeswaram Block	988	1130
2	Rajakkamangalam Block	686	923
3	Thovalai Block	820	857
4	Kurunthancode Block	1205	1594
5	Killiyoor Block	231	1158
6	Munchirai Block	569	1274
7	Melpuram Block	472	1217
8	Thiruvattar Block	1562	1354
9	Thuckalay Block	390	1228
10	Padmanabhapuram Municipality	1541	179
11	Nagercoil municipality	10968	4446
12	Kuzlithurai municipality	3537	248
13	Colachel municipality	648	132
	Total	23617	15740

Source : DD Health, Nagercoil

45.2.BIRTH , DEATH AND INFANT MORTALITY RATES

Year-2018-19

Birth rate	Death rate	Infant mortality rate	Maternal mortality
1	2	3	4
11.05	6.2	6.95	17

Source: D.D Health, Nagercoil

45.3 DEATH BY CAUSES

Year:2018-19

Sl.No	Name of the Causes for Death	No. of the Death
1	2	3
1	RTA	119
2	SNAKE BITE	4
3	POISONING	254
4	BURNS	42
5	HANGING	6
6	CANCER	76
7	AIDS & HIV	2
8	PRETERM	32
9	TB	58
10	RENAL FAILURE	25
11	COPD	75
12	SEPTICEMIA	173
13	CVA	146
14	CAD / CHD	39
15	HT	75
16	CERVICAL SPINE FRACTURE	12
17	EMCEPALOPATHY	19
18	OTHERS	752
	TOTAL	1909

Soruce : D.D. Health

46.VOLUNTARY SERVICES
46.1 LIST OF VOLUNTARY SERVICES AVAILABLE IN THE
DISTRICT FOR THE DEVELOPMENT OF RURAL AND URBAN
POPULATION

Year:2018-19

Sl. No	List of Voluntary Service
1	2
1	Family planning, Assn. of India,Nagercoil
2	YMCA, Vivekanandapuram.
3	Centre For Social Reconstruction, Nagercoil
4	CARD, Marthandam
5	PWDS, Marthandam
6	Centre for Rural dev& Education, Mulagumoodu
7	Guide of service, Nagercoil
8	Centre For appropriate tec, Nagercoil
9	Santhithan, Nagercoil
10	Jothi Jeeva Poorna Trust, Padanthalumoodu
11	CADRE, Kuzhithurai
12	YMCA, Marthandam
13	MALAR, Parvathipuram
14	PASA, Kattathurai
15	Human Education & Awareness Dev., Manavalakurichi
16	RUCODE India, Kottaram
17	Resource Centre for Ecosy Agri, Kadayal
18	Rural organisation for awareness& dev., Azhagiapandipuram
19	Assisi farm & training centre, Thadikkarankonam
20	YMCA, Muzhucode
21	Rural Dev. Section Vivekanandakendra, Kanyakumari
22	Social Welfare association, Mondaymarket
23	Assn. For women & child devlopment, Edaicode
24	Kasthuribai Mathar sangam, Ngl
25	Rotary Club, Nagercoil
26	Lions Club, Nagercoil
27	Jaycees, Nagercoil

Source: District Collectorate,Nagercoil

47. WATER WORK AND SUPPLY

47.1 NO. OF SCHEMES OPERATED IN THE DISTRICT

Year: 2018-19

Sl.No	Name of the Scheme	No. of the Programme in the Schemes	No of Habitations to be benefited
1	CWSS to Azhagiyapandipuram, other 8 TPs and 246 habitations in 3 unions in Kanyakumari District	1 No Under execution Target date 12/2019	Town panchayat – 9 Nos and 246 Rural Habitaions
2	Water supply improvement scheme to Nagercoil Municipality in Kanniyakumari District	1 No Under execution Target date 06/2020	Corporation – 1 No.
3	CWSS to Eraniel Town Panchayat & 319 Rural Habitations and improvements to Padmanabhapuram CWSS and Kattathurai CWSS covering Padmanabapuram Municipality, 3 Town Panchayats and 55 Rural Habitaions in Kanniyakumari District by providing an common treatment plant	1 No Under execution Target date 11/2020	Town panchayat – 8 Nos and 374 Rural Habitaions, Municipality – 1 No
4	Providing water supply improvement scheme to Kuzhithurai municipality in Kanniyakumari	1 No Tender stage	Municipality – 1 No.

Source :TWARD Board, Project Division, Nagercoil.

47.1 No. of Scheme Conti.....

Sl.No.	Name of the Schemes	No. of Local bodies covered		
		Mpty	TP	VP
1	CWSS to Valvachagostam RTP, Kottathurai VP, Mulagumoodu RTP and 55 other wayside Habitations in Kanniyakumari District	0	3	4
2	CWSS to Padmanabhapuram Municipality, Thiruvithamcode RTP and 20 other wayside Habitations in Kanniyakumari District	1	6	4
3	CWSS to Verkilambi and 6 other Town Panchayats and 26 wayside Habitations in Kanniyakumari District	0	6	3
4	CWSS to Aloor TP Villukuri TP and 53 Habitations in Kurunthencode and Thuckalay unions of Kanniyakumari District	0	2	4
5	CWSS to 79 coastal habitations with bulk provision to 17 TPs and 19 wayside habitations in Rajakkamangalam and 3 other unions	0	18	14
6	CWSS to Gnanam & 13 other habitation in Thoivalai union of Kanniyakumari District	0	1	3
7	CWSS to Kanniyakumari UTP, Suchindram UTP & Theroor UTP in Kanniyakumari District	0	3	0
8	CWSS to Muzhucode VP, Vellamcode VP and Uthiramcode habitation in Melpuram Union	0	1	2
9	CWSS to 32 habitation in Edaicode – pazhugal TP and 32 wayside habitation in Melpurm union	0	2	3
10	CWSS for Nallur RTP, Killiyoor RTP, Karungal RTP, Kappiyarai RTP, Keelkulam RTP, Palapallam RTP, Reethapuram RTP & 9 village Panchayat in Kanniyakumari District (Kuzhithuraiyar CWSS)	0	8	9
11	CWSS to painkulam VP & Enayamputhenturai VP in Kanniyakumari District	0	0	1
12	CWSS to Kaliyakkavilai TP, Kollencode TP – Ezhudesam TP and 21 wayside habitation in Kanniyakumari District	0	3	3
	Total	1	53	50

Source: TWARD Board, Project Division, Nagercoil.

**47.2 NO. OF WORKERS ENGAGED IN THE WATER WORKS
AND SUPPLY**

Year: 2018-19

Sl.No	Name of the Schemes	No of Workers engaged in works and supply
1	CWSS	431

Source : EE, TWARD

47.3 NO. OF HOUSE CONNECTIONS, FOUNTAINS

Year:2018-19

Sl.No.	Name of the District	No. of House water connections	Discharge of water/ per person/ per day
1	Kanniyakumari	217650	90 Litre per day

Source: All Panchayat Union, Municipality

Sl.No.	Name of the Blocks / Municipalities	No. of House water connections
1	2	3
1	Agasteeswaram Block	7812
2	Rajakkamangalam Block	17812
3	Thovalai Block	6559
4	Kurunthancode Block	8309
5	Killiyoor Block	4594
6	Munchirai Block	11686
7	Melpuram Block	4332
8	Thiruvattar Block	4223
9	Thuckalay Block	5454
10	Padmanabhapuram Municipality	3604
11	Nagercoil Municipality	48637
12	Kuzhithurai Municipality	4171
13	Colachel Municipality	4761
14	All Town Panchyats	85696
	TOTAL	217650

Source:1. All Pt.Unions ,Municipalities & AD Town Panchayats,
Ngl

48.1 Fire and Rescue Service

Year: 2018-19

Sl.No	Name of the Municipality	No.of Fire Stations	No.of Vehicles	No.of Staffs working	No of Calls attended	
					Fire call	Rescue call
1	Nagercoil	1	6	37	239	339
2	Kuzhithurai	1	1	11	102	161
3	Kanniyakumari	1	1	15	93	140
4	Kulasekaram	1	1	11	33	56
5	Colachel	1	1	12	98	154
6	Thuckalay	1	1	15	84	161
7	Kollencode	1	1	6	26	165
Total		4	12	107	675	1176